# GAZETTEER

OF THE

# RAWALPINDI DISTRICT./

# **REVISED EDITION,**

1893-94.



Punjab, Settiment Communication

Compiled and Published by Authority

OF THE

PUNJAB GOVERNMENT.

LAHORE: "CIVIL AND MILITARY GAZETTE" PRESS.

1895.

Digitized by Google

# PREFACE TO THE SECOND EDITION OF THE RAWAL-PINDI GAZETTEER.

The first edition of the Gazetteer of the Ráwalpindi district was published in 1884. This was revised by me at the conclusion of settlement operations, and submitted to Government with my final report of the resettlement of the Ráwalpindi district in April 1887. It was published with that report, and formed the first six chapters of it. But it was not then published in a separate Gazetteer form, and last year I was requested to revise it once more. This I have now done, and I have endeavoured to bring the letterpress as well as the state-This was a task of considerable labor, rendered more ments up to date. difficult by the fact that I have not served in the district myself since I must tender my thanks to the present Deputy Commissioner 1887. of Ráwalpindi, Mr. H. B. Beckett, and to other gentlemen who very kindly assisted me with notes for particular sections.

JULY 1895.

# FRED. A. ROBERTSON.

Digitized by Google

# TABLE OF CONTENTS.

				PAGE.
CHAP. IGENERAL DESCRIPTION	•••	•••	•••	1
AGENERAL DESCRIPTION		•••	•••	ib.
<b>B.</b> —Geology	•••	•••	•••	19
CFAUNA AND FLORA	•••	•••	•••	21
" <i>II.</i> —HISTORY	•••	•••	•••	30
APHYSICAL	•••	•••	•••	ib.
B.—POLITICAL	•••	•••		ib.
C.—Administration	•••	•••		56
" III.—THE PEOPLE	•••	•••	•••	61
A.—STATISTICAL	•••	•••		ib.
B.—Religions	•••			70
CSocial Life	•••	•••		82
DTRIBES AND CASTES	•••	••••		101
EVILLAGE TENURES	•••	•••		119
FLEADING FAMILIES			·	138
" IVPRODUCTION AND DISTRIBUTION		•••	•••	143
A.—AGRICULTURE AND ARBORICULTURE		•••		ib.
BDOMESTIC ANIMALS			•••	174
. COCCUPATIONS, INDUSTRIES AND COMMI	RCE		•••	189
DPRICES, WEIGHTS AND MEASURES			••••	195
E.—COMMUNICATIONS				206
"	•••		•••	216
A.—ADMINISTRATION AND FINANCE	•••	•••	•••	ib.
BLAND AND LAND REVENUE	•••	•••	•••	<b>234</b>
CMILITARY AND FRONTIER	•••	•••	•••	<b>248</b> .
" VITOWNS, MUNICIPALITIES AND CANT	ONM:	ENTS	•••	<b>252</b>
STATISTICAL TABLES (No. I, FRONTISPIECE); Nos. II	то XI	LVI	•••	ii—lix

# CHAPTER I.—GENERAL DESCRIPTION.

. ,

Section AG	enera	1 Desc	criptio	n—							
Position			•••	•••	•••	•••	•••	•••	•••	1	
Boundaries							***		***	ib.	
									Digit	ized by $G$	oogle

# [ Punjab Gazetteer,

ii

PAGE.

# CHAPTER I.—GENERAL DESCRIPTION—continued.

# Section A.-General Description-concluded.

Area statistics			•••	•••	•••	•••	•••	•••	•••	1
Tahsíl division			•••	•••	•••	•••	•••	•••		ib.
District head-q	uarters				•••	•••	•••	•••	•••	2
Physical config	uration		•••		•••			•••	•••	<b>i</b> b.
Mountain syste	m: the	Murr	ee and	Kahut	a hills	•••	•••	•••	•••	ib.
Mountain rang	ges	•		•••	•••		•••	•	•••	5
The Kála Chit	ta Forest	: ger	ieral de	escripti	ion of H	Kála Cł	iitta ra	nge	•••	6
The Kála Pahá	ír	•	•••	•••	•••		•••			7
Forest produce	••	•	•••		•••		•••		•••	ib.
Character of p	roduce	•		•••		•••	•••	•••	•••	8
Communication	18	•	•••			•••	•••	•••		ib.
Gandgarh hills		•	•••	•••		•••	•••		•••	ib.
Khairimár hills	s	•		•••	•••	•••		•••	•••	ib.
Kawagar		•				•••	•••	•••	•••	ib.
The Narrara h	ills		•••	•••				•••		ib.
The Khairi-Mú	rat	•	•••	•••	•••				•••	9
Drainage of the	e country		•••	•••	•••	•••	•••		•••	ib.
Plains		•		•••		•••	•••	•••		10
The Chach pla	in	•	•••	•••	•••	•••	•••		•••	ib.
Survey base lin	1 <b>0</b>	•	•••	•••	•••	••••		•••		ib.
River system-	The Ind	us						•••	•••	11
	The Jhe	elum					•••		-	ib. •
	The Soá			•••						12
	The Ha	ro	•••			•••				13
	Other s	tream								ib.
Alluvion and d	ilarion									14
Minor tracts (1		•	•••	•••	•••	•••	•••	•••	•••	ib.
•	•		-			•••	•••	•••	•••	10. ib.
Hatti jhil Remission and		• nn of		 In on al	 al cult			•••	•••	10. ib.
						Ivaleu	lanus	•••	•••	10. 15
Climate, temper			man	•••	•••		•••	•••	•••	16
Rainfall	••• ••		•••	•••	•••	•••	•••	•••	•••	ib.
Health	••• ••	•	•••	•••	•••	•••	•••	•••	•••	19
Diseases	•••	•	•••	•••	•••	•••	•••	•••	•••	10

# Section B.-Geology-

Geology	•••	•••		•••	•••	•••	•••	•••		ib.
Minerals—man	rbles	•••	•••	•••	•••	•••	•••	•••	•••	20
Gold-washing	•••	•••					•••	•••		21

Digitized by Google

.

đ.

iii

CH	]	Page.								
Section C.—Fau	a <b>a</b> and	l Flora	<b>.</b> —							
Flora	•••	•••	•••	•••	•••	••.				21
Forest trees o	f the d	istrict								21
Grasses	•••				•••				•••	
Wild animals	and sr	ort					•••	•••	•••	26
Fishing	-				•••	•••	•••	•••	•••	27
Reptiles	•••	•••	•••	•••		•••	•••	•••	•••	28
reputes	•••	•••	•••		•••	•••	•••	•••	•••	29
		CH	[APTE	R II	-HIST	ORY.				
Section APhy	sical–	_								
Physical chan	ges in	the con	nfigura	tion of	the dis	strict	•••		•••	30
Famine	•••		•••	•••	•••	•••	• • •	•••	•••	ib.
Section B.—Polit	tical—	-								
Antiquities : T										
Bhallar-Tope	.ax11a	•••	•••	•••	•••	•••	•••	•••	•••	ib.
Hasan Abdál		•••	••• •••	•••	•••	•••	•••	•••	•••	35 
Other antiquit					•••	•••	•••	•••	•••	ib. 38
Báoti Pind	•••	•••	•••				•••	•••	•••	38 ib.
Badarpur		•••		•••	••• `	•••	•••	•••	•••	•0. 39
Jáoli	•••	•••	•1•	•••	•••	•••	•••	•••		40
Karmál	•••	•••	•••	•••	•••	•••	•••	•••	•••	<i>ib</i> .
Mánikiála	•••		•••	•••	•••	•••	•••	•••	•••	41
Márgalla Riwát	•••	•••	•••	•••	•••	•••	•••	***	•••	43
	•••	•••	•••	•••	•••	•••	•••	•••	•••	ib.
Early history The Gakkars	•••	•••	•••	•••	•••	•••	•••	•••	**1	ib.
History subseq	···· mont t	 o Timi	 in'a in	•••	. • e	•••	•••	<i>i</i>	•••	46
Mughal period					•••	•••	•••	•••	***	49
Mughal divisio			-		•••	•••	•••	•••	•••	50
The Sikh rule			•••	•••	•••	•••	•••	•••	•••	51
British rule	•••	•••	•••	•••	•••	•••	•••	•••	•••	52
The Mutiny	•••	•••	•••	•••		•••	•••	•••	•••	. 53
Section C.—Admi	 nietro	tion-	•••	•••	•••	•••	•••		•••	ib.
				,						
Administration	-		glish r	ule	•••	•••	•••	•••	•••	56
The Jandál mu		••	•••				•••	•••	•••	57
Cases of murde							•••	•••	•••	58
State of crime				•			t	•••	•••	ib.
The Hindu tra	ading c	lass: '.	The Kl	natri of	Jandá	l	•••		•••	59

[ Punjab Gazetteer,

!

CHAP	TER II	HI	STORY		ludad			PAGE.
			SIONI	-conc	mueu.			
Section C-Administration								~ ~
The spirit of faction in th		n par	t of the	distri	ct	•••	•••	59
Development of communic		•••	•••	•••	•••	•••	•••	i <b>b</b> .
Deputy Commissioners of	the distr	rict	•••	•••	•••	•••	•••	ib.
CHA	PTER 1	III.—	THE PI	EOPL	E.			
Section AStatistical-								
Distribution of population	•••							61
Statistics of population	•••	•••			•••	•••	•••	ib.
Migration and birth-place			•••	•••		•••	•••	62
Increase and decrease of p	opulation	n	•••	•••	•••	•••	•••	63
Births and deaths	• F = 141101		•••		•••			65
Age, sex and civil conditio		•••	•••		•••		•••	66
Infirmities								69
European and Eurasian po		•••	•••	• • •		•••		ib.
	puruenon	•••	•••	•••	•••	•••	•••	.0.
Section BReligions-								
Statistics and local distribution	ation of	religi	ions	•••	•••	•••	•••	70
Christian Missions	•••	•••	•••	•••	•••	•••	•••	ib.
Sects	•••	•••	•••	•••	•••	•••	•••	72
Kúkás	•••	•••	•••	•••	•••	•••		73
Bhábrás	•••	•••	•••	•••	•••	•••	•••	74
Superstitions	•••	•••	•••	•••	•••	•••		ib.
Háfiz's swindle	•••	•••	•••	•••		•••	•••	75
Invocation of rain	•••	•••	•••	•••	•••	•••	•••	79
Fairs, &c	•••	•••	•••	•••	•••	•••		80
Section C.—Social Life—								
The houses			•				•••	82
Household furniture	•••	•••	•••	•••	•••	•••		- 84
Clothes, jewels, &c., worn l	 m tha na	•••	•••	•••	•••			85
Malas' onnoments	by the p	-	•••	•••	•••	•••	•••	86
Females' ennemente	•••	•••	•••	•••	•••	•••	•••	<i>ib</i> .
Distriction of times	•••	•••	•••	•••	•••	•••	•••	87
	•••	•••	•••	•••	•••	•••	•••	ib.
Daily life	•••	•••	•••	•••	•••	•••	•••	ib.
Division of year	•••	•••	•••	•••	•••	•••	•••	
Food	•••	•••	•••	•••	•••	•••		89 .7
Amusements	•••	•••	•••	•••	•••	•••	•••	<i>ib</i> .
Customs connected with bi		•••	•••	•••	•••	•••	•••	90 .,
Customs connected with be		and m	arriage		•••	•••		ib.
Customs connected with de	eath	•••	•••	•••	•••	•••		94 05
Characters	•••	•••		•••	•••	•••	•••	95 06
Distribution of the populat	ion acco	rding	to langt	lage				96

ŧ.

i▼

•

•

; i • 5 ) )

). 7 ۰. ۱. 9

5. 0

i

,

The warbind Dis	VI ICO-	1		v						
	СН	APTE	R III.—	THE	PEOP	LE-co	ontinued	₫.		PAGE.
Section C.—Socia										
Distribution c	of the	popula	tion acc	ording	g to edi	ucation	•••		•••	97
Presses	•••		•••		•••	•••				99
Native Samáj	es		•••	•••	•••					100
Poverty and v	vealtł	of the	people	• • •				•••		ib.
Section D.—Trib						•				
Statistics and		distrib	ution of	tribe	s and c	astes	•••	· •••		101
The Awá	ns	•••	•••	•••		•••			•••	102
Biloch	•••	•••	•••	•••	•••	•••	•••	•••	•••	103
$\mathbf{B}$ hattís	•••	•••	•••	•••		•••	•••	•••	•••	ib.
Patháns	•••	•••	•••	•••	•••	•••		•••	•••	ib.
Puráchás	•••	•••	•••	•••	•••	•••	•••		•••	104
Jats	•••	•••	•••	•••	•••	•••	•••	•••		ib.
Janjuás	•••	•••	•••	, • C	•••	•••	•••	•••	•••	105
Choháns	•••	•••	•••	•••	•••	•••	•••	•••	•••	<b>i</b> b.
${f R}$ ájpúts	•••	•••	•••	•••	•••	•••	•••	•••	•••	ib.
Johdrás	•••	•••	•••	•••	•••	•••	•••	•••	•••	106
Ghebás ,	•••	•••	•••	•••	•••	•••	•••	•••	•••	107
Alpiáls	•••	•••	•••	•••	•••	•••	•••	•••	•••	108
Dhúnds	•••	•••	•••	•••	•••	•••	•••		•••	109
Jasgáms	•••	•••	•••	•••	•••	•••	•••	•••	•••	ib.
Sattis	•••	•••	•••	•••	•••	•••	•••	•••	•••	110
Kethwáls	•••	•••	•••	•••	•••	•••	•••	•••	•••	ib.
Dhaniáls	•••	•••	•••	•••		•••	•••	•••	•••	111
$\mathbf{B}$ udháls	•••	•••	•••	•••	•••	•••	•••	•••	•••	ib.
Garwáls	•••		•••	•••	•••	•••	•••	•••	•••	ib.
Saiads	•••		•••		•••	•••	•••	•••	•••	ib.
Shekhs	•••		•••	•••		•••	•••	•••	<u>.</u>	112
Khattars	•••	•••	•••	•••	•••	•••	•••	•••	•••	ib.
Gujars		•••	•••	•••	•••	•••	• - •	•••	•••	113
Gakhars	•••		•••	•••	•••	•••	•••	•••		114
Málliars	•••	•••	•••	•••	•••	•••	•••	•••	•••	117
Mughals	•••		•••	•••		•••	•••	•••	•••	118
Arorás	•••			•••		•••	•••	•••	•••	ib.
Tribal organis	ation	and ru	iles rega	arding	intern	arriag	e	•••	•••	ib.
Social intercour	rse		•••	•••	•••	•••	•••	•••	•••	119
ection E.—Villa	ge Te	enures								
Village-tenures	3		•••	•••	•••	•••	•••	•••	•••	ib.
Proprietary rig						•••	•••	•••	•••	120
Mode of payme				lage te	enure	•••	•••	•••	•••	121
Zaildárs and vi	llage	headm	en	•••	•••	•••	•••	•••	•••	124
Village headme		•••	•••	•••	•••	•••	•••	•••	•••	125
V illage chaukid	dárs			•••	•••	•••	•••	•••	•••	126

ļ

# [ Punjab Gasetteer,

vi

.

# CHAPTER III.—THE PEOPLE—concluded.

PAGE.

Section EVillage	${\bf Tenures} - concluded.$
------------------	------------------------------

•

VUIUN 2. VIIIME									
Dharwáis .		•••	•••	•••	•••	•••	•••	•••	126
Khatrís .		•••	•••	•••		•••		•••	<b>i</b> b.
Proprietary tenu	ires			•••		•••		•••	<b>i</b> b.
Superior proprie	tors	• •••		•••	••		•••	•••	127
The chaháram te	enures	•••					•••		128
Tenancy tenures	•••			•••	•••		•••	•••	129
Hereditary tenar	nt <b>s</b>			•••		•••	•••		ib.
Cases regarding	status of	cultivat	ors		•••			•••	130
Rent rates .	•••••	•••	•••	•••	•••		•••	•••	131
Paimáish kháng	i	•••		•••		•••	•••		132
Other dues		•••			•••		•••	•••	133
Agricultural par	tnerships	3		•••			•••	•••	ib.
Agricultural labo	orers	•••	•••			•••	•••	•••	134
Village menials					•••	•••	•••	•••	ib.
Village waste		•••	•••		•••				135
Petty village gra	ints	•••	•••		•••			•••	136
_	lth of zar	níndárs				•••	•••	•••	137
Poverty and wea		ieg —							
-	er Famil								
tion FLeadin Notable men of e CHAPT	each tribe ER IV.—	 -PRODU		Υ.	 D DIS	 TRIBI	 UTION	•••	138
tion FLeadin Notable men of e CHAPT	each tribe ER IV.— ilture an	-PRODU d <b>Arbo</b> r	JCTIO	Υ.	 D DIS 	 TRIBU 	 UTION 	•••• 7.	138 143
tion F.—Leadin Notable men of e CHAPT	each tribe ER IV.— i <b>lture an</b> is of agric	-PRODU d <b>Arbo</b> r	JCT10 ricult1	Υ.		 TRIBU 			
tion F.—Leadin Notable men of e CHAPT tion A.—Agricu General statistic	each tribe ER IV.— ilture an is of agric 	-PRODU d <b>Arbo</b> r	CTIO cicultu	Υ.	•••			•••	143
tion F.—Leadin Notable men of e CHAPT tion A.—Agricu General statistic Soils	each tribe ER IV.— alture an s of agric 	-PRODU d <b>Arbo</b> r culture 	UCT10 ricultı 	are— 	••••	••••	•••	•••	143 ib.
tion F.—Leadin Notable men of e CHAPT tion A.—Agricu General statistic Soils Sàiláb	ER IV.— <b>ilture an</b> s of agric   ads	-PRODU ad Arbor sulture 	UCTIO ricultu  	are—  	••••	••••	••••	•••	143 <i>ib.</i> 144
tion F.—Leadin Notable men of e CHAPT tion A.—Agricu General statistic Soils Sailáb The chel lar	ER IV Ilture an s of agric       	-PRODU ad Arbor culture  	CTIO ricultu   	are—  	···· ····	•••• •••• •••	···· ···· ···	•••• ••• •••	143 <i>ib.</i> 144 <i>ib.</i>
tion F.—Leadin Notable men of e CHAPT tion A.—Agricu General statistic Soils Sailáb The chel lar Lipára	ER IV Ilture an s of agric       	-PRODU ad Arbor culture  	JCT10 ricultu   	are—  	···· ··· ···	•••• ••• •••	••••	···· ··· ···	143 <i>ib.</i> 144 <i>ib.</i> 145
tion F.—Leadin Notable men of e CHAPT tion A.—Agricu General statistic Soils Sailáb The chel lan Lipára Maira .	ER IV Ilture an s of agric       	-PRODU ad Arbor sulture   	JCT10 Ficultu   	are—	  	   	···· ··· ··· ···	  	143 <i>ib.</i> 144 <i>ib.</i> 145 <i>ib.</i>
tion F.—Leadin Notable men of e CHAPT tion A.—Agricu General statistic Soils Säiláb The chel lar Lipára Las Maira	ER IV Ilture an s of agric       	-PRODU ad <b>Arbo</b> r sulture   	JCT10 ricultu    	are —	···· ··· ··· ···	   	···· ··· ···	   	143 ib. 144 ib. 145 ib. ib.
tion F.—Leadin Notable men of e CHAPT tion A.—Agricu General statistic Soils Sailáb The chel lan Lipára Las Maira Rakkar Rainfall and seas	ER IV Ilture an s of agric       	-PRODU ad Arbor sulture    	JCTIO ricultu     	1re	···· ··· ··· ···	···· ··· ··· ···	•••• ••• ••• •••	   	143 ib. 144 ib. 145 ib. ib. ib.
tion F.—Leadin Notable men of e CHAPT tion A.—Agricu General statistic Soils Sailáb The chel lan Lipára Maira Rakkar . Rainfall and seas Canal irrigation	ER IV Ilture an s of agric       	-PRODU ad Arbor sulture     	JCTIO ricultu      	1re	···· ··· ··· ··· ···	···· ··· ··· ···	···· ··· ···	···· ··· ··· ···	143 <i>ib.</i> 144 <i>ib.</i> 145 <i>ib.</i> <i>ib.</i> 146 148
tion F.—Leadin Notable men of e CHAPT tion A.—Agricu General statistic Soils Sailáb The chel lan Lipára Maira Rainfall and seas Canal irrigation Agricultural imp	ER IV           alture an           as of agric </td <td>-PRODU ad Arbor sulture      and appl</td> <td>JCTIO ricultu      </td> <td>1re</td> <td>···· ··· ··· ··· ···</td> <td>···· ··· ··· ··· ···</td> <td>···· ··· ··· ···</td> <td>···· ··· ··· ···</td> <td>143 ib. 144 ib. 145 ib. ib. ib. 146 148 ib.</td>	-PRODU ad Arbor sulture      and appl	JCTIO ricultu      	1re	···· ··· ··· ··· ···	···· ··· ··· ··· ···	···· ··· ··· ···	···· ··· ··· ···	143 ib. 144 ib. 145 ib. ib. ib. 146 148 ib.
tion F.—Leadin Notable men of e CHAPT tion A.—Agricu General statistic Soils Sailáb Sailáb The chel lan Lipára Maira Rainfall and seas Canal irrigation Agricultural imp Name of implem	ER IV           alture an           as of agric </td <td>-PRODU ad Arbor sulture      and appl </td> <td>JCTIO ricultu         </td> <td>1re</td> <td>···· ··· ··· ··· ··· ···</td> <td>···· ··· ··· ··· ···</td> <td>···· ··· ··· ···</td> <td>···· ··· ··· ··· ···</td> <td>143 <i>ib.</i> 144 <i>ib.</i> 145 <i>ib.</i> <i>ib.</i> 146 148</td>	-PRODU ad Arbor sulture      and appl 	JCTIO ricultu         	1re	···· ··· ··· ··· ··· ···	···· ··· ··· ··· ···	···· ··· ··· ···	···· ··· ··· ··· ···	143 <i>ib.</i> 144 <i>ib.</i> 145 <i>ib.</i> <i>ib.</i> 146 148
tion F.—Leadin Notable men of e CHAPT General statistic Soils Sáiláb The chel lan Lipára Maira Rakkar . Rainfall and seas Canal irrigation Agricultural imp	ER IV.— Ilture an s of agric  ads  sons plements  rations—	-PRODU ad Arbor sulture    and appl Breaking	JCTIO ricultu     liances  z up of	1re	     lands	··· ··· ··· ··· ···	···· ···· ···· ····	···· ··· ··· ··· ···	143 ib. 144 ib. 145 ib. ib. 145 ib. 146 148 ib. 150
tion F.—Leadin Notable men of e CHAPT CHAPT General statistic Soils Sailáb The chel lan Lipára Maira Rakkar . Rainfall and seas Canal irrigation Agricultural imp Name of implem	ER IV.— Ilture an s of agric       	-PRODU ad Arbor sulture    and appl  Breaking Ploughin	JCTIO -icultu       	are —         	     lands 	···· ··· ··· ··· ··· ···	···· ··· ··· ··· ···	···· ··· ··· ··· ··· ···	143 ib. 144 ib. 145 ib. ib. ib. 146 148 ib. 150 ib.
tion F.—Leadin Notable men of e CHAPT tion A.—Agricu General statistic Soils Sailáb Sailáb The chel lan Lipára Maira Rainfall and seas Canal irrigation Agricultural imp Name of implem	ER IV.— Ilture an s of agric       	-PRODU ad Arbor culture     and appl  Breaking Ploughin Sceds	JCTIO ricultu       g up of gs 	are —        	     lands 	··· ··· ··· ··· ···	···· ··· ··· ··· ···	···· ··· ··· ··· ··· ···	143 ib. 144 ib. 145 ib. ib. ib. 146 148 ib. 150 ib. 151
tion F.—Leadin Notable men of e CHAPT CHAPT Clion A.—Agricu General statistic Soils Sàiláb The chel lan Lipára Maira Rakkar . Rainfall and seas Canal irrigation Agricultural imp Name of implem	Each tribe         ER IV.— <b>alture an</b> as of agric	-PRODU ad Arbor sulture     and appl  Breaking Ploughin Sceds Reaping	JCTIO ricultu      g up of gs  	are	     lands 	···· ··· ··· ··· ··· ··· ···	···· ···· ···· ···· ····	···· ··· ··· ··· ··· ··· ···	143 ib. 144 ib. 145 ib. ib. 146 148 ib. 150 ib. 151 ib.
tion F.—Leadin Notable men of e CHAPT CHAPT Clion A.—Agricu General statistic Soils Sàiláb The chel lan Lipára Maira Rakkar . Rainfall and seas Canal irrigation Agricultural imp Name of implem	ER IV.— Ilture an s of agric  ads  sons plements ents rations—	-PRODU ad Arbor sulture    and appl  Breaking Ploughin Sceds Reaping Threshiv	JCTIO ricultu      g up of gs  	are	     lands   wing	··· ··· ··· ··· ··· ···	···· ···· ···· ···· ···· ····	···· ··· ··· ··· ··· ··· ··· ···	143 ib. 144 ib. 145 ib. ib. 146 148 ib. 150 ib. 151 ib. ib.
ction F.—Leadin Notable men of e CIIAPT ction A.—Agricu General statistic Soils Sailáb The chel lan Lipára Maira Rakkar . Rainfall and seas Canal irrigation Agricultural imp Name of implem	ER IV.— Ilture an s of agric  ads  sons plements ents rations—	-PRODU ad Arbor sulture     and appl  Breaking Ploughin Sceds Reaping	JCTIO ricultu      g up of gs  	are	     lands 	···· ··· ··· ··· ··· ··· ···	···· ···· ···· ···· ····	···· ··· ··· ··· ··· ··· ···	143 ib. 144 ib. 145 ib. ib. 146 148 ib. 150 ib. 151 ib.

1

j

5 5 3

)

1

2 3

# vii

PAGE.

CHAPTER IV.—PRODUCTION AND DISTRIBUTION—continued.

# Section A.-Agriculture and Arboriculture--concluded.

		Silvarvar	U dana		ITOULOU		0000000000				
	Chief stapl	les—Whea	t	•••		•••	•••	•••	•••	•••	154
		Barle	эy		•••			•••	•••	•••	156
		Gran	ı		•••		•••	•••	•••	•••	ib.
		Sarso	on		•••		•••		•••		157
		Tára	mi <b>ra</b>		•••	•••	•••	•••	•••	•••	ib.
		Toba	eco	•••	•••				•••	•••	ib.
		Bájra	ι		•••		•••	•••			158
		Maiz	e		•••						ib.
	Varietics g	rown			•••	•••			•••	•••	ib.
	Circumstar		which	prefer	red			•••		•••	159
	The yearly			- 							ib.
	System of 1				•••		•••		•••	•••	ib.
	General rei	-									161
	Cotton	•••							•••	•••	162
	Rice		•••					•••	•••		ib.
	Sugarcane		•••					•••	•••	•••	163
	Potatoes	•••					•••	•••			165
	Másh, mún		h								166
	Jowár	-	•••			•••		•••			ib.
	Production										ib.
	European i				•••			•••			167
	Arboricultu		•••				•••		•••	•••	168
	Forests		•••			- <b>• •</b>			•••	•••	169
	The hill for	rests		•••	·•·	•••	•••	•••		•••	171
	The plain f								•••	•••	ib.
	Grass distr						••••			•••	173
<b>.</b>			~								
Dec	tion B.—D Live-stock										174
	Cattle disea	•••	•••	•••	••• •	•••	•••	•••	•••	•••	174
			•••	•••	•••	•••	•••	•••	•••	•••	176
	Camels	•••	•••	•••	•••	•••	•••	• • •	•••	•••	ib.
	Donkeys	•••	•••	•••	•••	•••	•••	•••	•••	•••	177
	Mules	•••	•••	•••	•••	•••	•••	•••	•••	•••	ib.
	Sheep and g		•••	•••	•••	•••	•••	•••	•••		178
	Fowls	•••	•••	•••	•••	•••	•••	•••	•••	•••	179
	Dogs	•••	•••	•••		•••	•••	•••		•••	ib.
	Horse-breed	• •	•••	•••	•••	•••	•••	•••	•••	•••	ib.
	Horses and		•••	•••	•••	•••	•••	•••	•••	•••	ib.
	Horses of J				•••	•••	•••	•••	•••	•••	<i>ib</i> .
	The Ráwal	-			•••	•••	•••	•••	•••	•••	183
	Ráwalpindi	Metropoli	tan Ho	rse Fa	ır	•••	•••	•••	•••	•••	ib.

# [Punjab Gazetteer,

viii

# PAGE.

CHAPTER IV	-PRODUCTION AND	DISTRIBUTION concluded.
Section BDomestic	Animals—concluded.	•

.

•

.

	Mules	•••	•••		•••	•••				•••	186
	Prizes	•••	•••				••		••	•••	ib.
	Horses sold	•••	•••	•••			•••	•••	•••		ib.
	Mules	•••	•••	•••	•••	•••		•••	•••	•••	ib.
	Ploughing 1	match	•••	•••	•••		•••			•••	ib.
	Prize giving	g	•••	•••	•••	•••	•••		•••	••·	ib.
	Bees of the	Murree h	ills	•	•••	•••	•••		•••	•••	188
	Bees of the	plain taha	síls, <i>i. e</i>	., Pind	igheb,	Fatchj	ang an	d Ráwa	lpindi	•••	189
Sec	tion C.—Oc	cupations	s, Indu	stries	and C	ommer	ce—				
	Occupation	s of the pe	eople	•••	· • •						ib.
	Trading cla	-	-								191
	Industries a									•••	ib.
	Petroleum o				íl Fate	hiang		•••		•••	192
	Ráwalpindi				•••	- J - C		•••			193
	-	•••									ib.
9	tion D.—P										
Dec	Prices										195
	Difficulties						•••	•••	•••	•••	195
	The Kábul		-				 	•••	•••	•••	190
	Value of la		-					."	•••	•••	ib.
	Wages of la			00		•••	•••	5. <b>*</b> •	•••	•••	202
	Weights an				•••	•••	•••	•••	•••	•••	<b>i</b> b.
Q.	tion E.—Co				•••	•••	•••	••	•••	•••	10.
Dec	Navigable 1										206
	Railway an			•••	•••	•••	•••	•••	•••	•••	200
	Metalled ar				•••	•••	•••	•••	•••	•••	203 210
	Encamping			•••	•••	•••	•••	•••	•••	•••	212
	Dâk bunga	-	•••		•••	•••	•••	•••	•••	•••	213
	District or					•••	•••	•••	•••	•••	<i>ib</i> .
	Saráis		ugaiowa	•••	•••	•••	•••	•••	•••	•••	ib.
	Suitability		or who		 .ff.a	•••	•••	•••	•••	•••	ib.
	Post offices					•••	•••	•••	•••	•••	10. ib.
				•••	•••	•••	•••	•••	•••	•••	10.
	С	HAPTER	V.—A	DMIN	ISTRA	ATION	AND	FINA	NCE.		

# Section A.-Administration and Finance-

Executive and	<b>d J</b> udio	cial			•••		•••			216
Munsiffs	•••	•••	•••			•••	•••	•••	•••	217
Magistrates	•••	•••	•••		•••	•••		•••		ib.
Jails	•••		•••	•••				•••		ib.
Police force	•••	•••	•••	•••	•••	•••				218

.

-

.

à

ix

PAGE.

# CHAPTER V.-ADMINISTRATION AND FINANCE-concluded.

# Section A.—Administration and Finance—concluded.

Gross revenue colle	ctions			•••		•••			219
District Boards and	l Municip	alities			•••	•••		•••	ib.
Municipalities									221
Schools		· •••	•••		••	•••	•••		223
European Schools									227
Lawrence Memorial		-	•••						228
Normal School	•			•••	•••	•••	•••		229
	••• •]a		•••	•••	•••	•••	•••	•••	230
European day-school		•••	•••	•••	••	•••	•••	•••	230 ib.
St. Deny's School	••	•••	•••	•••	•••	•••	•••	•••	231
Medical	•••	•••	•••	•••	•••	•••	•••	•••	
Ecclesiastical	•••	•••	•••	•••	•••	•••	•••	•••	234
Section B.—Land and	l Land R	levenue	∍						
Fiscal history	•••		•••	•••	•••		•••	•••	ib.
Fiscal history durir					•••				235
	ahsíl Ráw								236
Do. do			do.		lo.				239
Do. do			do.		lo.	•••		• • •	<i>ib</i> .
	<b>.</b> .		-		lo.		•••	•••	240
Do. do.		r Khan				9:1-1	 .lo	•••	
	ahsils At							•••	<i>ib</i> .
	ahsíl Pino			SIEUI	rute	•••	•••	•••	242
	e annexa		•••		•••	•••	•••	•••	244
Mr. Carnac's first a	ind secon	d summ	ary se	ettleme	ents	•••	•••	•••	245
Regular settlement	•••	•••		•••	•••	•••	•••	•••	<b>246</b>
Second regular sett	lement	•••	•••	•••	•••	•••	•••	•••	247
Instalments	•••	•••	•••	•••	•••	•••		•••	248
Cesses		•••	·•·		•••				ib.
Section CMilitary	and Fro	ntier—	-						
Strength of militar	ry force	•••	•••	•••	•••	•••	•••		ib.
•			. ~						
CHAPTER VI.—	TOWNS	, MUNI	ICIPA	LITIE	ES ANI	D CAN	TONM	ENTS	5.
Comment statistics of	£ 40								050
General statistics o		•••	•••	•••	•••	•••	•••	•••	252
Ráwalpindi town :									
Head-quarters of of	tices at H			•••	•••	•••	•••	•••	ib.
		láwalpi		•••	•••	•••	•••	•••	<b>254</b>
Ráwalpindi town :	history	••••		•••• •••	•••				254 255
Institutions and pu	history blic build	••••	ndi			•••		•••	<b>254</b>
	history blic build	••••	ndi 	•••	•••	•••		•••	254 255
Institutions and pu	history blic build	lings	ndi 	•••	•••	•••	····	•••	254 255 256
Institutions and pu Taxation, trade, &c	history blic build	lings	ndi  	•••	•••	•••		•••	254 255 256 257
Institutions and pu Taxation, trade, &c Population and vita	history blic build 2 al statisti	lings  ics	ndi  	•••	•••	···· ···· ····	····	···· ····	254 255 256 257 <i>ib</i> .
Institutions and pu Taxation, trade, &c Population and vita Town of Hazro Attock town	history blic build  al statisti  	lings  ics 	ndi  	···· ····	···· ····	···· ···· ····	····	···· ···· ····	254 255 256 257 <i>ib.</i> 258 259
Institutions and pu Taxation, trade, &c Population and vita Town of Hazro Attock town Attock bridge	history blic build  al statisti  	 lings  ics 	ndi   	•••	•••	···· ···· ····	···· ····	····	254 255 256 257 <i>ib.</i> 258 259 261
Institutions and pu Taxation, trade, &c Population and vita Town of Hazro Attock town Attock bridge Campbellpur canto	history blic build al statisti   nment	lings  ics  	ndi   	••••	···· ···· ····	···· ···· ····	····	····	254 255 256 257 <i>ib.</i> 258 259 261 262
Institutions and pu Taxation, trade, &c Population and vita Town of Hazro Attock town Attock bridge Campbellpur canto Murree Sanitarium	history blic build al statisti   nment	lings  ics  	ndi   	····	···· ···· ····	···· ···· ···· ···	····	···· ···· ···· ····	254 255 256 257 <i>ib.</i> 258 259 261 262 <i>ib.</i>
Institutions and pu Taxation, trade, &c Population and vita Town of Hazro Attock town Attock bridge Campbellpur canto Murree Sanitarium History	history blic build al statisti  nment : descrip 	lings  ics  tion	ndi    	····	···· ···· ···· ····	···· ···· ···· ··· ···	···· ····	···· ···· ···· ···· ···	254 255 256 257 <i>ib.</i> 258 259 261 262 <i>ib.</i> 265
Institutions and pu Taxation, trade, &c Population and vita Town of Hazro Attock town Attock bridge Campbellpur canto Murree Sanitarium History Institutions and pu	history blic build al statisti  nment : descrip  blic build	lings ics  tion  dings	ndi     	···· ···· ···· ···· ···	···· ···· ···· ···	···· ···· ···· ····	······································	···· ···· ···· ···· ···· ····	254 255 256 257 <i>ib.</i> 258 259 261 262 <i>ib.</i> 265 <i>ib.</i>
Institutions and pu Taxation, trade, &c Population and vita Town of Hazro Attock town Attock bridge Campbellpur canto Murree Sanitarium History Institutions and pu Taxation, trade, &c	history blic build al statisti  nment : descrip  blic build	lings ics  tion  dings	ndi      	···· ···· ···· ···· ···	···· ···· ··· ···	···· ···· ···· ··· ···	···· ····	···· ···· ···· ···· ···	254 255 256 257 <i>ib.</i> 258 259 261 262 <i>ib.</i> 265 <i>ib.</i> 265 <i>ib.</i>
Institutions and pu Taxation, trade, & Population and vita Town of Hazro Attock town Attock bridge Campbellpur canto Murree Sanitarium History Institutions and pu Taxation, trade, & Pindigheb town	history blic build al statisti  nment .: descrip  blic build	 lings  ics  tion  dings 	ndi      	···· ···· ···· ···· ···	···· ···· ···· ···	···· ···· ···· ····	······································	···· ···· ···· ···· ···· ····	254 255 256 257 <i>ib.</i> 258 259 261 262 <i>ib.</i> 265 <i>ib.</i> 265 <i>ib.</i> 265
Institutions and pu Taxation, trade, & Population and vita Town of Hazro Attock town Attock bridge Campbellpur canto Murree Sanitarium History Institutions and pu Taxation, trade, & Pindigheb town Makhad town	history blic build al statisti  nment .: descrip  blic build	lings ics  tion  dings	ndi     	···· ···· ···· ···· ···	···· ···· ··· ···	···· ··· ··· ··· ···	······································	···· ···· ···· ···· ···· ····	254 255 256 257 <i>ib.</i> 258 259 261 262 <i>ib.</i> 265 <i>ib.</i> 265 <i>ib.</i> 266 266
Institutions and pu Taxation, trade, & Population and vita Town of Hazro Attock town Attock bridge Campbellpur canto Murree Sanitarium History Institutions and pu Taxation, trade, & Pindigheb town	history blic build al statisti  nment .: descrip  blic build	 lings  ics  tion  dings 	ndi       	···· ···· ···· ···· ···	···· ··· ··· ···	···· ··· ··· ··· ··· ···		···· ···· ···· ··· ··· ··· ···	254 255 256 257 <i>ib.</i> 258 259 261 262 <i>ib.</i> 265 <i>ib.</i> 265 <i>ib.</i> 265

.

.

.

# [ Punjab Gazetteer,

# CHAPTER I.

# SECTION A.-GENERAL DESCRIPTION.

The Ráwalpindi district is the most northern of the six districts which form the Ráwalpindi Division, and is situated between 33° 3' and 34° 4' parallels of north latitude, and in east longitude 71° 46' and 73° 41'. Its extreme length from Bhedián on the north to Karai on the south is 50 miles, its extreme breadth from Salgráon on the east to Khushálgarh on the west is 100 miles. Its total area as given by the Survey Department is 4,861 square miles, and the district stands seventh in point of size in the whole Province, the only districts including a larger area being—Hissár, Kángra, Mooltan, Jhang, Montgomery and Dera Ismail Khan.

It is bounded on the north by the Hazára district, on the east by the river Jhelum, which divides it from Chibbal and Funch in Kashmír territory, on the south by the Jhelum district, and on the west by the river Indus, which separates it from the Pesháwar and Kohát districts. It thus forms a part of the table lands lying between the rivers Jhelum and Indus and the outer Himalaya and the Salt Range.

According to the last Administration Report, 1893-94, the Ráwalpindi district stands seventh in order of total area, and seventh in order of population in the Province, and third in order of cultivated area. It contains 4.62 per cent. of the total area, 5.16 per cent. of the cultivated area, and 4.36 per cent. of the population of the British territories of the Punjab.

It is divided into seven tahsils, the names with latitude, longitude and approximate height above sea-level and the head-quarters of which are as follow :--

	To	wn.		North latitude.	East longitude.	Feet above sca-level.
Ráwalpindi			 	33° 37'	<b>73°</b> 6'	1.707
Attock			 	33° 53'	72° 18′	1,200*
Kahota		•••	 	33° 37'	73°26′	2,000*
Murree			 	33° 35′	73° 27′	7,517
Pindigheb			 	33° 14′	72° 18′	1,060
Jujar Khan			 	<b>3</b> 3^ <b>1</b> 6′	73°22′	1,700*
Fatehjang		•••	 	33° 35'	72°42′	1,700

\*Approximate.

Chapter I, A. General Description. Position.

Area statistics.

Boundaries.

Tahsíl divisions.

### [ Punjab Gazetteer,

#### CHAP I.-GENERAL DESCRIPTION.

Chapter I, A. General Description. Tahsíl divisions.

2

Of these Murree is a mountain tahsil in the north-east; Kahuta, part mountain and part plain, immediately south of it and in the east of the district, Gujar Khan adjoins Kuhuta and lies on the south-east; Ráwalpindi lies immediately north of Gujar Khan and west of Murree and Kahuta and is therefore north-central; Fatehjang, adjoining Ráwalpindi and Gujar Khan, is south-central; Attock lies in the north-west and Pindigheb in the south-west.

District head. quarters.

tion.

Ráwalpindi, a town of considerable size having 73,795 inhabitants, and with a large civil station and the largest cantonment in the Punjab, is the head-quarters of the district, as it is also of the Civil Division and the Judicial Division. It is also an important station on the North-Western Railway.

The district is singularly destitute of large towns. Except Ráwalpindi, there is no town in the district with more than 10,000 inhabitants; Pindigheb with 8,462 and Hazro with 7,580, being the two next in size. The district contains 4 per cent. of the urban population of the British Punjab, as against 4.25 per cent. of the total population.

The different portions of the district vary greatly from each other. This may be very easily realized when we Physical configuraremark that the highest point in the district is at Marri (Murree) over 7,500 feet above sea-level, and the lowest point on the Indus at Makhad only 700 feet above sea-level. This district possesses extraordinary varieties of climates scenery, produce and general characteristics.

> Speaking very roughly the greater part of the district may be described as a rough rolling plain, extending from the foot of the outer Himalayas towards the Salt Range, but the use of the word plain is almost ridiculous in regard to any part of the district. In addition to the fact that numerous hill spurs such as the Khairimár, the Chitta Pahár, the Khairi-Múrat, and the Narrar hills destroy its continuity, even when not broken up by regular hills, it is cut up in all directions by ravines and nullahs. These form a very characteristic feature in many parts of the district. They seem to extend in endless ramification for miles and miles, and are known as Kas, Khuder or Khudera. The sides of these are often formed of loose carth or soft clay and mud, and yet they appear to undergo little or no change from year to year. They are evidently the result of the action of mountain torrents in times past, and are most curious and interesting, but they interfere very much with the making of roads and facility of communication.

Mountain system. Kahuta hills.

The Murree and Kahuta hills and the Márgalla range The Murree and are the outskirts of the Himalaya, and it is at the foot of these hills and the openings of their valleys, as in the Kallar portion of Kahuta, in Gujar Khan and in Ráwalpindi tahsíls, that the best unirrigated lands are generally to be found,

Digitized by Google

5

### CHAP. I.-GENERAL DESCRIPTION.

and, with the exception of the Chach plain in the north-west of Attock and the Sil and Soán valleys in the south of Fatehjang, these are the most fertile and prosperous portions of the district.

These Himalayan spurs are well covered with forest and vegetation especially on their northern slopes and have a copious rainfall, and are mostly, though not always, formed Kahuta hills. of clay and sandstone. The other hills differ very much from them in character. The Kála Chitta is part clay and sandstone, but mostly of white limestone, and has far less vegetation and much less rainfall; the hills further north are very dry and barren, and are mostly formed of ancient slate and limestone. The hills of Narrara, near Makhad, again are very bare, hot and inhospitable looking and are formed of limestone, loose boulders and water-worn stones.

The Murree and Kahuta hills, which are offshoots of the Himalayas and which end in the low Baghám hills, form the natural eastern boundary of the district. Behind these hills runs the Jhelum, a wide mountain torrent in a deep bed, with high hills on either side of it. From these hills various streams run out westwards into the plains, the most important being the Soán; and the eastern portion of the district, under this range and the Márgalla spur, including the Gujar Khan and Ráwalpindi tahsíls and the Kallar circle of the Kahuta tahsíl is fairly level, rich, populous and prosperous.

Further west there is the rich Chach plain in the north; a low-lying flat tract of country bounded by the Indus (or Attock river as it is here called before its junction with the Kábul) lying below the Gandgarh and Attock hills, with many wells and extremely fertile. Immediately south of this again lies a very inferior tract, south of the Attock hills and north of the Chitta Pahár, known as "Sarwála," and as the "Maira" tract, with light soil and rock near the gurface, hot, poor and scantily populated. The cantonment of Campbellpur is situated in this tract. To the west of this lies the Attock hill and the river Indus, south of it comes the Kála Chitta Pahár, a range 45 miles long and 12 miles wide at its widest point on the Indus bank.

South of this again comes the northern portion of the Fatehjang and Pindigheb tahsils, both poor and stony tracts. The Jandál country, which is south of the Kála Chitta and in the extreme west of the district near the Indus, is extremely sandy.

South of this again, on the other side of the Khairi-Múrat hills, come the Soán and Síl valleys of Fatehjang, a well watered and fertile tract, in the east, and further west the Síl valley (a different stream) of Pindigheb of inferior fertility, but still, owing to a certain amount of irrigation, a fairly prosperous region; while in the extreme south-west lie the very rough stony, broken and wild tracts of Narrara and Makhad with a very scanty rainfall and scorching climate. This is, except in a few better watered of the Narrara valleys

# Chapter I, A.

#### General Description.

Mountain system. The Murree and

Digitized by Google

In the western portion, as might be expected from the above description, we find large villages of great area, much separated from each other, a much wilder and more scanty population and a much lower degree of advancement and prosperity than in the eastern plains. The Khushálgarh branch of the North-Western Railway has already done, and will in future do a very great deal to improve the Pindigheb and Fatehjang tahsils. Colonel Cracroft has forcibly contrasted the two portions of the district in his Settlement Report from which the following is an extract :-

"" The foregoing is a brief account of the western half of the features of the the district. It is distinct in physical features, population, tenures and in some parts climate, from the eastern section. The mountains are more dry and arid, the heat more intense, the villages fewer, larger in area, more scanty in population, and that population less scattered; the people hardier and addicted to violent crimes and blood feuds. Although this portion of the district includes the richly fertile tracts of Chach, the valleys of the Soán, the Sil, Hassan Abdál and Burhán, yet its general characteristic is vast areas and comparatively small produce, and therefore insignificant revenue; large zamíndári and pattidári estates; powerful proprietors and depressed cultivators.

> "The eastern portion yields more revenue, is more favored in climate, its physical features are less wild, and its population is more dense, and scattered over the country in innumerable hamlets, called Dhoks or Mohrás, belonging to the parent village, betokening more security and a higher degree of cultivation. Here the cultivator often raised by the force of circumstances to the right of proprietorship, and as such yclept a málik-kabza has even as cultivator the advantage over the proprietor, who may well view with envy the fine properties of the landholders of the western section. The tenures are mostly bhaiachára; in short the eastern portion has felt with full force the levelling effects of the Sikh power, while the western has been able to maintain its integrity alike against Gakhars, Khattaks and Sikhs."

4

accuracy of this division.

### CHAP. L-GENERAL DESCRIPTION.

A line drawn past the eastern extremities of the Khairi-

from each other. East of this line would lie the Gujar Khan tahsíl, the Murree and Kahuta tahsíls and the Kandi Soán circle of the Ráwalpindi tahsíl. West of it would lie part of the Kharora circle, which is the poorest part of the Ráwalpindi tahsil, and the whole of the Fatehjang, Attock and Pindigheb tahsils. The existence of the Chach plain and

where wells can be sunk, a very barren and poor tract Chapter I, A. inhabited by Sagri Patháns. General Description.

Múrat and Kála Chitta ranges north and south would make Mountain system. The Murree and a rough, but fairly accurate, division between the eastern Kahuta hills. and western portions of the district which differ so greatly

General review of western portion of the district.

The eastern portion.

Digitized by Google

[ Punjab Gazetteer,

#### CHAP. I.-GENERAL DESCRIPTION.

Taking the mountain ranges in detail first come the Murree and Kahuta mountains, forming a portion of the outlying Himalayas, and extending down as far as Baghám, southwards along the banks of the Jhelum river and out westward in the Márgalla spur which only stops a few miles short of the Kherinuár and of the Kála Chitta hills. These hills and those of Hazára are part of the outer Himalayan system, gradually falling in height from the snow peaks of Kashmir in the north, down to the hillocks of Bagham in the south.

As far as they belong to the Ráwalpindi district they The Murr consist principally of five main spurs, more or less parallel Kahuta hills. to each other, running in general very sharply down from their highest points eastwards to the Jhelum river, and more gradually westwards towards the Ráwalpindi tahsíl. In addition to these five main spurs, with innumerable offshoots and branches, a lateral spur runs down from near Narrar southwards along the bank of the Jhelum through the Kahuta tahsil and Gujar Khan tahsil until it loses itself in low hillocks south of Baghám.

The five chief spurs are known generally as the Murree spur, the highest of all on which the Murree Sanitarium is situated and which attains an altitude of 7,500 feet, the Chárilián spur, a few hundred feet lower, and the Paphúndi spur over 7,000 feet at its highest point. These three are in the Murree tahsil. In the Kahuta tahsil the Narrar spur runs down westward from the grand plateau of the Narrar mountain. This is a table land some miles in length and breadth, 6,000 feet above sea-level and just above the Jhelum river to which it falls in a succession of grand and almost precipitous This mountain with its massive square front and steps. precipitous sides is a very fine and striking feature in the landscape. Precipitous on three sides the spur sinks very gradually from east to west until it strikes the Soán river, which cuts through the western end of the spur, and forms a very wild and picturesque gorge at the southern end of which is situated the renowned old Gakhar fort of Pharwála which was taken by Bábar, and which is still the seat of a very celebrated and very much decayed family of Admál Gakhars.

Further south again is a lower spur running from Utrinna, overlooking the Jhelum down towards Kahuta. This is much smaller and shorter than the others, and its greatest height is 3,763 feet. These hills and the valleys between them are often extremely beautiful, the higher spurs are covered with a very varied growth. Only a few deodars are to be found in Murree and these were specially planted and tended, but there are many very handsome trees of the silver fir species, the ilex oak, the hill oak, the blue pine, chestnuts, wild cherry, some fine ash trees, maples, &c., uniting to form very beautiful forests on the Murree and Paphundi spurs. The lower hills are covered in many places with the green pine, the hill oak, and lower down again we find kangar, khair and phaláa (acacias)

Chapter I, A General Description. Mountain ranges.

The Murree and

# [ Punjab Gazetteer.

#### CHAP. 1.-GENERAL DESCRIPTION.

Chapter I, A. General Descrip-

6

tion. Kahuta hills. olives, and lowest of all a luxuriant growth of sanatha (bog myrtle) and garanda (Prinsepia utilis) and other trees and bushes.

The Paphúndi hill especially is beautifully wooded and The Murree and the scenery in the Murree and Kahuta hills is often very fine indeed, comprising as it frequently does a foreground of lovely woodland scenery with a background of lofty snow clad peaks. Many of the lower valleys, too, are extremely picturesque, especially the Narai valley, between the Narrar and Paphúndi spurs. The hillsides on each side are covered low down with sanatha, the bright green of which contrasts strongly with the dark-green of the pines above, and a tributary of the Soán runs down the valley in which are many picturesque pools. The scenery, too, near the banks of the Jhelum river is often fine, especially below the beetling cliffs of the Narrar mountain. In many cases small hamlets and little patches of cultivation are found high up on hillsides and on mountain tops, most picturesquely situated, and these add much to the beauty of the landscape.

> Many of the hillsides, especially in the Murree tabsil, have been very much cleared for cultivation and the forests were in great danger of permanent injury, if not destruction. A considerable area has, however, now been formed into reserved and protected forests, and some of these will be of great value, and the danger has been averted. Fart of the Márgalla spur has been formed into grass rakhs for the mounted branches of the Ráwalpindi garrison. This Márgalla range is not a continuation of the Murree spur, but of a more northern one which commences in the Hazára district. The Grand Trunk Road cuts through it, some 15 miles north-west of Ráwalpindi, and at this spot, known as the Márgalla pass, there is a handsome monument to General John Nicholson, which is visible for many miles. The North-Western Railway new cuts through the range by a tunnel a short distance north of the Grand Trunk Road.

> Panthers and chittahs are not uncommon in these Murree and Kahuta hills, bears are also found, and in past times tigers have been met with. Chikor, jungle fowl, and various kinds of partridges, and occasionally deer of various kinds are to be found, but good sport is not easily obtained, and the ground is in general very difficult to shoot over.

Next in importance to the Murree and Kahuta hills comes the Kála Chitta range. The Kála Chitta Forest tract General descrip- may be roughly described as a wedge with its base resting on tion of Kála Chitta the Indus, which is at its western extremity, gradually tapering as it proceeds eastward to its apex, about 15 miles north-west of Ráwalpindi and within about 3 miles of the extremity of the Márgalla mountain range. Its breadth at its base is about 12 miles, at the eastern end it gradually tapers down to nothing. Its length is 45 miles. The range is formed of two portions differing very much in appearance from each other, and its structure is of considerable geological interest.

The Kála Chitta Forest.

range.

#### CHAP. I.-GENERAL DESCRIPTION.

The south-western portion known as the Kála Pahár C or black mountain, is generally formed of very dark sandstone, often quite purple in hue, and sometimes almost blackened Gen by exposure to wind and weather; mixed with this are found grey sandstone and red clay.

This portion extends along the southern side from the Indus, throughout the Pindigheb tahsil, ending at the village of Gaggan. Its length is, therefore, 35 miles, its extremo breadth about 4 miles.

The "Chitta" or white hill which forms the main portion of the range runs the whole length of the range on its northern side. Its breadth at its base on the Indus is about eight miles. This portion is formed of white munumilitic limestone, hence its name, but portions of dark saudstone are occasionally to be found cropping up in the midst of it. It is much the more valuable portion of the range both on account of the limestone which is used for burning and of the forest produce which is far better than in the Kála or black portion.

On the sandstone nothing is to be found but stunted phaláa trees (Acacia modesta) and a few useless shrubs, and the grass is poor and scanty. In the limestone portion, on the other hand, especially on the northern slopes there is often to be found a luxurious growth of phaláa (Acacia modesta), kahu (olive—olea ferruginea), sanatha (Dodonaea viscosa), khair (Acacia catechu) and other shrubs, and much of this portion only wants a little care and management to be of very great value.

The range is in general formed of sharp ridges with deep valleys between them. The greatest height attained by the range is 3,521 feet within a few miles of the Indus, and many of the peaks range between 2,000 and 3,000. Some of the valleys are fairly broad and have a considerable area of cultivation in them as in the case of the Gandakas and Kálhi Dilli hamlets. Towards the eastern portion the hills are much lower and are more rolling ridges than hills, but the general surface is throughout much broken and very irregular. There are some streams to be found among these hills, and emanating from them, but none of any importance. The Nandua cuts through the range at Garhi Hassu in a very curious way from south to north, rising in the Khairi-Múrat and discharging into the Haro.

The climate of the tract is dry and hot, consequently only hardy plants which do not require excessive rain, and can sustain the great heat, are found here. The climate and forest produce of this tract differ much from that of hills in the Murree and Kahuta spurs of equal height. The rainfall is much smaller and the heat much greater. Many parts of this range are extremely wild and sombre, and in past times these hills formed a safe refuge for criminals, and even in comparatively

Chapter I, A. General Description. The Kála Pahár.

7

Forest produce.

[ Punjab Gazetteer,

### CHAP, I.-GENEBAL DESCRIPTION.

Chapter I, A. recent times murder and robbery were common in these tracts. General Description. General Description.

Character of produce. but

Communications.

but the forests are of immense value for the supply of fucl to all the cantonments and cities in the neighbourhood. The Campbellpur Railway Station on the North-Western Railway is very conveniently situated for receiving wood brought out from the north of the forest reserve, and

There is no timber of any size produced in this tract,

brought out from the north of the forest reserve, and several of the stations for the Khushálgarh branch line of that railway are conveniently situated on the south of it, and an excellent military road cuts right through the reserve from Thatta on the south to Chhoi Gariála on the north. This is part of the road from Makhad to Attock, made at the time when Makhad was the terminus of the Indus flotilla. There are several other roads passable for camels across these hills.

The Gandgarh hills do not properly belong to this district. They project a short way into the Attock tahsíl south of the Chach plain. The Haro river runs at their foot to the south of the range.

Near these hills and between them and the Kála Chitta range are two ridges, which can hardly be called ranges, running east and west, and known as the Khairimár and the Kawagar. The Khairimár is 8 miles long and less than 2 miles broad, it is 10 miles north of the Kála Chitta range and parallel to it, and is formed of extremely hard stone, a dark blue limestone. This rock is so hard as to destroy the Khair or Sandal used in these parts, whence its name of Khairimári. The forest is nearly all a Government reserve, but there is not much wood or grass on the mountain, although the produce is steadily improving. The fertile valley of Burhán watered by the Chiblat lies between the Gandgarh and Khairimár hills.

The Kawagar hill is formed of black marble with a yellow vein, capable of taking a fine polish, and this is worked into cups and vessels. It is locally known as "Abri." The greater part of this hill is also a Government reserve, and has a large number of olive trees on it from which it takes its name. The Kawagar lies 5 miles north of the Kála Chitta range, and is parallel to it and to the Khairimár which latter lies 6 miles north-east of it. West of these hills lies the Sarwálla tract locally spoken of as the "Maira," and at the western extremity of this are the Attock hills which are very bleak and bare; they are formed of slate with veins of limestone and whitish marble. The Attock fort and town lie at their north-western corner on banks of the Indus.

South of the Kála Chitta in the western portion of the Pindigheb tahsil the Narrara or Makhad hills are found. These hardly deserve the name of hills, being mere ridges of no height.

.

8

Gandgarh hills.

Khairimár hills.

Kawagar.

The Narrara bills.

Š ...

#### CHAP. I.-GENERAL DESCRIPTION.

The range on the other side of the Indus river in the Khattak country is well marked and is known as the Takkargah of Hakani, but on this side there are only low ridges and deep ravines covered with boulders and water-The tract is very bleak and wild, it bears worn stones. little or no wood and is covered only with stunted bushes and coarse grass. In the Narrara iláqa there are some comparatively fertile valleys, but most of them are poor and inferior. The best Hurial shooting in the district is to be had in the Narrara and Makhad hills.

East of this tract in the south of the Fatehjang tahsil the Khairi-Múrat hills are situated, these are about 30 miles from the Indus, and between their western extremity and the Narrara or Makhad tract, the district is a broken plain, bounded on the south by the Soán river. The Khairi-Múrat hills are about 10 miles south of the Kála Chitta and run nearly parallel to it, the tract between them being a rough plain known as the Gheb tract in which the Fatehjang tahsil head-quarters is situate, and through which the Khushálgarh branch of the North-Western Railway now runs. The eastern extremity of this range is 12 miles west of Ráwalpindi, whence it runs westward for 24 miles. A considerable portion of this hill has also been included in a Government reserve, and though it had been almost completely cleared of forest growth it is yearly becoming more valuable. It is formed chiefly of limestone edged by sandstone and earthy rocks, the vertical and contorted strata of which indicate intense disturbance. The southern portion of this range is extremely dreary, formed of rocky ravines and stony hillocks, gradually sinking into the fertile valley of the Soán, the southernmost division of the Fatehjang tahsil. There are also some rough rolling hills south-east of the Khairi-Múrat, on the Soán bank, but this can hardly be called a range.

The Narrar spur, described above, crosses the Soán at Pharwála, and thence the Bhamártrár hill runs westward along the Soán bank, falling into rolling hills which disappear a few miles short of the Khairi-Múrat, ending in curious jagged rocks of remarkable appearance, known as the dog's tooth rocks. These curious ridges extend for some distance in the western portion of the Kahuta and eastern portion of the Ráwalpindi tahsíl, and some of the most curious are visible to the south-west from the Ráwalpindi cantonments.

The drainage slope of the country is from north-west to south-east. The highest point in the district is the Murree country. hill 7,500 feet in the extreme north-east, from this corner spurs run out along the Jhelum southwards and along the north boundary of the district westward. From both these spurs the country falls towards Makhad at the south-west corner of the district. Although the drainage from the northern side of the Khairi-Múrat hill runs north, cuts the

Chapter I, A. General Description. The Narrara hills.

9

The Khairi-Múrat.

Drainage of the

Digitized by Google

۶.

1

#### CHAP. I.-GENERAL DESCRIPTION.

**Chapter I, A.** Kála Chitta spur in the Nandua stream, and joins the Haro; **General Descrip**tion. Kála Chitta spur in the Nandua stream, and joins the Haro; the Haro in its turn falls into the Indus which drops down to Makhad.

Drainage of the country.

10

Makhad is only 700 feet above sea-level, and the drainage from the hills has cut the table land which forms the eastern portion of the Ráwalpindi tahsíl, the Gujar Khan tahsíl and the southern portion of the Kahuta tahsil, and which is known as the Pothowar, in many places into the innumerable ravines described above on page 2.

Plains.

The greater portion of the Ráwalpindi tahsíl, with the Kallar circle of the Kahuta tahsíl and the Gujar Khan tahsíl drained by the Soán form the nearest approach to a "plain" in the district with the exception of the Chach. The average height of this rough plateau is about 1,800 feet, the population of this part is dense, the fields embanked, the cultivation good and villages numerous and near to each other.

It is drained by the Soán, passing a few miles south of Ráwalpindi which falls into the Indus near Makhad, the Kanshi stream passing Kallar and out through the Gujar Khan tahsíl into the Jhelum river, at the borders of the district; and their numerous tributaries. The Grand Trunk Road runs across it, generally on the watershed, and in the Gujar Khan tahsíl, the country east of this road drains into the Kanshi and thence to the Jhelum; west of it, it drains into the Soán and thence to the Indus.

The Chach plain.

The Chach plain, which really is a plain, lies in the extreme north-west corner of the district, bounded on the north and west by the Attock river (as the Indus before its junction with the Kábul is called), and on the south by the Attock hills and the extremity of the Gandgarh spur. This is a very level and extremely fertile tract, 19 miles in length by 9 miles in breadth.

Survey base line.

It is on the Chach plain of Ráwalpindi that the great base line of the Indian Trigonometrical Survey has been measured. Its south-west end is situated in latitude  $33^{\circ}$  53', longitude  $72^{\circ}$  25', on the south end of a mound to the south of the village of Kálu in the Chach plain; its north-east end is in longitude  $72^{\circ}$  32', latitude  $33^{\circ}$  57', on the southern end of a mound at the village of Azghar in the same plain. Its length is 7.831 miles, or 41,345.4 feet, and it was measured between December 1853 and February 1854.

The drainage of the whole district, with the exception of a small portion of the Murree hills on the east, the eastern half of the Kahuta tahsíl and about half of Gujar Khan drained by the Kanshi stream, is into the Indus. The Kanshi stream falls into the Jhelum.

### CHAP, I.-GENERAL DESCRIPTION.

The Indus does not actually flow through any portion of the district, but it divides it from the Pesháwar and Kohát districts, and forms part of its northern and the whole of its western boundary, and receives the waters of almost the whole of the streams which cross the district. On leaving the Hazára district the Indus, there known as the Attock river, suddenly widens out into the open, separating Chach from Yusafzai. It is here very wide, with many separate channels and intervening islands, and so continues until it reaches Attock where it suddenly contracts into a narrow rocky bed, and being joined by the Kabul river on its right bank, it here becomes the Indus, and rushes on through a gorge with high hills on each side, and the Attock fort on its left bank. About three miles below the fort it is now crossed by a very fine iron railway bridge, built in 1883. Below Attock, near Bágh Niláb, it again spreads out into a kind of lake, but soon again contracts and flows thence through narrow gorges being at one place only 60 feet wide down to Makhad, and thence out beyond the district limits.

The river is navigable by native boats as far as Attock, but between Makhad and Attock the passage is difficult and often dangerous, and the labor of getting the boats up against the strong current is very great. The river is largely derived from snow water and is subject to tremendous floods. The average depth at Attock is 17 feet in winter and 50 feet in summer. There used to be a bridge of boats at Attock, but since the railway bridge and its sub-way have been opened it has been done away with. The Indus is of no value to the district for irrigation purposes at present.

The Jhelum river rises in Kashmír at Vernág, in the cast of the Happy Valley, flows through the valley, which it leaves at Bárámúla, whence its course is that of a mountain torrent between lofty mountains and precipitous rocks, as it cuts through the northern extremity of the Pír Panjál range.

From a point a few miles south of Kohála it becomes the eastern boundary of the district and continues its course as a mountain torrent as far as Dángalli, after which it becomes smoother and broader. It is not navigable above this point, but there are several ferries across it between Kohála, where it is crossed by a fine bridge and the south-eastern extremity of the district. Much timber is floated down this river from Kashmir territory, chiefly from the Kishenganga branch which joins the Jhelum, some 20 miles above Kohála, at which junction (Domel) there was a very fine dâk bungalow on the road to Kashmir. Excellent fishing is to be got here especially in the end of August and beginning of September. Good fishing is also to be had at several points between Kohála and Bagham, notably at the mouth of the "Marl," a stream which joins the Jhelum from the left bank in Punch territory, opposite the village of Tanda. The old suspension bridge at Kohala

Chapter I, A. General Description. River System. The Indus.

11

Jhelum.

#### CHAP. I.-GENERAL DESCRIPTION.

and the dâk bungalow at Domel were both washed away in the

Chapter I, A. General Descrip-

tion. The Jhelum. extraordinary floods of 1893. A mule road which is always known locally as "Hall's road" from the name of the Deputy Commissioner under whose auspices its construction was attempted, runs from Dángalli to Kohála along the right bank of the river, but this was not a success, and is now entirely out of repair and impassable in many places. The scenery along this road is extremely beautiful, but the path is of no practical utility at present, nor on account of the extremely rough and difficult country to be traversed is it likely that it ever could be made so without an enormous expenditure. The river throughout has steep and

rocky banks and is nowhere of any use for irrigation purposes. The Soán rises just below Murree and runs for the first 10 miles of its course nearly due south at a steep gradient down picturesque valleys till it reaches the plains near Cheráh. It then cuts through the Narrar spur, here 2,500 feet above sea level, and 800 feet above the river level, making a very striking wild and rocky gorge, one mile in length, at the eastern end of which is still to be seen the picturesque old Gakhar Fort of Pharwála, and through which runs a very rough district path. This gorge divides the Kahuta from the Ráwalpindi tahsil. The river then turns south-west and runs nearly in that direction right across the district traversing the Fatebjang and Pindigheb tahsils, and discharging its waters into the Indus at the extreme south-east corner of the district below Makhad. In the hilly part of its course, it is simply a mountain torrent with rough beds of sandstone, clay and boulders. When it reaches the plains it spreads out over a wide bed, like most Indian rivers, only a small portion of which it fills when not in flood. Here its bed is mostly sandy with an occasional mixture of stiff clay. There are many quicksands, some very dangerous ones in this part of its course. An elephant in the train of the Marquis of Dalhousie was engulfed in one of these when he was on the march to Kálabágh in 1850, and another was also nearly lost. The river is everywhere fordable when not in flood. Although not many cuts or channels have been constructed for diverting water for irrigation purposes, there are many wells on its low banks, and the Soán valley is a very fertile tract. The river is subject to very heavy floods, not only in the barsút in July and August, but in the winter rains of January and February, and these floods prevent the construction of permanent irrigation works. The banks are mostly low stretches on one side with cliffs on the other formed of sandstone and clay; and thick pebbly river deposits are common in its neighbourhood. It has many small tributaries but none of any great individual importance.

No tendency to change of course is at present apparent, and there are no islands in its bed. It is crossed by a fine bridge on the Grand Trunk Road about four miles from Ráwalpindi and by a Railway bridge two miles lower.

The Soán.

3

#### CHAP. I.-GENERAL DESCRIPTION.

The Soán drains a great part of the Morree and Ráwalpindi tabsíls, a portion of the Kahuta tahsíl, the western portion of Gujar Khan plain, and all the southern portions of Fatehjang and Pindigheb. There is some very fair fishing to be got in the Soán river. Its principal tributaries are, on the right bank, the Kharang and the Ráwal, rising in the hills of the Murree tahsíl, and the Leh which rises in the Márgalla range and runs past the Ráwalpindi city and cantonments; and on the left bank the Ling which rises in the Kahuta hills, near Narrar, and runs through a portion of that tahsíl and joins the Soán at Sibála, in the Ráwalpindi tahsíl.

The Haro rises in the Hazára hills near Khanpur and enters the Ráwalpindi district in the extreme north-west of the Ráwalpindi tahsíl, near the village of Bballar-top. It cuts across a small portion of this tahsil, and then enters the Attock tahsil in a north-westerly direction; then it turns southwest, and running just north of Hassan Abdál pursues a generally western direction across the Attock tahsil, passing south of Campbellpur, and finally discharging its waters into the Indus, after passing Chhoi Gariála, near Bágh-Niláb, 12 miles below Attock. In the Nala iláqa which is the first part of the Attock tahsil, into which it flows and in the small portion of the Ráwalpindi tahsíl, which it drains, its waters are much diverted into cuts and small canals known as "Kattha" from which the tract of Panj Kattha takes its name, and these cuts irrigate a considerable area of land in the villages on its banks. There are also many flour mills (jandars) on its banks, especially at Jassian near Campbellpur, where there are a large number on the side streams between rocks and on artificial cuts which have a very curious appearance.

The river is crossed by a wooden girder bridge on the Grand Trunk Road and by an iron railway bridge close beside it, near Burhán, 6 miles from Hassan Abdál. It is usually fordable, except when in flood, but a ferry boat is kept up at Chhoi Gariála, on the cart road from Attock to Makhad which cuts through the Kála Chitta range, a road which was constructed to connect Makhad with Attock, at the time when the former town was the terminus of the Indus Valley Flotilla. The bed of the river is generally stony and the water is clear, blue and limpid, and very pleasing in appearance to European eyes. Its principal tributaries are the Chiblát, in which good fishing is often to be had, and the Saggar which drains the small and fertile valleys of Hassan Abdál and Burhán. There is sometimes excellent fishing to be had in the Haro and its tributaries in March and September.

Although there are no other streams deserving mention under the name of rivers, there are many ravines and *kasis* with water in their beds which are valuable to the villagers.

The most important of these is the Kánshi Kas, which rises in the low hills of the Kahuta tahsil, flows past Kallar, and Chapter I, A.

13

General Description. The Soán.

The Haro.

Other streams.

## [ Punjab Gazetteer,

2

#### CHAP. I.-GENERAL DESCRIPTION.

Chapter I, A. General Description. Other streams.

and.

14

out through a considerable portion of the Gujar Khan tahsil, tho drainage of which it receives and finally discharges into the Jhelum. At one part of its course this stream disappears for several miles to re-appear again in undiminished volume. It occasionally runs dry in years of drought. The Raish, a stream running into the Indus some 10 miles below Khushalgarh, is chiefly remarkable for the very deep and rocky bed which it has cut for itself.

Alluvion diluvion.

There is very little alluvion and diluvion on any of the streams in this district. What there is occurs on the Soán and Sil streams, and there are no local customs of any special interest connected with the subject.

The old rule was that deductions from the revenue were allowed only when the injury by diluvion amounted to more than 10 per cent. of the total cultivated area and additions were only made when the increase by alluvion exceeded 10 per cent. This rule was often hard on individuals, and since the commencement of the current Settlement deductions and additions are made in accordance with the actual amount of diluvion or alluvion which takes place in individual cases.

Minor tracts. Marshes.

There are two well known marshes or *jhils* in the district.

One which is always known as the Khánna Jhíl, and which really consists of two marshes, one 35.49 acres in extent, close to the Khuna Dak village, and the other close to the Sohan village, of 8.74 acres, is situated about 4 miles from the Ráwalpindi Cantonment. These are formed by the Kharang stream, and there is some rice cultivated, and small area of excellent sugarcane in the depression surrounding it. It is also excellent snipe ground, and being close to Ráwalpin li is very much shot over.

Hatti Jhíl.

Remission and suslands.

The other marsh is situated about 12 miles from Attock on the Grand Trunk Road at Hatti. This is generally known as the chel and is 607.28 acres in extent, and there is some rice cultivation here also. Here, too, at times very fair snipe and some duck shooting is to be obtained.

One point deserves notice here; owing to excess of pension of revenue water, portions of the chel cultivated lands become too wet on chel cultivated for cultivation, and their owners are given to apply for remission or suspension or even reduction of revenue on such grounds. All such applications should be received with great caution. The zamindárs often leave such lands purposely uncultivated, and even when their being left fallow is involuntary on the part of their owners these usually receive a larger return in the shape of grass than they could have received had the lands been cropped. The owners of these lands often take grazing fees from neighbouring villages for permission to

#### .CHAP. I.-GENERAL DESCRIPTION.

graze their cattle here, which those villages having no grazing lands of their own are only too glad to pay. General Descrip-

tion The Jhelum flows through a rocky bed and the Indus does the same with the exception of a small portion at the Remission and sna-north, so long as they form the boundaries of this district. on *chel* cultivated The Soán is the only river which to some extent effects the lands. cultivated lands of the villages on its banks.

Alluvion and diluvion only take place on a small scale in this tract, no large portions of land are ever carried bodily away from one village to be added to another. When boundary marks are carried away by floods, they are restored on its subsidence, and the proprietary rights of villages on the same and opposite sides of the river are not affected by the slight changes caused by the action of the river.

It is usual to regard the climate of Ráwalpindi as Climate, temperaparticularly good, and in some respects, no doubt, this is true. ture and rainfall. The district rejoices in a long cold weather and a short hot one, which latter is, however, usually very severe for short periods, but the climate varies much in different parts of the district.

In the cantonment itself, January and February are usually extremely cold and rainy, March is generally pleasant with occasional rainy days, April is hotter but not in general unpleasantly so except in the middle of the day, May and June are dusty and hot, and a great increase is felt in the heat immediately after the cutting of the spring crops in the early part of May, but owing to the proximity of the hills the heat in these months in the eastern portion of the district is not so great as in other places further south. In the western portions of the district, however, among the rocks of Attock, the sandy slopes of Jandál and the low hills of Narrara and Makhad, the heat, experto crede, is of the most intense description, and is found almost unbearable even by the natives of the tract. The wells and tanks dry up, hot winds blow, the glare of the sun is terrific, reflected as it is by white sand and almost red hot rocks. The breaks in the rains are much longer, and even in August sometimes the country appears quite dry and resembles a furnace. The inhabitants are nevertheless a fine robust race, but in Pindigheb they suffer much from tape-worm. In July the rains fall, and in the beginning of August there is generally a break with a short period of extreme heat, after which it generally gradually cools down through September, the end of which and the beginning of October after the cessation of the rain are sometimes feverish.

The latter half of October and November is generally the most delightful part of the year. There is little rain and the air is cool with bright sunshine. December again being often cold and bleak. The nights in December, January

Chapter I, A.

15

CHAP. I.-GENERAL DESCRIPTION.

Chapter I, A.

General Description.

16

ture and rainfall.

and early February are often intensely cold, and east winds which are very trying, are often prevalent.

All the north-eastern portion of the district which is sub-Climate, tempera. ject to the influences of the Murree and Kahuta hills and the Jhelum river has a much more regular and copious rainfall than the south-western portion which has a much longer and drier hot weather and a shorter winter. The further the tract lies from the hills, as a rule, the less rain it gets, but the rainfall seems also to follow the river valleys in a curious manner and often seems very capricious. The valleys on the Soán banks get much more rain than those a few miles distant from it. The rainfall and climate of the Makhad tract, for instance, is very different indeed from that of Ráwalpindi. The Murree hills have a climate of their own with copious rains and much winter snow; snow has been known to fall also in Ráwalpindi, and in February 1883, after six days' incessant rain, much of the plain country, north of Ráwalpindi, was for a short time under snow.

> Locally the following names are sometimes used for the various seasons. The hot season is called "Unhála;" the rains as elsewhere "Barsát ;" the spring "Khuli-Bahár, " and the autumn and winter "Thandi Bahár."

> There are two "rainy seasons" in the Ráwalpindi district, the summer rains or "barsát," and the winter rains. The summer rains, which are common to the whole country, present no very striking features unless it be their occasionally curiously partial nature. They begin about the second week in July, and end about the beginning of the second week in September. There is generally a break early in August. The eastern half of the district at this time gets much more rain than the western. Rain often falls on one side of the Márgalla hills and not on the other, and so with other spurs, and even when there are no hills to account for it a belt of rain will cross the district watering some villages and leaving others quite dry. Heavy rain has been known to fall in Ráwalpindi city and not a drop in the civil station and vice rersa.

> The other rainy season which is more peculiarly characteristic of this district commences usually in January and lasts to the beginning of March, and there is often rain again at the end of that month. The rain at this time is usually copious throughout the district, though as usual most falls in the eastern portion, accompanied by heavy falls of snow in the hills, and it is to this rain that much of the success of the wheat cultivation of Gujar Khan, Ráwalpindi and Kallar is due.

The district is on the whole an extremely healthy one for Europeans, but is trying and rather severe at certain seasons of the year, and, owing probably to the large num-ber of houses recently built and to the crowded state of the cantonment and civil station, there is more sickness now than was once the case.

Rainfall.

Health.

[ Punjab Gazetteer,

# CHAP. I.-GENERAL DESCRIPTION.

17

The health of the European troops in Ráwalpindi is generally excellent, and most of those quartered in the cantonment have also the advantage of being sent up to the Murree hills or to one of the Gallis either for the whole or some part of the hot weather.

The average rainfall at each tahsíl head-quarters for the last five years is given below, but it must be remembered that Pindigheb itself is on the banks of the Soán and receives much more rain than any other parts of the tahsíl, so that this table hardly gives proper data for comparison in the case of that tract :--

1	2	3	4	5	6	7	8	9	10	11	12	13	14
		FALL	OF BA	IN IN	INCHE	8, TBN:	THS AN	ID HUB	DEEDT	пз ор	AN IN	сн.	
¥ 248,	April.	May.	Juno,	July.	August.	September.	October.	November.	December.	January.	February.	March.	Total.
	- '		ţ	ſ	RA	WAL	PINDI	•	,				
1888-80	1.60	(	1.20	13.10	6.00	0.70	0.40	1.20		4.80	7.20	0.60	37.7
1889-90	<b>2</b> •60	1.20	0.00	9.00	10.00	0.80				0.72	1.23	1.20	29.17
1890-91	1.64	1•57	1.71	20.17	14.90	0.81	<b>0.</b> 70	1.26	<b>\$</b> '14	4.30	6.16	2.33	60.08
1891-92	1.78	1.01	0.54	1.88	10-31	1.62	1.01	0.02		0.02	0.22	0.65	18.83
1892-93		0.20	1.88	5.20	12.26		0.31	0.05	2.63	6.02	4.06	0.92	<b>31-3</b> 0
Total	7.62	4.22	5.63	50.64	51.37	3.08	<b>2.1</b> 2	2.23	6.26	16.08	19.20	6.31	180.1
Averago	1.25	0.01	1.13	10.13	10.87	0.80	0.10	0.21	1.32	3.55	3.84	1.26	36.03
					Δī	TOCK							
1888-89	<b>0</b> ·10	0.20	0.20	1·70	7.20	0.20		1.60		2.60	5.00	0.30	10.40
1889-90	4.10	1.30	<b>0·1</b> 0	1.60	<b>6·3</b> 0					0.80		1.10	18.30
1890-91	1.60	0.50	0.60	5.00	5.10		1-10	3.30	<b>2</b> ·23	2.11	4.16	1.10	<b>27·1</b> 3
1891-92	0.80	<b>0°3</b> 0		1.30	<b>3</b> ·03	0.20	0.10	0.10		0.51		0.88	8.63
1892-93			0.62	3.33	7.65				0.08	5.31	0.01	1.47	19.40
Total	<b>6</b> .60	2.00	1.22	15.93	30.18	1.20	1.20	5.00	2.31	11.39	10.37	4.85	02.88
Average	1.32	0.10	0.31	3.15	6.01	0.21	0.30	1.00	0.16	2.28	2.07	0.02	18.26
						KAHU	TĂ.						
1888-89	0.20	0.10	<b>0.20</b>	8.80,	9.40	0.10	0 <b>.3</b> 0 <sup>t</sup>	1.10	0° 401	6.60	5.30	<b>0.7</b> 0	/ 33-80
1889-90	1.20	1.10	<b>3</b> ·10	11.10	10.80					0.00	0.32	1.67	33.21
1890-91	1.46	0.38	1.43	23.80	11-37	3.91	0.81	0.72	4.32	6°57	7.60	4.10	66-95
1891-92	2.60	0.23		1.21	13.90	<b>2</b> ·38	<b>4</b> ·0 <b>1</b>	0.10		0.32	0.53	0.82	20.42
1892-93		0.22	3.35	<b>9·</b> 13	18.87	1.32			<b>2</b> •70	6.52	5.75	1.41	40.35
Total	5.26	3.16	8.32	57.16	64.34	7.74	5.18	1.92	7.42	20.69	19.31	<b>9</b> .03	210.06
Average	1.12	0.63	1.67	11.43	12.87	1.02	1.01	0.38	1.48	4.14	3.86	1.81	42.0

- Chapter I, A. General Description. Health.

								-		Ì I	unia	ab Ga	azet	teer,	
	18												,		
Chapter I, A.	1	2	3	4	5	6	1 7	8	19	10	1 11	12	13	14	
General Descrip-			Fur						<u> </u>		(	(		1 19	
tion Health.		FALL OF BAIN IN INCHES, TENTHS AND HUNDBEDTHS OF AN INCH.												·	
	YEAR.														
						ŗ.	September.	er.	November.	iber.	Ŀ	· Ér	.		
		April.	May.	June.	July.	August.	cpter	October.	пэчо	December.	January.	February	March.	Total.	
		<u> </u>	~		<u>-</u>	<b>A</b>	<u></u>	<u> </u>	<u>z</u>	<u> </u>		<u> </u>	R	Ĕ	
	1000 00	••••		0.00			MURR			,					
	1888-89 1889-90	0.80 4.90	1·40 4·90	2·20 2·40	13.00 22.00	13·30 10·10	1.60 3.20	1.40		0.20	0.7(	<b>3.2</b> 0	•	42.00	
	1890-91	3.20	0.80	1.80	11.80	15.60	3·20 2·50	 8·40	0°20 4°60	0.60 0.40	<b>0.0</b> 0	··· 2•40	1.70 14.00		
	1891-92	3.00	1.80	1.20	<b>2</b> ·10		<b>3</b> ·40	3.46	1.46		0.75	1.22	1.50	31.52	
	1892-93		1.21	<b>3·6</b> 8	13.67	22.35	2.31	0.55	0.22	1.61	14.20	<b>16</b> ·60	<b>3.7</b> 0	80.73	
	Total	12.40	10.11	11.58	62.57	72.65	13.01	8.48	9.01	2.81	16.85	23.75	22.60	266.15	
	Average	2.48	2.09	<b>2·</b> 32	12.21	14.23	2.00	1.70	1.80	0.26	<b>3</b> •37	4.75	<b>4</b> ·52	53.23	
	PINDIGHEB.														
	1889-89	0.60	0°201	1.30	5.00	5.00	0.001	0.80	1.00		1.80	<b>3.7</b> 0]	1.00	22.20	
	1889-90	2.10	0.00	0.80	3.50	<b>3·9</b> 0	0•30				0.40	0.12	1.20		
	1890-91	1.74	0.20	0.33	4.74	3.21		1.60	1.63	1.20	<b>2·</b> 25	<b>3</b> ·72	<b>2·</b> 48	24.20	
	1891-92	1.03	0.13	0.50	2.32	5.11	0.02	<b>2·3</b> 5			0.10	0.02	0.41	12.76	
	1692-93	<u></u>	0.10	0.62	9.18	7.96		0.15	0.01	1.01	2.76	1.04	1.37	24.20	
	Total	- 5°47 - 1°09	1.02 	8·25 0·65	25·37 5·09	25·48 5·10	2.17	4·87 0·98	2.67 0.53	2·71 0·51	7:31	8.66	6.01	96.79	
		100	0.00		0.00	010		0.00	0.03	0.33	1.16	1.73	1.38	19.36	
						GT	JJAR I	KHAN	r <b>.</b>						
	1888-8 <b>9</b> .	<b>I</b> 1		1.00	4.60	11.10		0.30	<b>0.1</b> 0	0.50	3.40	6.30	0.20	26·70	
	1880-90	1.30	1.10	0'40	4.20	8.80	0.30				1.96	0.30	<b>2·</b> 20	<b>20</b> .05	
	1890-91	<b>2</b> •60	1.22	2.09	11-13	8.48	<b>2·</b> 40	0.60	0.65	3.11	<b>4</b> •19	<b>3·7</b> 5	<b>2</b> •89	43-18	
	1891-92	1.26	6.91	1.34	<b>2</b> ·32	5.22	1.00	0.52	0.40		0.21	0.06	0.28	14.03	
	1802-93	i	0.17	1.65	4.55			<u> </u>	0.10	2.26	5.00	5.00	0.65		
	Total	5.46 	4.06 	6·48 	26·80 5·36	41·23 8·85	3.70 	1·15 0·23	1·20 	5·57 1·11	16·25 3·25	14·41 2·88		136·48	
							1					2 00	1.92	27.30	
	1000 -0	. 1.40	1 0.00	0.10	1,10		атенј		0.801						
	1888-59 1889-90	1·40 2·50		0·10 0·80		14.60 4.30	 1·10	0·50	0°70 		2'80 0'80		0.60		
	1890-91	0.200		0°±0	1			0.25	 1•55	 3.02	3.20	0.70 3.91	2·33 1·77	21·13 25·37	
	1891-92	1.61			1	6.20		<b>2·</b> 55				0.22	0.20		
	1892-93			1.20	8.16	7.03			0.50	1.80	<b>3</b> ·35	2.61	1.66	26.04	
	Total	6.51	1.20	2.80	23.84	37.38	2.22	3.22	2.45	4.82	10.12	12.07	7*06	114.30	
	Average	1.24	0.34	0.26	4.79	7.47	0.42	0.71	0.40	0.06	2.03	2.41		22.86	

ļ

Ą

I 1

4

١

4

.

.

4

CHAP. I.-GENERAL DESCRIPTION.

19


Chapter I, B.

Geology.

Health.

The average rainfall at head-quarters given by observations extending over 30 years for each month is as follows :---

RAWALPINDI DISTRICT. Statement showing rainfall from the year 1863-64 to 1892-93.



	April.	May.	June.	July.	August.	Septem	October	Novemb	Decemb	January	Februar	March.	Total.	
1002.01	1.3			10.0										
1863-64	4.8	43	3.0	13.3	10.8	1.1	0.5	0.3	1.7	0.0		0.6	36.6	
186 <b>1-65</b> 1865-66	2.0	04	0.4	2.4	11.4	3.1		07	2.3	2.7	2.8	2.0	27.2	
1865-66	3.2	0.1	1.0		7.3	1.8				1.3	2.0		21.8	
1867-68	1.8	1.3	01	22	5.8	1.7	•••		0.4	1 0.6	1 1.1	0.9	16.2	
1868-69	3.0	1.7	1.0		1.8	0.9	0.3		1.9	3.2	111	12.3	38.2	
1869-70	0.2		1.2	5.6	0.3	4.3	0.2		0.8	01	0.1	3.3	17.0	
1870-71	20	0.3	1.9	13.0	9.4	2.2	0.5		0.0		5.6	0.1	36.2	
1871-72	0.8	0.8	4.2	7.4	3.7	5.1			1 1.5	6.1	0.9	3.0	32.8	
1872-73	2.8	2.2	0.8	8.3	2.6	4.1		0.3	01	1.9	1 1.1	0.9	25.1	
1873-74	01	3.2	0.1	9.5	7.2	2.8	1 11	0.1	0.4	3.8	0.1	3.6	32.6	
1874-75	2.1	0.7	5.8	12.1	7.5	6.1				0.2	2.5	1.1	38.1	
1875-76	0.5	14	1.6	9.7	13.8	10.0	20	0.7	4.0	3.4	1.9	3.5	53.1	
1876-77	2.8	1.2	1.2	9.3	5.9	1.2	0.7	1.5	0.5	5.5	5.4	1.1	36.6	
1877-78	4.7	1.1	1.6	2.4	2.2	1.4	2.9	4.2	6.2	0.0	4.5	0.4	33.4	
1878-79	6.8	4.8	0.2	6.7	5-1	1.9	0.8				0.5	2.5	20'8	
1879-80	0.5	0.5	5.3	5.1	16.1	2.8			1.4	0.5	2.1		33.7	
1880-81		0.0	3.0	5.1	24	2.2			1.0		3.4	1.7	20.3	
1581-52	2.8	0.2	0.0	1.0	8.7	2.1	1.8		0.4	3.1	0.0	0.3	25.5	
1682-53	2.1	0.7	2.2	6.0	6.0	9.7		•••	0.4	4.5	0.2	1.2	31.6	
1883-84	0.5	1.6	0.1	4.3	4.0	6.0	0.6	3.0	0.4	2.0	2.3	3.8	29.5	
1891-85	1.6	0.5	1.2	7.3	7.7	4.6	1.3	•••		11.0	1.8	1.1	38.1	
1885-86	3.3	5.3	1.3	2.3	11.2	1.2	0.1	•••	1.5	3-7	1.8	3.8	35.8	
1556-57	0.2	2.5	0.5	6.2	9.3	1.0	0.8	•••	1.1	1.1	0.1	0.8	24.7	
1887-88	0.1		0.5	11.8	8.9	6.0	1.3			2.6	2.3	1.0	34.10	
1888-89	1.0		1.5	13.1	6.9	0.2	0.4	1.5		4.8	7.3	0.6	37.70	
1659-90	2.60	1.20	0.60	9.90	10.00	0.80	0	1.00		0.75	1.53	1.79	29.17	
1890-91	1.61	1:57	1.21	20.17	14.90	0.81	0.70	1.50	4.14	4139	6.16	2.33	60°08 18°89	
1891-92	1.28	1.01	0.24	1.88	10.31	1.67	1.01	0.02			0.22	0.65	34.30	
1892-93		0.20	1.29	5.50	12.26		03.4	0.05	2.65	0°07 [	4.06	0.84	31 30	
_		,		'		,		I	I.		1	,		

Diseases.

.

The inhabitants of this district are in the main robust, healthy and of fine physique. Fever is occasionally prevalent after the rains, and the hill-men occasionally suffer from an epidemic of fever known among them as sather or seven-day fever which makes fatal ravages. Tape-worm is prevalent in parts of the western tahsils, probably from the water which the peeple are obliged to drink. Small-pox is often prevalent in the bázárs. The people are generally long lived, and Colonel Cracroft mentions the case of a centenarian.

"Namely Wazír-Tora, the principal agent of the Malliks of Pindigheb, in Sambat 1846 (A.D. 2789) he was a young man in the service of Mallik Imánat Khán, the great grand-father of the present Malliks. He died only recently more than a hundred years old in the full enjoyment of his faculties."

# SECTION B.-GEOLOGY.

· · Our knowledge of Indian geology is as yet so general Geology. in its nature, and so little has been done in the Punjab in the way of detailed geological investigation, that it is impossible



# [ Puniab Gazetteer,

But a

### CHAP. I.-GENERAL DESCRIPTION.

Chapter I, B. Geology. Geology.

been most kindly furnished by Mr. Medlicott, Superintendent of the Geological Survey of India, and is published in extenso in the provincial volume of the Gazetteer series and also as a separate pamphlet. Some information regarding the local geology of the district will be found in a paper on the Ráwalpindi Hills in Vol. V. of the "Records of the Geological Survey" and on the Murree Hills in the "Records of the Geological Survey" for 1872.

The district is not rich in minerals. The veined marble (abri) found in the Kawagarh hill, is worked into cups and other ornamental objects, but the cost is great on account of the hardness of the stone and the absence of skilled labor. The pillars of the pavilion in the garden of Bairám Khán at Attock are made of this beautiful stone. Mortars and pestles made of this stone are highly prized. Petroleum is found in small quantities at Ratta Hotar, near the same locality, 13 miles from Ráwalpindi, and also at Sadkál, south of the Chitta Pahár, to the north of Fatehjang, on the road from that place to Campbellpur. The oil outturn has diminished since 1878. It is used in the Ráwalpindi Gas works, from which some of the barracks and the church are lighted. Gypsum is found in considerable quantities along the southern part of the hills, from Murree westwards; but it is not utilized either as a manure or as a cement by the natives.

Lignite is occasionally met with in very small quantities in some parts of the Murree hills and in the Khairi-Múrat range, and an inferior description of anthracite is found in small quantities in the Pindigheb tahsil, near the banks of the Indus. Quite recently true coal, and not lignite, was found in the Chitta Pahár, at several spots and notably near the villages of Mungi, Chúi, Bágh Niláb, and Sojhanda Báta, where it was worked by the North-Western Railway. It was found in wedge-shaped pockets or small seams which, when followed up gradually tapered out and disappeared in shale. Some of these pockets in Chúi and Sojhanda Báta were in the hillsides, whilst others were in pits from 10 to 50 feet below the surface. The outcrops generally, but not always, occur in watercourses, the scour of the water having exposed shale which, when followed up, leads to coal. The coal is very friable, and rapidly crumbles to dust when exposed to the air. This is always the case with surface coal, the pressure of superincumbent strata being necessary to solidify it. In 1882-83 several borings were made in the hills and also in the valley of the Háro. But after the surface shale and coal were exhausted, nothing was found but hard compact limestone in the hills, and sand, shingle and other alluvial deposits in the valley. A large quantity of the coal dust was mixed with cowdung and compressed

to discuss the local geology of separate districts. sketch of the geology of the Province, as a whole, has

20

Minerals. Marb .

#### CHAP. I.-GENERAL DESCRIPTION.

into cakes and so used for burning lime and surkhi, for which purpose it was found cheaper than either firewood or charcoal. So, too, the coal was largely used in the smithles and Flora. other works connected with the erection of the Attock bridge. A ton was sent to the Ráwalpindi Gas works, where it yielded from 7,000 to 8,000 cubic feet of gas and 13 cwt. of coke which was considered a very favorable result.

Gold is found in small quantities in the beds of various streams, tributaries of the Jhelum and of the Indus throughout the district, but it hardly pays to extract it from the sand which contains it.

In the Ráwalpindi tahsíl the persons principally employed in this occupation are Hindús from the western bank of the Jhelum, who have settled in some of the villages on the banks of the Soán, but the work is hard, the outturn precarious, and the average profits are small. Only about Rs. 300 worth of gold is taken out yearly.

In the Attock tabsil gold is found on the banks of the Indus, and the right to extract the precious metal is granted yearly to a contractor. Rs. 120 was paid for this right in 1894. Gold is also found on the banks of the Ráish, Síl and other streams in other parts of the district.

In Pindigheb licenses are issued at a fixed rate per " Dhrún."

The mode of extraction is simple, 10 or 12 lbs. weight of the sand is placed in a shallow basin-shaped tray, called in the east a "Parátra" and elsewhere a "Dhrún" and this is re-peatedly washed, the water and the light sand being repeatedly thrown off until a dark deposit with minute shining specks of gold in it is left. Mercury is then added to this, which unites with the gold grains to form a small nodule, the mercury is then detached by the heat of a fire, and a small globe of gold remains. The "Dhrúns" are generally owned by one person, and the gold-washing is done for him by paid labourers, who get a share of the profits which varies from Re, 1 per diem down to nothing at all when no gold is obtained. The average does not exceed Rs. 6 or Rs. 7 a month, and gold-washing is now less common than it once was, as more permanent employment and certain return is to be got in many forms of ordinary daily labour the rate of remuneration for which has risen greatly of late years.

### SECTION C.-FAUNA AND FLORA.

The Murree and Kahuta hills are covered with forest A list of the principal species is given below. trees.

There are no deodar (cedrus deodar) forests in this district. A few deodars are to be found in private "compounds" in Murree, some growing fairly well, and doubtless the

Chapter I, C.

21

Minerals. Marbles.

Gold-washing.

Flora.

# [ Punjab Gazetteer,

### CHAP. I.-GENERAL DESCRIPTION.

Chapter I, C. Fauna and Flora. Flora.

 Forest Department will, as a consequence of the recent Forest Settlement, shortly make plantations of these trees on ra. the Paphúndi spur and elsewhere. Previous attempts in this direction under less favorable auspices have been, however, as yet unsuccessful.

On the higher spurs the biár (Pinus excelsa) or blue pine grows well, and the timber of this tree is much valued in this district. Nearly all the full grown trees have, however, already been cut for building purposes in Murree. The wood of this tree so much prized here is little valued at Simla or elsewhere; its superiority in these hills is to be probably attributed to the soil and climate of Murree which appears to be favorable to the development of resin. There are valuable young forests of this tree on the Paphúndi spur and in the Masot and Burhán reserves, but hardly any large trees.

The pludár (Abics webbiana) grows abundantly on the Murree spur itself, and is a fine handsome tree, growing often to a height exceeding 100 feet, and measuring 10 feet in girth 3 feet from the surface of the ground. It is now much used for building purposes in Murree, although it rots more quickly than biár. Abies smithiana is also found. Hill oaks also grow well and in large quantities in the Murree hills. On the higher ridges the mountain oak, barungi (quercus laxi/lora) is often a very fine tree, and the quercus incana or rhim also grows luxuriantly lower down. The quercus dilatata is also found but is not so common. It is known as baren locally. There is a fine, though small forest of oaks in the Burhán reserve, 5 miles north of Murree.

The green pine, chir, or Pinus longifolia grows all over the Murree hills between the height of 2,000 and 6,000 feet. There are some fine forests of this tree, the Panjar Forest in the Kahuta tahsil being especially well known. The people say that the wood of Panjar chir is as good as that of deodar, and the pines of this forest are of their kind probably unsurpassed in the Province, but Forest Officers are rather apt to complain that there are too many rather than too few trees of this species.

There are also some but few fine mountain ash trees on the Murree hills, and two species of elm (Ulmus wallichiana), the Himalayan horse-chestnut (Pavia indica), wild-pear (Pyrus variolosa), and bird-cherry (Prunus puddum), the lovely tints of whose leaves in autumn add much to the beauty of the hillsides. Several kinds of poplar, of which those known as the palách (Populus ciliata), and the sufeda (Populus alba) are most common, willow (salix) and maple (Acer cultratum) are all common near Murree and on the higher spurs. Lower down are found kangar (Pistacia integerrima), a fine hard wood tree, tún (Cedrela toona), a good deal of wild olive (kao ohea Europea), several acacias, as phuláa (Acacia modesta), khair

#### CHAP, I.-GENERAL DESCRIPTION.

(Acacia catechu) and ber (Zizyphus jujuba), whilst on the lowest Chapter I, C. slopes of all various bushes such as garanda (Prinsepia utilis), and sanatha, bog myrtle (Dodona burmanniana) grow luxuri-Flora. Flora.

Drek (Melia sempervirens) is met with but is more common in the plains, shisham or túli (Dalbergia sissoo) is also found in fair quantities on the lower hills. There are some bamboos also on the lower hills, chiefly in the southern slopes of the Márgalla spur.

In the Kála Chitta forests there are no pines or oaks, the trees most commonly found being *phulúa* (Acacia modesta), *khair* (Acacia catechu), kao (wild olive) with sanatha and granda bushes, and on the Khairi-Múrat the forest produce is similar to this.

In the plains the commonest trees are the ber (Zizyphus jujuba), shisham, drek or bakain, the Persian lilac, phulai, khair, sirrus (serrisa); bor trees and pipal trees (Ficus indica and ficus religiosa) are also found in many villages.

In the lower portions of the Kahuta tahsil and the northeast of Gujar Khan mange trees are not uncommon. These are generally found in small groups of three or four rather than in groves, and are a source of considerable profit to their owners.

There are a few chenár (Platánus orientalis) trees at Saidpur and Núrpur, and some have just been planted by the Cantonment Magistrate in Ráwalpindi. Those who have visited Kashmír are apt to regret that this tree has not been more cultivated for shade in this district, the climate of which appears favorable to its growth. The want of sufficient water, however, makes its cultivation difficult.

In the Murree hills and to a less degree in the Kahuta hills also, many of the villages have a considerable number of more or less cultivated fruit trees, of which the most common are the akhrot (walnut, Juglans regia), the amlok (Diaspyros lotus), the nakh (Pyrus communis), the khubáni (Prunus armeniaca), and alúcha (Prunus domestica), with a few pears and apples.

The only forests worthy of the name in the district are those in the Murree and Kahuta tahsils and on parts of the Kála Chitta hills. There are various preserved areas, however, elsewhere in the district, as on the Khairi-Múrat hills, the Khairimár, Káhngarh and in the Narrara tract; the commonest tree in these being the *phuláa* (acacia). The olive is also found, growing luxuriantly on the Káhngarh hills and elsewhere. Except in these preserved tracts the plains of the district are generally scantily supplied with trees.

23

# [ Punjab Gazetteer,

Ą

#### 24 CHAP. I.-GENERAL DESCRIPTION.

.

•

. .

Chapter I, C.A list of the most important trees of the district kindlyFauna and Flora.Supplied by Mr. W. F. Shakespear, Deputy Conservator of<br/>Forest trees of the<br/>district.East of Forest trees in the Ráwalnindi district.

Botanical.		Local.		English.	Remark.
والتراجعين والمتعالم والمتعادة			- -		
A					
Albizzia Lebbek	•••	Sirín Gharia.	•   •	Sirris	Scarce.
Acacia Catechu	•••	Khair		•••	Fairly common.
, Modesta Eburnea	•••	Phuláa Dudea Bambúli		•••	Common. Shrub.
Æsculus Indica	•••	Bankhár	• ] :	Horse chestnut	Fairly common.
Adhatoda Vasica Acer Cultratum	·	Bahekar Trikan		Maple	Common. Not common.
Abies Pindraw	•••	Palúddar		Himalayan silver fir.	Only about Mur.
Andromeda ovalifolia	•••	Rattankát.	1		rce.
В			ł		-
Bomb <b>ax M</b> alab <b>a</b> ricum	•••	Simmal	. ( 0     	Cotton tree	Grows to great size, one at Bobri, near Chattar, over 22 feet at 6 feet from ground.
Butca frondosa		Chichra	j.		Scarce.
Berberis Aristata	•••	Sumbalu			Common.
Buxus Sempervirens Banhinia Variegata	•••	Shamshád Chikri Koliár		Box	Scarce. Leaves for fod-
Buddleia Asiatica	•••	Bhatti.			der.
C			į		
Cassia Fistula	••••	Amalte		•••	Scarce.
Casearia tomentosa Cedrela Serrata	•••	Chilla. Dráwa.			
Celastrus Spinosus		Patáki Kander	i	•••	For walking
Capparis Arbylla	•••	Karíl	1	Wild caper	sticks. Scarce.
Cedrela Tuna	•••	Tún	17	Toon	Do.
Celtis Cancasica Carissa Diffusa	•••	Batkar. Garanda.	i		
Cotoneaster Bacillaris	•••	Lúni.	i		<b>D</b>
Caesalpinia Sepiaria Cissus Carnosa (Vitis)	•••	Uri Gidar-d <b>k</b>	Ļ	•••	Prickly climber. Climber.
Crataegus Oxyacantha		Gwabudia	11	Hawthorn.	
D			1		
Dalbergia Sissu	•••	Táli	1	Shisham	Scarco.
Dodonœa Viscosa Diospyros Lotus	•••	Sannatta Amlok.			Common.
Desmodium Tiliafolium	•••	Chamkát.	1.		
Dendro Calmusstricla	•••	Báns	1	Bamboo	Not common.
E			į.		
Engenia Jumbolana Erythrina Suberosa	•••	Jáman Dauldhák.		•••	Scarce.
Erythrina Suberosa Ehretia Serrata	•••	Punna.	1		
Euphorbia Roylcana	•••	Thor	0	Cactus.	
F			-		
Flacourtia Ramontchi		Kako.	1		
Ficus Cordifolia Roxburghu	•••	Kákba <b>r.</b> Tussi Ba <b>rri.</b>	i		
, Virgata		Thagwara			Leaves for fod-
" Carica … Fraxinus Floribunda …	•••	Phagwári. Sum			der.
Ficus religiosa		Pipal		Fig	Very scarce.



CHAP. I.-GENERAL DESCRIPTION.

 $\mathbf{25}$ 

٠

•

			1		alpindi district		Chapter I, C. Fauna and Flora.
Botanical.	•		Local.		English.	Remarks.	Forest trees of the district.
G							
Grewia Oppositifolia	•••		Dháman	• •••		Leaves much prized for fod-	
•• Vestita		•••	Farri ,	•••		der. Small tree, leaves for fod-	
" Spr			Phara	•••		der. Small tree.	
Helictercs-isora	•••		Marophal Dhán		1		
Hedera Helix	•••	•••	Banbalkari	•••	lvy.		
Indigofera Heteranth Ilex Dipyrena	a 	 	Kainti Harbambar		Wild Indigo Holly	Common shrub. Near Murrco Ouly.	
J Juglans Regia	•••		Akhrot		Walnut	Scarce.	
к							
Kydia Calycina L	•••	•••	Pulla.				
Lonicera Guinguelocu M	laris		Tita-bateri		Honeysuckle.		
Mallotus Philippinens Melia Azedarach	is 		Kamíla Dhrek			Large shrub. A good dea l	
Morus Serrata Indica	•••		Karún ; Tút Sháh Tút.	•••	Mulberry.	planted in villages.	
Myrsina Africana Moringa Pterygo-Sper Mimosa Rubicaulis	•••		Kukal Vavaring. Sohanja Rál.	· 	Horse radish tree.		
N							
Nerium Odorum	•••		Ganír <b>a</b>	•••	Oleander	Common along streams. Poison- ous. Stems for pipes.	
Ö			_				
	•••	•••	Kamlai		 Olive	Soft, used in bed- stead making. Common.	
Oles Cuspidata P	•••		Kahu, Kawa		011ve	common.	
			Sufeda		Poplar, white.		
" Nigra … Ciliata …	•••		}Palach		Poplar.	1	
Phyllanthus Embilica	•••		Ambli		•••	Leaves for tan- ning. Scarce.	
· · · · · · · · · · · · · · · · · · ·	-		Bair Chir		Blue pine	Scarce. Common.	
Pistacia integerrima	•••		Kangar			Scarce. Fairly common.	
Phyllanthas Nepalensi:	5		Kalam.			Laining commons	
Pyrus Variolosa Parrotia Jacquemontia	11 <b>8</b> .		Batangi Paser.		Wild pcar.		
unica Granatum	••		Daruni, Anár Khajur, Khaji		Pomegranate. Date	Only about Mur-	
					Peach.	ree.	
, Armeniaca .	••		Aru Hári Bata.		Apricot.		

Digitized by Google

4

-

-

♦

۵

26

w

lands.

.

# CHAP. I.-GENERAL DESCRIPTION.

English. Botanical. Local. Remarks. . Q . Quercus Annulata ,, Incána... ,, Dilatata Barin Rhin ... Barungi .... .... .... •••• •••• •••• •••• Scarce. Common. Oak.  $\mathbf{R}$ Rhododendron Aıborcum Rosa Macrophylla ... Rhus Panjabensis ... Rhamnus Virgatus ... Kikri ... ... Tarni Banguláb ... Tatri. Sctapajja. Rhododendron Wild-rose ... .... .... ... Scarce. Climber. s Salix Tetrasperma .... Sageretia Brandrethiana Solonum Verbascifolium Bíns ... ... Gangher. Kála Mewa. Willow Scarce. .... ••• ... ••• т Tamarix Articulata ... Taxus Baccata ... ... Terminalia Bellerica ... Tetranthera Laurifolia... Ukáon Barmí Bahera. Maida Sak. Scarce. Scarce. •••• ••• ••• ••• ••• ... Yew .... ••• U Ulmus Wallichiána Kain ... Elm ••• ••• Scarce. ••• ••• v Vitex Negundo ... Viburnum Fætens Marwán Kúnch. For basket work. ... .... ••• •• •••

X Xanthoxylum Alatum Timbar. Z	
Xanthoxylum Alatum     Timbar.       Z     Image: Constraint of the second	
Z	
Zizyphus Jujuba Bher Indian apple. "Nummularia Bheri, jhári Julian apple. Oxyphylla Amlai, jand Julian apple.	for fod-

in Ráwalpindi have to obtain their supplies from areas specially set apart for that purpose on the hill sides of the Márgalla spur.

Dub grass is not much found. Khabbul is a good short, green grass, growing chiefly in the plains, on the boundaries of fields of good soil, and in the hills on fallow level

. . . .....

Some only of the principal varieties can be noticed here.

Grasses.

Digitized by Google

#### CHAP. I.-GENERAL DESCRIPTION.

This is probably the best grass in the district, and is to be had at all times of the year when rain has fallen. It is eaten by all kinds of cattle, sheep and goats, and is very good Fauna and Flora. for horses. Sawák is a longer grass, growing best in places where water has been lying. This ripens with the kharif harvest and in places is sown as a crop, drying up after the rains have fully ceased. It is a very good grass up to the time of ripening, after that it is little good as it completely dries up.

Barún is another long grass ripening in the kharíf harvest, sowing itself. It is said to be injurious to cattle when unripe, fairly useful afterwards. Paran is a good grass, excellent for horses and cattle, growing in cool places. Paluána is a long fine grass of a light color, ripening with the autumn harvest, chiefly found in the hills. It reaches a height of 2 or 3 feet. It is not sown, but often preserved in plots set apart on the hillside, and cut for winter use in October and November. Sarála is an autumn grass preserved in rakhs, reaches a height of 2 feet, only to be eaten green. It is found in Murree tahsil and in other hill tracts.

Babbar is an inferior fodder grass which grows much in the hills. It is little good for grazing, but is valuable for making rough ropes, and is much used by the Murree Brewery Company for making cases for beer bottles. Rs. 1-4-0 per maund is often paid for it for these purposes.

Lundar or lumbar is an inferior hill grass. Dab is a very poor grass, only eaten by cattle when nothing else can be got, it is of a bright green color. Akar is a weedy grass of very little value for grazing, but much used in making mud roofs in the hills. The natives have a proverb about this grass—"Akar ghás aur phiphre ka más kisi kam ne áta." "Akar grass and lights are of no use." There are many other varieties locally known, but these are the most common and important.

Thirty years ago or more tigers appear to have been not uncommon in the Murree hills and in the jungle near the sport. Jhelum river, but they have not been seen in the district for several years past. Reports are constantly being brought in of one having appeared and killed a cow or a goat, but the tiger always turns out to be either a leopard or a myth. Leopards and chittah are, however, frequently met with in the Murree and Kahuta hills and in the Kala Chitta range, and in the higher hills bears are also to be found. Wild pigs are common and do much damage, and porcupines exist in most parts of the district. Huriál or wild sheep are to be found in the Narrara hills and throughout the south-west of the Pindigheb tahsil, among the ravines and low hills and in the Kála Chitta range and outlying spurs, but there are none in the Murree and Kahuta hills where, however, guril (wild goat) have been occasionally seen.

Ravine deer are found in the Maira of tahsil Attock and in the south of Pindigheb, but are not common. There is not

Chapter I, C.

27

Grasses.

Wild animals and

Digitized by Google

-

#### CHAP. I.-GENERAL DESCRIPTION.

Chapter I, C.

28

Fauna and Flora. sport.

much small game to be found in the plains of the district. Hares, chikor, sisi, and black and grey partridges are to be Wild animals and council and the low hill spurs, but are not often plentiful and are seldom easy to get at, and there are pheasants and jungle fowl to be got in the neighbourhood of Murree. Of migratory birds the bustard, obúra, sandgrouse, duck, snipe, geese, coulon and quail appear in the district when "in season." Of these obára are found in the western tahsíls, sandgrouse in the western tahsils and in Gujar Khan, neither in great quantities. Duck are found on the rivers and tanks. Geese and coulon in the Soán valley, and in the Kánshi occasionally, and on the Indus. There are two good snipe jhils in the district, at Khanna and Hatti. Quail come in very large numbers in spring and autumn. Sport in the district is not good, but game would probably be much more plentiful if there were not such a large number of guns always ready to shoot it wherever it is to be found, and if netting and snaring were not such prevalent practices with the natives of the district. Owing to the establishment of something resembling a "close season" game is on the increase, but the large number of guns in the district prevents this from being a rapid process. Licenses to carry guns now always contain a proviso against the shooting of game within this close period, and the bye-laws of the Murree Municipality impose a fine upon the sale of game during these months, and these rules have no doubt had a beneficial effect.

> Hawking is a very favorite sport with most of the natives of the upper class throughout the district. In the Pindigheb tahsil the obara and hares and ducks are the favorite quarry, and in the low hills partridges and chikor. Throughout the district, however, hawks are flown at almost any game, and many of the species are great poachers. The snaring of birds is also carried on to a great extent, and many of the natives shoot game.

> The leopard trap or karakku is also still used to catch predatory animals, but not nearly so often as formerly. It is simply an enormous jin with two semi-circular iron blades toothed on one edge, so that when closed the iron teeth fit closely one into the other. It requires the force of at least two or three men to set this trap, which is then fastened by a chain to the stem of a tree. It is sprung like a jin by the pressure of the foot of the victim. Whenever a cowshed or sheep-fold is found to be infested by wolves or leopards, the owner will block up three sides of the passage with thorny hedges, leaving one side only open for the thief to approach. In this space the trap is fixed, covered with a thin layer of earth and securely fastened by its chain to the nearest tree. An animal once taken can never hope to escape.

> Fishing is to be got in the Haro, in the Jhelum and in the Soán and its tributaries. Fish have been much destroyed of late years by the most objectionable practice of

> > Digitized by Google

Fishing.

## CHAP. I.-GENERAL DESCRIPTION.

dynamiting the pools and by indiscriminate netting. The *mahasir* and the *rohu* are the commonest fish in the rivers of this district.

Snakes are not so common as in many other districts, but are not so rare as seems to have been supposed. Still on the whole, the district is wonderfully free from them. Cobras and kraits are found in the plains, and in the hills a brown viper is not uncommon, and even in the higher hills is not unfrequently found, and the writer has met with a snake in the lower hills, near Dewal, to all appearance belonging to the species known as the Russel's viper. There are also some non-venomous snakes resembling the Dhámun. Scorpions are common both in hills and plains, and other kinds of insect pests are met with here as elsewhere. White-ants are very common in parts of the district. During the past five years rewards for the destruction of wild animals and reptiles have been given as follows :--

Descriptions.	1889.	1890.	1891.	1892.	1893,	Total.
Number of snakes and wild animals killed	53	<b>5</b> 0	37	45	39	224
Amount paid as rewards from District or Municipal Funds, Rs	503	198	323	193	350	1,567

These figures of number of snakes and wild animals killed are taken from Table No. LVI of the Punjab Administration Report and for amount paid as rewards from Proceedings issued from Government, Punjab.

Chapter I, C.

29

## Fauna and Flora Reptiles.

Digitized by Google

# CHAPTER II.

## HISTORY.

## SECTION A.-PHYSICAL.

Chapter II, B.

Political. Physical changes of the district.

There are no physical changes in the configuration of the district to record, which have occurred in historical times. The rivers of the district, flowing as they do in well defined in the configuration beds, are subject to little change of course within measureable periods. The surface of the district is much less covered with forests than it once was, but this may be said of almost every district in the Province. The greatest dangers due to denudation are, however, obviated for the future by the reservation of certain considerable areas as Government forests, and the preservation of further areas from the wanton destruction of the forest growth upon them.

> The famine of 1860-61 hardly affected the Ráwalpindi district. In 1868-69 there was a great scarcity which did not here, as in many other districts, amount to a famine. The deaths which occurred during the scarcity of 1877-78 were mostly due to the immigration of worn-out and emaciated fugi-tives from Kashmír territory. There was some distress on that occasion, but little actual famine. The area protected from drought in the district is not large, amounting only to 5.36 per cent. of the total cultivated area, but famines do not appear ever to have been frequent or severe, a fact chiefly to be attributed to the regularity of the winter rains which renders the district comparatively independent of the results of the regular monsoon.

## SECTION B.-POLITICAL.

Antiquities. Taxila.

The district abounds in objects of great antiquarian interest which have been minutely examined and described by General Cunningham, from whose account the following description is abridged, with a few additions taken from a report by Mr. Delmerick.

The site of the ancient city of Taxila has been identified by General Cunningham and other authorities with the ruins near Shah-dheri, which are scattered over a wide space, extending about three miles from north to south, and two miles from east to west, just above the Margala Pass. The remains of stupas and monasteries extend for several miles further on all sides, but the actual ruins of the city are confined within the limits above-mentioned. These ruins consist of several distinct

Digitized by Google

Famine.

## CHAP. II.-HISTORY.

portions, which are called by separate names even in the present day. Beginning at south, their names are—1st, Bir, or Pher; 2nd, Hatiál; 3rd, Sir-kap-ka-kot; 4th, Kacha-kot; 5th, Bábarkhána; 6th, Sir-Sukh-ka-kot.

The most ancient part of these ruins, according to the belief of the people, is the great mound on which stands the small village of Bir, or Pher. The mound itself is 4,000 feet in length from north to south, and 2,000 feet in breadth, with a circuit of 10,800 feet, or rather more than two miles. On the west side, towards the rock-scated village of Sháh-dheri, the Bir mound has an elevation of from 15 to 25 feet above the fields close by, but as the ground continues to slope towards Sháh-dheri, the general elevation is not less than from 25 to 35 feet. On the east, towards the Tabra or Tamra nullah, it rises 40 feet above the fields, and 68 feet above the bed of the stream. The remains of the walls can be traced only in a few places both on the east and west sides; but the whole surface is covered with broken stones and fragments of bricks and pottery. Here the old coins are found in greater numbers than in any other part of the ruins, and here, also, a single man collected for General Cunningham, in about two hours, a double handful of bits of lapis lazuli, which are not to be seen elsewhere. Judging from the size of the place, it is probably the site of the inhabited part of the city in the time of Hwen Thsang.

Hatiál is a strong fortified position on the west end of a spur of the Margala range, and immediately to the north-east of the Bir mound, from which it is separated by the Tabra nullah. About half a mile from Bir the spur is divided into two nearly parallel ridges, about 1,500 feet apart, which run almost due west to the bank of the Tabra, where they are joined by a high earthen rampart. The clear space thus enclosed is not more than 2,000 feet by 1,000 feet, but the whole circuit of the defences, along the ridges and the artificial ramparts, is about 8,400 feet, or upwards of  $1\frac{1}{2}$  miles. At the east end, the two parallel ridges are joined by a stone wall, 15 feet 4 inches thick, with square towers at intervals, all of which are still in very good order. The crest of the south, or main ridge, is 291 feet above the general level of fields, but the north ridge has an elevation of only 163 feet. Between these two there is a small rocky ridge, 206 feet in height, crowned by a large bastion or tower, which the people look upon as a stupa or tope.\* There is a similar tower on the crest of the north ridge. The two ridges fall rapidly towards the west for about 1,200 feet, till they meet the general slope of the intervening ground; and these

Chapter II, B. Political. Antiquities. Taxila.

<sup>\*</sup>Stupa is the Sanscrit term for a mound or barrow, either of masonry or earth. The Pali form is  $th \dot{u} po$ , and also  $th \dot{u} pa$  or th u va in the early Aryan inscriptions from the Punjab. The term now used is  $th \dot{u} p$  for a tolerably perfect building, and  $th \dot{u} pi$  for a ruined mound. It is, therefore, much to be regretted that we should have adopted the word top which preserve neither the spelling nor the pronunciation of the original.—General Cunningham, "Ancient Geography," p. 121 n.

ゥ

7

## CHAP. II.-HISTORY.

Chapter II, B.

32

Political. Antiquities. Taxila. points are the two gateways of the fort, the one being due north of the other. The north ridge then rises again, and running to the W. S.-W. for 2,000 feet terminates in a square topped mound, 130 feet high. This part of the ridge is entirely covered with the remains of buildings, and near its east end a villager discovered some copper coins in a ruined tope.

The fortified city of Sir-kap is situated on a large level mound immediately at the north foot of Hatiál, of which it really forms a part, as its walls are joined to those of the citadel. It is half a mile in length from north to south, with a breadth of 2,000 feet at the south end, but of only 1,400 feet at the north end. The circuit of Sir-kap is 2,300 feet or upwards of 14 miles. The walls, which are built entirely of squared stone, are 14 feet 9 inches thick, with square towers of 30 feet face, separated by curtains of 140 feet. The east and north walls are straight, but the line of west wall is broken by a deep recess. There are two large gaps in each of these walls, all of which are said to be the sites of the ancient gates. One of these in the north face is undoubted, as it lies due north of the two gateways of the Hatial citadel, and due south of the three ruined mounds in the Bábar-khána. A second in the east face is equally undoubted, as parts of the walls of the gateway still remain, with portions of paved roadway leading directly up to it. A third opening in the west face, immediately opposite the last, is almost equally certain, as all the old foundations inside the city are carefully laid out at right angles due north and south. The position of Sir-kap is naturally very strong, as it is well defended on all sides by the lofty citadel of Hatial on the south, by the Tabra nullah on the west, and by the Gau nullah on the east and north sides. The entire circuit of the walls of the two places is 14,200 feet, or nearly 21 miles.

Kacha-kot, or the "mud fort," lies to the north of Sir-kap, in a strong isolated position formed by the doubling round of the Tabra nullah below the junction of the Gau nullah which together surround the place on all sides except the east. The ramparts of Kacha-kot, as the name imports, are formed entirely of earth, and rise to a height of from 30 to 50 feet above the stream. On the east side there are no traces of any defences, and inside there are no traces of any buildings. It is difficult, therefore, to say for what purpose it was intended, but as the Gau nullah runs through it, General Cunningham thinks it probable that Kacha-kot was meant as a place of safety for elephants and other cattle during a time of siege. It is 6,700 feet or upwards of 14 miles in circuit. The people usually called it Kot, and this name is also applied to Sir-kap, but when they wish to distinguish it from the latter they called it Kacha-kot.

Bábar-khána is the name of the tract of land lying between the Lundi nullah on the north, and the Tabra and Gau nullah on the south. It includes Kacha-kot, and extends about one mile on each side of it to the east and west, embracing the great

## CHAP. II.-HISTORY.

mound of Serki-Pind on the north-west, and the Gangu group of topes and other ruins on the east. In the very middle of this tract, where the Lundi and Tabra nullahs approach one another within one thousand feet, stands a lofty mound 45 feet Antiin height, called Jandiála Pind, after a small hamlet close by. To the west of the pind or mound, there is another mass of ruins of a greater breadth, but only 29 feet in height, which is evidently the remains of a large monastery. It is remarkable that the road which runs through the two gateways of the Hatial citadel, and through the north gateway of Sir-kap passes in a direct line due north between these two mounds until it meets the ruins of a large stupa on the bank of the Lundi river, 1,200 feet beyond the Jandiála Pind. This General Cunningham believes to be the famous stupa which was said to have been erected by Asoka in the third century before Christ to celebrate the gift, already alluded to, by Buddha of his head in charity.

The large fortified enclosure, called Sir-Sukh, is situated at the north-cast corner of the Bábar-khána, beyond the Lundi nullah In shape it is very nearly square, the north and south sides being each 4,500 feet in length, the west side 3,300 feet, and the east side 3,000 feet. The whole circuit, therefore, is 15,300 fect or nearly three miles. The south face, which is protected by the Lundi nullah is similar in its construction to the defences of Sir-kap. The walls are built of squared stones, smoothed on the outer face only, and are 18 feet thick, with square towers at intervals of 120 feet. The towers of this face have been very carefully built with splayed foundations, all the stones being nicely bevelled to form a convex slope. The tower at the south-east corner, which is the highest part now standing, is 10 feet above the interior ground, and 25 feet above the low ground on the bank of the stream. Towards the west end, where the stones have been removed, the south wall is not more than 2 or 3 fect in height above the interior ground. Of the cast and west faces about one-half of the walls can still be traced, but of the north face there is but little left except some mounds at the two corners. Inside there are three villages named Mirpur, Thupkia, and Pind, with a large ruined mound called Pindora, which is 600 feet square at base. At half a mile to the west there is an outer line of high earthen mounds running due north and south for upwards of 2,000 feet, when it bends to the E. N.-E. Beyond this the line is only traceable by a broad belt of broken stones, extending for 3,500 feet, when it turns to the south-east for about 1,200 feet and joins the north face of Sir-Sukh. These external lines would appear to be the remains of a large outwork which once rested its north-west angle on the Lundi nullah. The entire circuit of Sir-Sukh and its out-work is 20,300 feet, or nearly five miles.

The largest stupa among the ruins is situated on a high mound to the north of the Tabra nullah, and about half a mile to

33

## Chapter II, B.

Political. Antiquities.

## CHAP. 11.-HISTORY.

34

Chapter II, B. Political. Antiquitics. Taxila. the east of Shahpur. It is generally known as the "Chir Thúp," or the "split tope," from a broad cut having been made right through the building either by General Ventura or by some previous explorer. The cut is 20 feet broad at the west end, and 38 feet at the east end, with a depth of 32 feet. This enormous opening has utterly destroyed the appearance of the monument from the east and west sides, where it looks like two massive mounds 17 and 18 feet thick at top, with a gap of 40 feet between them. These numbers give a top diameter of 75 feet; but at 32 feet lower the circumference is 337 feet, which gives a diameter of  $107\frac{1}{3}$  feet. But as the outer casing of smoothed stones has entirely disappeared, this diameter could not have been less than 115 or 120 feet; and as the point of measurement was 20 feet above the level of the courtyard, the actual base diameter may be set down as from 120 to 125 feet or within two feet of that of the great Mánikiála tope. The loss of the outer casing has brought to light the interior construction, which was regulated by a series of walls radiating from the centre of the building. These walls are  $4\frac{1}{4}$  feet thick and  $11\frac{1}{4}$  feet apart, where visible outside of the broken surface. As the outer wall or casing would have been at least as thick as these radiating walls, we shall obtain the least possible diameter of the building at 20 feet above the ground level, by adding twice the thickness of one wall, or  $8\frac{1}{2}$  feet to the measured diameter of  $107\frac{1}{2}$  feet, which gives a minimum diameter of nearly 116 feet. But as the external wall would have been almost certainly of greater thickness than the radiating walls, we may conclude that the diameter at 20 feet above the ground was at least 120 feet, and that it may have been as much as 125 feet.

Such are the different parts of this great city, whose ruins, covering an area of six square miles, are more extensive, more interesting, and in much better preservation than those of any other ancient place in the Punjab. The great city of Sir-kap, with its citadel of Hatiál, and its detached work of Bír and Kacha-kot, has a circuit of  $4\frac{3}{4}$  miles, and the large fort of Sir-Sukh with its out-work, is of the same size, each of them being nearly as large as Sháh Jahán's imperial city of Delhi, while the number and size of the *stupas*, monasteries, and other religious buildings is even more wonderful than the great extent of the city.\*

This is taken from General Cunningham's account of this ancient town, but it must be confessed that it requires the eye of a trained expert, to detect all that is described above. To the ordinary passer-by the visible signs of this ancient Taxila are few and far between, though something may be noticed by the most casual observer. The site is now occupied by the village sites of four mauzas, Dheri-Sháhán, Ghila, Matáwa and Mohra Sháhwáli. There is a station on the North-Western Railway close

<sup>&</sup>lt;sup>\*</sup> General Cunningahm gives a minute description of all the existing ruine including 44 topes, monasteries, and monoliths.

CHAP. II.-HISTORY.

to it, known as the Kála-ka-Sarái Station, and the trains now daily steam past actually under the walls of the old city.

The great Bhallar-Tope is visible from this spot about six miles north of it. This Tope has been described by General Burnes and noticed by General Court. It stands in a most commanding position on the last spur of the long range of hills which forms the north boundary of the Haro valley. It can be seen from the high road for a length of eight miles from Kálaka-Sarái to near Wáh. It is 5½ miles to the north of Dheri-Sháhán, on the east side of the high road leading to Haripur in Hazára, and about half a mile to the north of the Haro river. It has at one time been opened by a native chief; probably the Gakhar chief of Khánpur on the Haro. At present the Bhallar-Tope is about 43 feet in height above the rock on which it stands, but as the top of the building is much dilapidated, the original height of the dome must have been considerably more. General Cunningham discovered in the neighbourhood the remains of what he believed to be two large religious establishments.

Hasan Abdál, which lies on the Grand Trunk Road, eight miles west of Kála-ka-Sarái, is probably of much more interest to the casual observer than Dheri-Sháhán. The hill of Hasan Abdál, it is said, has been celebrated since the time of Akbar for its beauty. The Hasan Abdál hill has, however, as a matter of fact, no beauty whatever. It is simply a mass of rock and shingle, bare, ugly and forbidding.

The presence of several fine springs of water made it possible to make pretty gardens in its neighbourhood, and in times past the garden of Wáh, so named from the cry of admiration, said to have been extorted by its appearance from the Emperor Akbar, was possibly once very beautiful of its kind, and it used to be one of the resting-places of the Emperors on their way to Kashmír; but it is now a tangled wilderness, exactly as described by Colonel Cracroft 25 years ago, and its condition does not reflect much credit on those to whom it was made over.

Colonel Cracroft thus describes it: "Time has left nothing but the ruins of buildings, parternes covered with grass and weeds, choked reservoirs, a jungle of trees, a scene of desolation in the midst of vegetation." It is little better now save that the bárádari has been put into tolerable repair.

To the north-west of the Hasan Abdál hill numerous springs of clear, pure limpid water gush out of the ground, and form a clear stream which flows past the east of Hasan Abdál and falls into the Wáh stream. The tank of Bába Wali or as it is now generally known Panja Sáhib, is at the foot of the Hasan Abdál hill and is filled by one of the springs above alluded to, with beautiful clear water which constantly flows through it: it is kept full of fish and is surrounded by brick temples, and is much frequented and well known. At one end of the tank, there is a rude representation of a hand in relief on a rock, from underneath

Chapter II, B.

## **Political.** Bhallar-Tope.

Hasan Abdál.

. . . .

### CHAP. II.-HISTORY.

Chapter II, B. Political. Hasan Abdál. which the water flows into the tank. The Sikhs ascribe this mark to their founder Bába Nának who (they say) summoned the spring from the top to the bottom of the hill by placing his hand on the rock in question and invoking it, and that the impression remained ever since. The fact that the hand is in relief is of course neglected in this legend. This is the story generally told by the common people in the neighbourhood, but the full legend is given in General Cunningham's account of Hasan Abdál.

Close to the Panja Sáhib tank, a little to the north of it, is the well known enclosure, containing a tomb, said to be that of one of Akbar's wives. There are two very old cypress trees growing beside the tomb, but the whole enclosure has the same decayed look which characterises the garden of Wáh. It is, however, curious and interesting, and deserves a visit.

The following is General Cunningham's account of Hasan Abdál as abridged in the last edition of the *Ráwalpindi* Gazetteer :---

"At 113 miles to the north-west of Taxila, Hwen Thsang visited the tank of the Serpent King Elapatra. It was 100 paces or about 250 feet in circuit, and its pure and limpid waters were fringed with lotus flowers of different color. Both the direction and distance of the Chinese pilgrim point to Hasan Abdál, which bears north-west 10 miles distant from Sháh-dheri by the new main road, and at least 11 miles by either of the two old roads. This agreement is fully confirmed by the presence of the famous spring of Bába-Wali or Panja Sáhib, as it is now called by the Sikhs. The shrine of the saint is situated on the peak of a lofty and precipitous hill, about one mile to the east of the town. At the northwest foot of this hill numerous springs of pure limpid water gush out of the ground, and form a clear and rapid rill which falls into the Wáh rivulet, about half a mile to the west of the town. The tank of Bába Wali or Panja Sáhib is a small square reservoir of clear water and generally full of fish. It is surrounded by small dilapidated brick temples, and on the west side the water gushes out from beneath a rock marked with a rude representation of a hand, which the Sikhs ascribe to their founder Bába Nának. The place has been briefly described by Elphinstone, Moorcroft, Burnes, and Hugel, but the legend of the spring is given by Moorcroft alone; both he and Elphinstone take Bába Wali and Hasan Abdál for one and the same person. But according to the information collected by General Cunningham, Bába Wali Kandhárí was a saint from Kandhár, whose "Ziárat" or shrine is on the top of the hill, while Hasan, surnamed Abdál, or the mad, was a Gujar, who built the Sarái which still goes by his name, and whose tomb is at the foot of the hill."

In the time of Rwen Thsang, A. D. 630, the legend of the place referred to the Naga or Serpent King of the fountain,

Digitized by GOOGLE

## CHAP. II.-HISTORY.

named Elapatra. Whenever the people wanted rain or fine weather, they proceeded to the tank in company with some Saramanas or ascetic Buddhists and snapping their fingers invoked the Naga's aid in a mild voice, and at once obtained their wishes. This is the Buddhist legend, which was probably succeeded by a Brahmanical version, and that again by a Muhammadan one, and the last in its turn has given way to the Sikh legend related by Moorcroft. According to this accurate traveller, the block of stone from which the holy spring gushes forth, is "supposed to have been sanctified by a miracle wrought there by Nának, the founder of the Sikh faith. Nának coming to the place fatigued and thirsty, thought he had a claim upon the hospitality of his brother ascetic, and invoked the spirit of Bába Wali for a cup of water. The Muhammadan saint, indignant at the presumption of an unbeliever, replied to his application by throwing a stone at him of several tons weight. Nának caught the missile in his hand and then placed it on the ground leaving the impressions of his fingers upon its hard substance. At the same time he commanded water to flow from it, and this constituted the rill here observable." It is from this story that the place has received the Sikh name of "Panja Sáhib," or the holy "handmark" of Nának. Such is the usual story of the Sikh priests but a fakir at the tomb of Hasan Abdál told General Cunningham the following curious version of the legend :-

"Janak Rája had two servants, named Moti Rám and On the occasion of a particular sacrifice the Rája Nának. appointed separate duties to each of his servants, and amongst them Moti Rám was appointed to keep the door, and Nának to remove the leaves in which the food had been wrapped. During the ceremony a dog rushed in through the door towards the Rája. Moti Rám followed the dog and broke its back with a stick, when he was severely reproved by Nának for his cruelty. Rája Janak then addressed his two servants saying, 'Moti Rám you have behaved as a Malechh, but you, Nának, as a man full of compassion.' In the Kal-jug you will both be born again; Nának in Kálu Khatri's house in Talwandi, and Moti Rám as Wali in the house of a Mughal in Kandhár. When Bába Nának was reborn, he went to Wali's house in Kandhár, and said, 'Do you remember me?' 'No,' said Wali, 'but do you open my eyes.' Then Nának opened the eyes of Wali, and he saw and remembered his former birth, and fell at the feet of his former companion. Nának then turned Wali into wind and himself into water, and they both came to the town of Haro, which is now called Hasan Abdál, where Nának placed his hand on the rock, and they resumed their shapes. But ever since then the pure water has never ceased gushing forth from the rock, and the pleasant breeze has never ceased playing about the town of Haro."

In this form of the story General Cunningham recognizes agenuine Buddhist legend, which may be almost completely Chapter II, B.

37

Political. Hasan Abdál.

<sup>7</sup> Punjab Gazetteer.

#### CHAP. II.-HISTORY.

Chapter II, B. Political. Hasan Abdál. 38

restored to its early form by substituting the name of Buddha for that of Nának, and the name of the Naga King, Elapatra, for that of Moti Rám. As to the hand-mark upon Bába Nának's stone, an explanation amusingly suggestive of Scott's Antiquary is given by Mr. Delmerick. The story told by many even devout Sikhs being among the number, is that one Kamma, a Muhammadan mason cut the mark upon the stone for his own amusement, and that on one occasion during the reign of Ranjit Singh, when a raid was made upon the village of Hasan Abdál by a body of Sikhs, all fled except one Naju, a fakir, who, in order to save himself, boldly declared that he was one of Bába Nának's fakirs. Asked how he came to know of Baba Nának, he invented the fable of the saint's miracle and appealed in proof to the hand-print on the stone. The Sikhs believed him, and set up the stone. Many highly respectable residents of the town admit that before Ranjit Singh's time there was no shrine or place of Hindu worship at Hasan Abdál.

Other antiquities.

The following account of the more interesting places of antiquity in the district is taken almost verbatim from the same sources as the description of Dheri-Shábán (Taxila) and Hasan Abdál, *i.e.*, General Cunningham's work as abridged in the Gazetteer.

Báoti Pind.

On leaving the Nágar fountain, Hwen Thsang proceeded about five miles to the south-east, to a gorge between two mountains, where there was a stupa built by Asoka, about 100 feet in height. This was the place where Sakya Buddha was said to have predicted the period when the future Maitreya Buddha should appear; besides the stupa there was a monastery which had been in ruins for a long time. The distance points to the neighbourhood of Báoti Pind, where are the ruins of a large town and of several Buddhist monuments. But the bearing is east, which it certainly should be, as a south-east direction would have carried the pilgrim far away from the hills into the open plain about half way to Kála-ka-Sarái. Báoti Pind is a small village situated on an ancient mound, or pind, on the right bank of the Báoti or Boti nullah, and at the west end of a rocky hill which stretches as far as the Haro river. In the gorge between the Báoti ridge and the Hasan Abdál ridge, there is a small hill forming three sides of a square which is usually called Langarkot, but is also known as Srikot. This was the name of the fort, which was formed by closing the open side of the hill with a strong wall. The north side is about 1,500 feet in length, and each of the other three sides about 2,000 feet, which would make the whole circuit of the place just one mile and a half. The remains of numerous buildings and tanks are traceable in the lower part of the fort, and of walls and towers along the crests of the ridge. The hill is everywhere very rocky, but on the north and east sides it is precipitous and inaccessible. The highest point of the ridge

#### CHAP. II.-HISTORY.

is at the north-east angle, which is about 300 feet above the fields. On this point there are the remains of a large *stupa*, which is visible for many miles all round.

This, however, is not the Maitreya stupa of Asoka, as a deposit excavated from its centre by General Cunningham was found to contain a gold coin of about A. D. 500 or 600, which is of very common occurrence in the Punjab and N.-W. India. The other objects were a small flat circle of gold, with a bead drop in the middle, a minute silver coin much worn, some small coloured beads, and some fragments of bone. The state of this deposit showed that it had never been disturbed, and the presence of the gold coin therefore proves that the stupa is not older than A. D. 500, and cannot be the famous stupa of Asoka. The ancient coins, however, which are found among the ruins in considerable numbers, show that the place must have been inhabited long before the time of Asoka, and the natural advantages which the site possesses in its never-failing springs of water are so great that there can be little doubt that the position must have been occupied from the very earliest time, and General Cunningham has little or no doubt as to the identification of the ruins as the site visited by Hwen Thsang, even though it is now impossible to ascertain which of the ruined stupas is the right one. The name of Báoti Pind is most probably, General Cunningham thinks, a modern one, but that of Langar-kot an old one. The people have no tradition about the place, except that the fort had belonged to Rája Sir-kap, the antagonist of Rasalu, whose name is associated with all the old cities in the Sindh-Ságar Doáb.

Badarpur is a small hamlet situated four miles to the north-east of Sháh-dheri, and three miles to the north-east of Sir-kap. Its tope is one of the three largest in the Punjab, being equalled in size only by the two great stupas of Mánikiála and Shahpur (at Sháh-dheri). It is now very much ruined, but it is still 40 feet high with a diameter of 88 feet at 18 feet above the ground. All the cut facing stones are gone, and the building is altogether so much dilapidated that its original diameter must have been upwards of 100 feet. The people are unanimous in ascribing its opening to General Ventura. This tope was not opened, as usual, by a shaft sunk from the top, or by a gallery driven from the side, but by two deep broad cuts from top to bottom of the building. In the middle of this excavation, General Ventura is said to have found a complete human skeleton, and a silver sitá-rámi or coin, with figures upon it. The deposit of the entire body, instead of a few pieces of bone from the burnt ashes, was sometimes practised by the Buddhists, but the practice was so rare that this Badarpur deposit is the first and only example that has yet been met with amongst the many hundreds of topes that have been explored.

Chapter II, B. Political. Báoti Pind.

39

Badarpur.

#### CHAP. II.-HISTORY.

The large village of Jaoli is situated in a gorge between two hills, about three-quarters of a mile to the south-east of Badarpur, and upwards of four miles to the east-north-east of Sháh-dheri. The ancient remains consist of five ruined topes and two temples, all of which have been examined but without any very valuable results.

There are three neighbouring villages of the name of Karm, which are distinguished from each other as Karmál, Karm Gújar, and Karm Párcha. The first is situated exactly one mile to the south of the Great Shahpur tope, and about 11 miles to the east-south-east of the Bir mound. The second is nearly two miles to the east of Karmál, on the old road to Ráwalpindi by the Shaldita Pass, and the last is about one mile to the north-north-east of Karm Gújar. Near the first and second of these villages there are several ruined topes and monasteries, besides some natural caves which from the vicinity of four small topes would appear to have been once occupied by Buddhist monks. All the topes have been opened by the villagers who profess to have found nothing. These remains, therefore, possess but little interest in themselves, but they are of importance as being probably connected with the history of the great King Asoka. During his stay at Takkasila, Hwen Thsang visited the stupa which the people had built over the spot where Kunál, the eldest son of Asoka, had been deprived of his eyes through the false accusation of his step-mother. The story is told at some length by Burnouf, from whom we learn how the prince's sight was afterwards restored, and the wicked stepmother duly punished.\* The position of the chief topo of Karmál tallies so exactly with the site of Kunála *stupa*, as described by Hwen Thsang, as to leave little doubt of their identity. The close agreement of the names is also curious although it is perhaps accidental. But with the two villages of Karm Gújar and Karm Párcha so close at hand, it is easy to see how the name of Kunála or Kúnala would be altered to Karmál, to make it assimilate with the other.

"With these topes of Karmál," says General Cunningham, "I close my account of the ruins which still exist around the ancient Taxila. Altogether I have traced the remains of 55 topes, 28 monasteries, and 9 temples, of which the largest are quite equal in size to any that have yet been discovered. The number of these remains that has escaped the destructive intolerance of the Muhammadans is wonderfully large. Many of them, no doubt, owe their safety to their singularly unattractive positions on the tops of steep waterless hills. The escape of others is, perhaps, due to the large size of the stones they are built with, which defied the powers of ordinary destructiveness. But, perhaps, the most active agent in their favour was the greater proximity of the ancient city, whose ruins must have furnished materials for the houses of Sháh-dheri for several centuries.

40

Chapter II, B. Political

Karmál.

<sup>\* &</sup>quot;Introduction a L' Historie de Buddhisme Indien," p. 40.

#### CHAP. II.-HISTORY,

As Sháh-dheri itself is a very large village containing 950 houses and about 5,000 inhabitants, the amount of material carried away from the old city must have been very great indeed; and to this cause chiefly I would attribute the complete disappearance of all the buildings from the nearest part of the old city on the ruined mound of Bir."

About 14 miles south of Ráwalpindi and three miles from Riwat lie the ruins of Mánikiála. The name is said to have been derived from Rája Man or Manik, who built the great stupa to the south of the village. The old town is usually said to have been called Manikpur or Maniknagar, and it is so named in most versions of the curious legend of Rasálu, which place the residence of the rakshasas, or demons, in the old city to the north of the great tope. As the capital of the rakshasas, it is sometimes also called "Bedáduagar," or the "City of Injustice." An interesting account of the legend of Rasálu has been given by Colonel Abbot.\* Many other versions are given but all agree in the main points of the story, although they differ in some of the minor details. Rasalu, son of Saliváhana Rája of Siálkot, was the enemy of the seven rakshasas who lived at Manikpur, or Udinagar, to the west of the Jhelum. Every day these *rakshasas* ate a man, the victim being drawn by lot from the people of Manikpur. One day Rasálu came to the city where he found a woman cooking her food, and alternately weeping and singing. Astonished at her strange behaviour, Rasálu addressed the woman, who replied: "I sing for joy, because my only son is to be married to-day, and I weep for grief because he has been drawn by lot as the victim of the *rakshasas*." "Weep no more, "said Rasálu "and kcep your son, for I will encounter the rakshasas." Accordingly Rasálu offers to take place of the victim and goes forth to meet the seven demons. He boldly attacks them and kills them all, except Thera, who is said to be still alive in a cavern of Gandgrah, whence his bellowings are occasionally heard by the people. This legend General Cunningham identifies with the Buddhist legend of Sakya's offering of his body to appease the hunger of seven tiger cubs. The scene of this legend is placed by Hwen Thsang 33<sup>2</sup>/<sub>3</sub> miles to the south-east of Taxila, which is the exact bearing and distance of Mánikiála from the ruined city near Sháh-dheri, and this distance is completely in accordance with the statements of the other pilgrims. Unfortunately the place is not named by any one of them, but its position is so clearly marked by their concurring bearings and distance, as to leave no doubt of its identity with Mánikiála. Here, then, we must look for the famous stupa of the "body-offering" of Buddha, which was one of the four great topes of north-west India. It is probably to be identified in the great tope successfully explored by General Court in 1834. The "Huta-murta" or body-offering" is twice

Chapter II, B. Political. Karmál.

Mánik íála.

41

## CHAP. II.-HISTORY.

Chapter II, B. Political. 42

Mánikiála.

mentioned in the inscriptions that were found covering the deposit, and there are other claims of this tope to be identified with the body-offering stupa which have been fully discussed and accepted by General Cunningham. The points of resemblance between the two legends are sufficiently striking and obvious. For the compassionate Buddha who had left his wife, Yasodhara, we have the equally compassionate Rasalu who had given up the society of his queen, Kokila. As Buddha offers his body to appease the hunger of the seven starving tiger-cubs, so Rasálu offers himself instead of the woman's only son who was destined to appease the hunger of the seven rakshasas. Lastly, the scene of both legends is laid at Mankipur or Mánikiála. Again, the Rasálu legend has come down to us in two distinct forms. In one version, which is probably the older one, the opponents of the hero are all human beings, while in the other they are all rakshasas or demons. In the first, the seven enemies are the three brother Rájas-Sir-kap, Sir-Sukh, and Amba, with their four sisters-Kapi, Kalpi, Munda and Mandeh. Sir-kap is addicted to gambling, and his stakes are human heads, which he invariably wins, until opposed by Rasálu. This addiction to human flesh connects Sir-kap and his brethren both with the tiger-cubs of the earlier Buddhist legend, and with the rakshasas of the latter one.

Accepting this view of the legend as, at least, a very probable one, the present appearance of Mánikiála with its numerous ruins of religious edifices, without any traces of either city or fort, may be easily explained by the fact that the great capital of Manikpur was the ideal creation of the fabulist to give reality to the tradition, while the topes and temples were the substantial creations of devout Buddhists. General Abbot, when he examined the ruins around the Mánikiála tope, could "not see any evidence of the existence of a city. The area occupied by submerged ruins would not have comprised a very considerable village, while the comparatively large number of wrought stones denotes some costly structure which might have occupied the entire site." After a careful examination of the site, General Cunningham came to the same conclusion that there are no traces of a large city; and believes that all the massive walls of cut-stone must have belonged to costly monasteries and other large religious edifices. The people point to the high ground immediately to the west of the great tope as the site of the Rája Man's palace, because pieces of plaster are found there only, and not in other parts of the ruins. Here it is probable that the satraps of Taxila may have taken up their residence when they came to pay their respect to the famous shrine of the "body gift" of Buddha. Here, also, there may have been a small town of about 1,500 or 2,000 houses, which extended to the northward and occupied the whole of the rising ground on which the village of Mánikiála now stands. The people are unanimous in their statements that the city was destroyed by fire ; and this belief is corroborated by the quantities of charcoal

#### CHAP. II.-HISTORY.

and ashes which are found amongst all the ruined buildings. It was further confirmed by excavations made in the great monastery to the north of General Court's tope. There is nothing, however, to indicate at what date this destruction took place. Among the ruins of Mánikiála, General Cunningham describes 15 topes and as many monusteries, which, judging by the frequent occurrence of massive stone walls in other positions, were probably not more than two-thirds of the great religions buildings of this once famous spot. The Mánikiála tope
is one of the places that strive for the honor of being the burial place of Alexander's horse Bucephalus.

At Márgalla there is an old cutting through the hill crossing the Lahore and Pesháwar road. The roadway is paved with flags of stone, while a stone slab inserted into the wall on the side contains an inscription which shows that the work was completed in 1083 A.H., corresponding with 1672 A.D., or about the time when the Emperor Aurangzeb marched to Hasan Abdál and sent his son Prince Sultán with an army against the Khattacks and other trans-Indus tribes. The pavement was no doubt a remarkable achievement in those days, but it has been completely cast into the shade by the new cutting higher up to the east by our own engineers, who have also constructed at the latter place a fine column to the memory of the late General John Nicholson and a fountain for drinking purposes, the water of which is brought in leaden pipes from a considerable distance. A tunnel in the North-Western Railway 900 feet long also pierces the hills about 100 feet to the north of the road.

Riwát, the first camping ground from Ráwalpindi on the Grand Trunk Road, towards Jhelum, owes its interest to the tomb of Sultán Sárang, the renowned Gakhar chief, which is situated there. This is not a tomb of any architectural pretension nor of much antiquity, having been built in the middle of the 16th century, after the death of Sultán Sárang, and no less than 16 sons in action during the struggles between the Emperor Hamáyún and his enemies. The tope of Mánikiála is visible from here, some three miles to the south-east.

The district of Ráwalpindi from its geographical position is associated with much of great interest in the history of India.

The armies of each successive invader from the west or north-west swept across the Chach plain, and down southwards right across the district, and this to a great extent accounts for the fact that the races inhabiting it are much mixed and that they are nearly all Musalmán. No old and archaic forms could exist in the constant turmoil in which the district has been involved until within a very few years of the present time. The names of Alexander, Mahmád of Ghazni, Bábar and "Tamurlane" or Timúr, are all closely connected with the district, and as will have been already seen from the description Chapter II, B.

Political. Mánikiála.

43

Márgalla.

Riwát.

Early history.

## CHAP. II.-HISTORY.

Chapter II. B. Political. Early history. 44

of places of antiquarian interest given above, relics of Buddhism are common and of great archeological value, and many of the legends of the great and mythical Rasálu are connected with places within this tract.

The history of the district up to the time of Alexander is only of interest to the antiquarian. General Cunningham has elaborated theories, partly from what appear to him to be similarities of names as to the original inhabitants of the district, and as these are there is so great an authority they deserve full notice.

General Cunningham holds that the Takkás were the earliest inhabitants of this part of the country after the Aryás who are supposed to have come into it about 1426 B.C. The tract between the Indus and Jhelum, known as Samma, is supposed to have been held by Anavás of the Timar race. Pesháwar and the country west of the Indus, by the Ghandharee.

The Takkás, an early Turanian race, are believed to have held the whole or the greater part of the Sind-Ságar Doáb. From this tribe General Cunningham, with some probability, derives the name of Taxilla, or Takshasila, which, at the time of Alexander, was a large and wealthy city, the most populous between the Indus and Hydaspes (Jhelum) and is identified beyond a doubt with the ruins of Shah-dheri or Dhrai-Shahan, a few miles to the north of the Márgalla Pass in the district of Ráwalpindi. So far, General Cunningham's theory as to the early population of the district seems reasonable enough; but he goes on to assert his belief that already, before the time of Alexander, the Takkás had been ousted from the neighbourhood of Taxila by the Awans. This theory he builds upon the scanty foundation existing in the similarity of the name Awan or "Anuwán," as he would read it, with that of Amanda, the district in which, according to Pliny, the town of Taxila was situated. The traditions of the Awans are so strikingly contradictory of this theory, as to deprive it of much, if not all, the weight with which the authority of General Cunningham would invest it.\*

The Takkás or Taksháh Seythians probably overran the northern portion of India, somewhere about 600 B.C. They probably became incorporated with the tribes of the country and turned Buddhist, which religion they professed at the time of Alexander's invasion. Nanda, King of the Prásu, was of this race, this is about the time of the foundation of Gaznipur by the Bhatti Zadávas.

About 500 B.C. Darius conquered Western India. In 331 B.C. came Alexander's invasion. At this time Abisares ruled the country, north of the Ráwalpindi district, and Porus ruled that east of the Jhelum river. Taxiles ruled the tract lying between the Indus and the Jhelum.

<sup>\*</sup> See para, 73 of the Jhelum Settlement Report.

#### CHAP. II.-HISTORY.

At this time Taxila would appear to have formed, nominally at any rate, part of the kingdom of Magadha. For 50 years after Alexander's visit, the people of Taxila are said to have rebelled against Bindusara, King of Magadha.\* Their subjugation was effected by the famous Asoka, who resided at Taxila as Viceroy of the Punjab during his father's life-time. From the reign of Asoka, the Buddhist Emperor of Upper India, we may suppose Buddhism to have taken root in the Northern Punjab, but Taxila itself again fades from history until A.D. 400, when it was visited as a place of peculiar sanctity by the Chinese Buddhist pilgrim Fa Ilian. By Fa Hian Taxila is mentioned under the name of Chusha-shi-le, or the "severed head," and he adds that " Buddha bestowed his head in alms at this place, hence they gave this name to the country." The allusion apparently is to the word "Takshasira" or the "severed head," the usual name by which Taxila was known to the Buddhists of India. In A.D. 630, and again in A.D. 643, Taxila was visited by the most famous of the Chinese pilgrims, Hwen Thsang. He describes the city as above  $1\frac{2}{3}$  miles in circuit. The royal family was extinct and the Province a dependency of Kashmir. The land, irrigated by numbers of springs and water-courses, was famous for its fertility. The monasteries were numerous, but mostly in ruins. The stupa of King Asoka, built on the spot where Buddha in a former existence had made an alms gift of his head or, as some said, of one thousand heads in as many previous existences, was situated two miles to the north of the city. Thus during the Buddhist period, Taxila was celebrated as the legendary scene of one of Buddha's most meritorious acts of alms-giving, the bestowal of his head in charity. The origin of the legend General Cunningham attributes to the ancient name of Takshasila, which, by a very slight alteration, becomes Takshasira, or the "severed head." That the name is not derived from the fable is rendered probable by the preservation of the ancient name and spelling by the Greeks. It must not, however, be forgetten that Alexander's invasion preceded Asoka's reign by little more than 50 years, and though the derivation of the name of Taxila from the charitable act of Buddha is only mentioned by Fa Hian in A.D. 400, yet it is possible that the same belief was current during or even before the reign of Asoka. Buddhism, according to some authorities, dates back as far as the middle of the sixth century B.C. (Elphinstone's "History of Iudia," p. 120, 5th Ed.) The relics of Buddhism in the Ráwal-pindi district are not confined to Taxila. Hasan Abdál, Mánikiála, and many other places are intimately connected with Buddhist legends, and contain ruins of Buddhistic buildings. Mánikiála especially is a place of great interest, as the legendary scene of Buddha's gift of his body to appease the hunger of seven tiger cubs. Further allusion to this legend is

Chapter II, B. Political. Early history.

<sup>\*</sup> The edicts of Asoka are dated about the middle of the third century, B. C.

#### CHAP. II.-HISTORY.

fails, and a long period of darkness swallows up the years that intervened before the Muhammadan invasions and the com-

made above.\* The period of Hwen Thsang's visits to India, Chapter II, B. however, was one of the decay of Buddhism. The Brahman Political. revival, to which India owes its present form of Hinduism, had Early history. already set in, in the early years of the fifth century,† and must have been at its height in the days of Hwen Thsang. From this time the light afforded by the records of the Chinese pilgrims

The Ghakkars.

mencement of real history. From the point where the traditions of antiquity give place to the more authentic records of the historian, the history of the district becomes that of the Ghakkar tribe, who, brought into a prominent position at the time of the early Muhammadan invasions, maintained their rule over Ráwalpindi and parts of the Hazára and Jhelum districts, more or less independent of the sovereign powers at Delhi and Agra, until annihilated at the beginning of the present century by the Sikhs. General Cunningham, rightly or wrongly identifies the Ghakkars with the subjects of Abisares, mentioned by Alexander's historians as being king of the hilly country to the north and north-east, *i.e.*, Murree and Kahuta of Taxila, called, as he gathers from the Mahabhárata and the Puránas, Abhisara. He supposes the Greek historians by a not uncommon confusion to have given to the king the name of his kingdom. ‡ According to the account given by themselves, the Ghakkars are of Persian origin, descendants from Sultán Kaid, son of Gohar, or Kaigohar, a native of Kayan in Ispahán. This Sultán Kaid is said to have invaded and conquered Thibet and Badakhshán, and to have there established a dynasty which ruled for seven or, as others say, ten generations. They then advanced upon Kashmir, § and overcoming all opposition, established themselves there during several generations. || At last an insurrection drove the reigning prince, named Rustam, from the throne. He perished, but his son, Kabil Shah, escaped and took refuge with Nasír-ud-dín Sabaktagin, who was then reigning in Kabul, 787 A.D.¶ Kabil left a son, Ghakkar Shah, who having with the remnant of his tribe accompanied Mahmúd of Ghazni on one of his invasions of India, obtained leave to settle beyond the Indus. Such is the story told by the Ghakkars of their origin and entry into It is, however, full of inconsistencies. the country. It is

§ Their leader into Kashmir was Sultán Kab. Griffin's "Punjab Chiefs," p. 574.

|| The actual number is variously given as 17 and 13 ¶ Griffin, ib.

Digitized by Google

<sup>•</sup> Cunningham's "Arch. Rep," 1863-64, p. 115, alluding to the legend of the "thousand heads," General Cunningham adds: "The present name of the district is " Chach Hazára, which I take to be only a corruption of " Shirsha-

sahasra, or the "thousand heads." † Elphinstone's "History of India," p. 1222 (5th ed.) "He (Fa Hian) found Buddhism flourishing in the tract between China and India, but declining in the Punjab, and languishing in the last stage of decay in the countries on the Ganges und the Jumna." ‡ "Arch. Rep." 1863-64, p. 22 ff.

#### CHAP. II.-HISTORY.

certain that they overran Kashmir in very early days, and traces of them are still to be found to the north and west of that country, but there is no proof whatever that they founded a dynasty there. The names attributed to their chiefs are in many instances Muhammadan, and this fact gives an air of great improbability to their story ; for the Ghakkars, according to Ferishta and other Muhammadan historians, were not converted until the 13th century.\* Nor are there any traces of an early Muhammadan dynasty in Kashmir, which was converted, or, if the Ghakkar traditions be true, re-converted, to the creed of Islám in 1327, during the reign of Shams-ud-dín. Ferishta indeed declares that prior to their couversion in the 13th century the Ghakkars were more savages without a religion at all, addicted to infanticide and polyandry in its grossest forms. The same author also speaks of the Ghakkars as already settled in the Punjab in A.D. 682. He says that about that time they formed an alliance with the Afghans against the Raja of Lahore. Again the account of their entry into India in the train of Mahmúd of Ghazni is strangely contradicted by the fact that in 1008 this same Mahmud was nearly defeated in a battle with the Hindu confederation by the impetuosity of an attack made upon his camp by a force of 30,000 Ghakkars. The Ghakkar legends, therefore, are probably to be rejected as fabulous, and it is not unlikely that, as General Cunningham supposes they have been located in the Punjub hills from the times prior to Alexander's invasion. There is nothing at any rate to contradict this supposition, though certainly the reasons upon which the learned author's theory is traced are somewhat abstruse. That they occupied a somewhat important position in the second century of our era is probable ; for there are reasons for supposing that Rája Húdi the great enemy and afterwards heir of Rasálu, Rája of Siálkot, and hero of so many Punjab traditions, was a Ghakkar. He certainly was not of Aryan birth.†

The first event of authentic history peculiarly connected with this district is the battle already alluded to between Mahmúd Shah and the Hindu army under Pirthwi Rája, in A.D. 1008, in which the Ghakkars so prominently distinguished themselves. This battle, which decided the fate of India, is said to have been fought on the plain of Chach, near Hazro and Attock on the Indus. It ended in the total defeat of the Rájpút confederacy, and India lay at the mercy of the Muhammadan invaders. The Ghakkars, however, appear to have remained quietly in possession of their lands, including the greater part of this district, and are noxt heard of in 1205, when they took opportunity from certain reverses sustained by

Chapter II, B. Political. The Ghakkars.

<sup>•</sup> They are now Shias, and this fact is quoted as a proof of their Persian origin.

<sup>†</sup> Elphinstone's "History of India" (ed. 5), p. 329. General Cunningham's "Arch. Rep," 1863-64, p. 1.

## CHAP. II.- HISTORY.

Chapter II, B. Political. The Ghakkars.

 $\mathbf{48}$ 

Shaháb-ud-dín Ghori in Kharizm, to rise in open revolt against the paramount power. They ravaged the country as far as Lahore itself, and occupied the whole Northern Punjab. But Sháhab-ud-dín entering India quickly restored order ; he defeated the Ghakkars after an obstinate battle, the fortune of which was only turned in his favor by the opportune arrival of reinforcements from Delhi under his deputy, Kutub-ud-dín, who had remained faithful in spite of his master's reverses. \* The Ghakkars having once given way, the slaughter was prodigious. Shaháb-ud-dín pursued them to their mountain homes, and took the opportunity of forcing them to embrace the Muhammadan religion, which, as Elphinstone remarkst " was the easier done, as they had very little notion of any other." As, however, Sháhab-ud-dín returning westwards after the restoration of order in India, was encamped on the banks of the Indus, his tent being left open towards the river for the sake of coolness, a band of Ghakkars "swam the river at midnight to the spot where the king's tent was pitched, and, entering unopposed, despatched him with numerous wounds,"1 and thus avenged the wrongs of India upon its conqueror.

A little more than a century later we read again of the Ghakkars, who during the reign of Muhammad Tughlak at Delhi, in A. D. 1340, took the opportunity offered by revolts in Bengal and an invasion of Mughals and Afghans from the north, to ravage the Punjab as soon as the Mughals turned their backs. They even occupied Lahore, § and (in the words of Elphinstone) "completed the ruin of the Province." About this time Boja Khan, a younger scion of the family, rebelled against the reigning chief, and set up an independent chief-ship at Rohtás, in the Jhelum district. The Bojiál clan, which derives its name from him, still inhabits the neighbourhood of Rohtás and Domeli. The subsequent history of the tribe is given in the words of Mr. Griffin in his Punjab Chiefs.

Rája Jahán Dád Khau, present head of the Khanpur Gakhars of Khanpur, traverses this account of the origin of his clan. He states that the account of the Gakhars quoted by Cunningham from Ferishta does not apply at all to them, but was really an ac-count of a tribe called Khokar, not Gakhar. These Khokars occupied a tract in the Salt Range, where the Gakhars never were. These Khokars practised polyandry, but the Gakhars never did. Rája Jahán Dad is also clear that Gakhar should be written thus and not Ghakhar as Cunningham writes it; Ferishta has it Ghakar which, it is said, is simply a mistake for Khokar. It is also stated that it was the Khokars who were defeated by Shaháb-ud-dín Ghori, and a band of whom afterwards murdered that chief, and this is the account given in H. M. Elliot's Biographical ز

<sup>Tráikh-i-Alfi. Elliot's "Muhammadan Historians," 58, p. 1.
† "History of India" (ed. 5), p. 367.
‡ Elphinstone's "History of India" (5th ed.).</sup> 

<sup>§ 1</sup>b., p. 406. || 1b., p. 557 f.

#### CHAP. II.-HISTORY.

Index, in which he says that the assassination was accomplished "by some Khokars," page 301. In the "Tabakat Akbari," by Wazir Nizám-ud-dín Ahmad, Nerari, written in 1623, and quoted by Ferishta, who wrote in 1637, the events quoted above are clearly stated to have occurred to the Khokar tribe. This is also supported by the account given in the Tabakat-i-Násiri, published in 1864 by Captain Lee.

As to their origin, it is stated that they descended from Ijaab Jord, a Persian king, and were driven out on his defeat and death and went to China, where Ferozshah, their leader, took service with his followers as a sort of guard to the Emperor. Thence they went to Thibet, and in the beginning of the 7th century they became Musalmáns. Later they came to India with Mahmúd of Ghazni. Kaigohar was the leader who came with Mahmúd of Ghazni, and from whom the name of Gakhar is derived; Malik Khad and his son Gula came again in the middle of the 15th century, conquered a part of the country north of the Jhelum and founded Guliana in the Gujar Khan tahsil. After this period the history of the clan is fairly well known. The present heads of the Gakhar clan are indignant at having been confused with the Khokars.

The invasion of Timúr or Tamerlane, took place during History subsequent the chiefship of Gul Muhammad, who died in 1403 A. D. His to Timúr's invasion. two immediate successors were not men of any note; but Jastar Khan, brother of Pír Khan, is often mentioned in Muhammadan history as a brave and successful general, he overran Kashmír and took prisoner Allah Shah, king of that country. Then, uniting with Malik Toghan, a Turki general, he seized Jullundur and marched towards Delhi. At Ludhiana he was attacked by the king's troops and defeated, on the 8th October 1442, and retired to Ráwalpindi, from whence he made attacks alternately on Lahore and Jummoo, the Rája of which latter place, Rai Bhím, he defeated and killed, till 1453, when he died. Tatar Khan's rule was of short duration, for his nephew, Hati Khan, rebelled against him, captured and put him to death. His two sons were minors, and the Janjuah chief, Darwesh Khan, took the opportunity of recovering much of the country which the Ghakkars had taken from his tribe. Hati Khan opposed him, but was defeated and compelled to fly to Basal, while his cousins Sárang Khan and Adam Khan, escaped to Dangalli, where the Janjuah army followed them. Hati Khan now collected his tribe, and attacking the Janjuahs on their march, routed them with great slaughter. Bábar Shah invaded India during the chiefship of Hati Khan, and in the Emperor's interesting autobiography is a notice of his contest with the Ghakkar chief. He marched against Pharwála, the capital of the Ghakkars, strongly situated in the hills, and captured it after a gallant resistance, Hati Khan making his escape from one gate of the town as the troops of Bábar entered by another. Sultán Sárang was now of age, and finding that he could not oust his cousin by force of arms, he procured his death by

Chapter II; B. Political. The Ghakkars.

## CHAP. II.-HISTORY.

Chapter II, B.

50

Political. History subsequent to Timúr's invasion.

poison, and assumed the chiefship in 1525. He and his brother made their submission to Bábar, and Adam Khan, with a Ghakkar force, attended him to Delhi, and for this service the Timúr's Pothiár (Putwár) country was confirmed to them by the Emperor. In 1541 Sher Shah having driven the Emperor Humáyún from India, built the famous fort of Rohtás, where he placed a garrison of 12,000 men under his general, Khowás Khan, to hinder the exile's return. Sárang Khan, remembering the generous way in which he had been treated by Bábar Shah, espoused the quarrel of his son, and kept the Rohtás garrison in a perpetual state of dispute, driving off convoys and wasting the country around the fort. On the death of Sher Shah in 1545, his son, Salim Shah, determined to punish the Ghakkars, and moved against them in force. Sárang Khan sued for peace, but all terms were refused, and his son Kamál Khan, sent to the imperial camp as an envoy, was thrown into chains. For two years, in the course of which Sultán Sárang and sixteen of his family fell in action, the Ghakkars fought with varying success, and in 1550, Prince Kamran, brother of Humáyún, with whom he was at feud and by whom he had just been expelled from Kábul, took refuge among them. The fort of Pharwála was often won and lost during these years of incessant war, but however many troops were sent against them, the Ghakkars brave and united, held their own, and Salim Shah found it impossible to subdue them. In 1553, Prince Kamran, who had again taken up arms against his brother, and who had been defeated near the Khaibar, fled to India, and took refuge at the court of Delhi. Salím Shah did not receive him with any favour, and the Prince then returned northward to his former host Adam Khan, who had succeeded his brother Sárang Khan. This chief stained the Ghakkar reputation for hospitality, and gave up his guest to Humáyún, who put out his eyes, and two years later re-entered Delhi in triumph, attended by the Ghakkar chief, who was richly rewarded for his treachery.

Mughal period and Sikh conquest.

Sultán Sarang had left two sons, Kamál Khan and Alawal Khan, and with the wife of the latter Laskar Khan, son of Adam Khan, fell in love, and in order to obtain her put her husband to death. Kamál Khan was at Delhi when he heard the news of his brother's murder, and he complained to the Emperor Akbar, who had succeeded Humáyún in 1556, and obtained a grant of half the territory of Adam Khan. This chief would not yield, and Kamál Khan attacked him, took him prisoner and hung him to satisfy his revenge. Kamál Khan did not long enjoy his triumph, and died in 1559. The Ghakkar country now fell into a state of anarchy, and remained so for some years, till the Emperor divided it between the rival chiefs. To Jalál Khan, grandson of Adam Khan, he gave Dangalli, with 454 villages; to Mubárik Khan, son of Kamál Khan, Pharwála, with 333 villages; Akbarabad, with 242 villages, he assigned to Shaikh Ganga, one of Adam Khan's younger sons; and Ráwalpindi to Said Khan, the third son 1

د

#### CHAP. II.-HISTORY.

of Sárang Khan. Mubárik Khan died the year after this arrangement, and his son did not long survive him. Shádmán Khan was an imbecile, and Pharwála was granted by the **Political** Emperor to Jalál Khan. This chief was a great warrior and <sup>Mughal period</sup> fought as an Imperial general in Kohát, Bannu and Yusaf-zai, where he died at a great age in 1611. His son and grandson successively held rule, the latter dying in 1670. Allahdád Khan was, like Shádmán Khan, of weak intellect, but had a clever wife, who carried on affairs with spirit and success, till her son Dulu Murád Khan grew up and assumed the chiefship. He was renowned for his liberality, and on this account was named "Lakhi" Dulu Khan. He died in 1726. Then succeeded Muazzam Khan, who ruled 13 years, and Sultán Mukarrab Khan, the last independent Ghakkar chief. In his days the Ghakkar power was greater than it had perhaps ever been before. He defeated the Yusafzai Afghans and Jang Kuli Khan of Khattak, and captured Gujrát, overrunning the Chib country as far north as Bhimber. He joined Ahmad Shah on his several Indian expeditions, and was treated by him with the greatest consideration, being confirmed in the possession of his large territories which extended from the Chenáb to the Indus. At length, in 1765, Sirdár Gujar Singh, Bhangi, the powerful Sikh chief, marched from Lahore, with a large force, against him. Mukarrab Khan fought a battle outside the walls of Gujrát, but was defeated and compelled to retire across the Jhelum, giving up his possessions in the Jech Doab. His power being thus broken, the rival chiefs of his own tribe declared against him, and Himmat Khan, of Domeli, took him prisoner by treachery and put him to death, himself assuming the headship of the tribe. The two elder sons of Mukarrab Khan took Pharwála, the two younger Dangalli ; but they quarrelled among themselves, and Sirdar Gujar Singh seized everything, with the exception of Pharwála, which was divided among the brothers. Sadullah Khan and Nazar Ali Khan died without male issue, and Mansúr Khan and Shádmán Khan succeeded to their shares, which they held till 1818, when Anand Singh Thepuria, grandson of the famous Milka Singh of Rawalpindi, seized their whole estates and reduced them to absolute poverty, though the family was, in 1826, allowed some proprietary rights in Pharwála.

During Sikh days there is no history of the Ghakkars to record. They were ground down by the exactions of men like Budh Singh, Sindhánwália, and Rája Guláb Singh of Jummoo, the latter of whom threw Shádmán Khan and Mudhat Khan, second son of Mansúr Khan, into prison, where they miscrably perished. Karamdád Khan, son of Rája Hyát Ullah Khan, is now the head of the Pharwala family, and the first among the Ghakkars of the Ráwalpindi district.

In the days of Akbar this district formed part of the Sirkár or district of Sindh-Ságar, including the whole Sindh-Ságar Doáb. The mahals or parganahs forming part of this enormous

Chapter II, B.

51

Political. Mughal period and

Mughal divisions.

>

**)** 

#### CHAP. II.-HISTORY.

Chapter II, B. Political. Mughal divisions.

tract, which can be identified as belonging in whole or in part to this district are :- Attak Banaras, Awán (including parts of Jhelum and Shahpur), Niláb, Pharwála (Pharhalah), Dangalli (Dangarri), and Akbarabad Terkhery (Takhtpuri).

The revenue paid by these maháls as recorded in the "Ain Akbari," amounted in round numbers to  $4\frac{1}{2}$  lakhs of rupees. It is impossible, however, to determine the boundaries of the maháls; and much of the territory included in them, particularly in those of Pharwála and Dangalli, must have been as a matter of fact only nominally subject at any time to the Empire, for we know that the Ghakkars held almost uncontrolled sway between the Jhelum river and the Márgalla Pass, and westwards as far as the Khairi Múrat hills. Within these boundaries they were always supreme, and sometimes extended far beyond them. During their rule the eastern portion of the district was divided into three parganahs, Dangalli, Pharwála and Ráwalpindi, subdivided into tappahs mainly corresponding with the *ilakás* of the Sikh period.

The Sikh rule.

Returning to the Sikhs, it has already been seen how Gujar Singh, Bhangi, conquered Mukarrab Khan in 1765. This chief made his head-quarters at Gujrát, but his power extended almost to Ráwalpindi, and it was to him that the first subjugation of the warlike tribes of Ráwalpindi and the Salt Range is to be attributed. Ghakkar, Janjuah and Awán alike gave way before him. In these conquests, and notably in the siege of the famous fort of Rohtás held by the Ghakkars, he was assisted by Sirdár Charrat Singh, Sukarchakia. He was succeeded, upon his death in 1788, by his son Sáhib Singh, who fell before Ranjít Singh in 1810.

Ráwalpindi itself was occupied shortly after the fall of Mukarrab Khan, by another Sikh Sirdár, Milka Singh Thopuria, so-called from the village of Thepur founded by him in the Lahore district. He occupied territory also in Gujrát and Gujránwála, and thence marched northwards upon Ráwalpindi. It was then an insignificant place, but Milka Singh, perceiving how admirably the place was situated, fixed his head-quarters there, building new houses and in some measure fortifying the town. In spite of Afghan inroads, and the resistance of the Ghakkars, he soon conquered a tract of country round Ráwalpindi worth three lakhs of rupees a year, and even the tribes of Hazára had respect for his name and power. He died in 1804, and his estates were confirmed by Ranjit Singh to his son Jiún Singh. In 1814, however, on the death of Jiún Singh, Ranjít Singh seized the whole estates in Ráwalpindi and the district passed under the administration of the central power at Lahore.

The Murree hills retained their independence for some time longer. Milka Singh claimed, it is true, allegiance from the hill Ghakkar chiefs, and granted them jágirs of 107 hill villages. But the recipients hardly acknowledged the gift, which was more

## CHAP. II.-HISTORY.

nominal than real. The mountaineers did not really submit to the Sikh rule until the present century was well begun. The famous Sirdár Hari Singh, Ranjít Singh's Governor of Hazára, twice invaded the hills between 1820 and 1830, and on the second occasion effected their subjugation. In 1831 the Murree hills were granted in jágír to Guláb Singh of Kashmír, who ruled them with a rod of iron. It is said that whenever the villagers were recusant, he used to let loose a regiment of Dográs upon them, and reward them by a poll rate for every hillman slain, at first of a rupee, then of eight, and finally of four annas. By these means the population was decimated, and the prosperity of the tract received a severe check. The extension of Sikh rule to the western portion of the district, including the Chitta Pahár, the Makhad and Khairi-Múrat hills, was still later than to the Murree hills, nor was the Sikh system introduced in its completeness even up to the day when the British Government took over the country.

The history of the country, from time immemorial overrun by hordes of invaders, from the Greeks to the Afgháns, and a prey to intestino warfare, has not failed to leave its traces upon the character of the population. The temporary desolation, the plundered houses and deserted homesteads were all things of the hour, and are now forgotten; but their mark is to be discovered in the restless and in constant character of the population, and in the party spirit, the blood feuds and bitter enmities, which survive to the present day. These are worst in the western portion of the district, where for centuries no strong Government had existed capable of curbing the passions of the people. In no part of the Province is violent crime more prevalent than in Ráwalpindi. Murder by poison or open violence, and cattle-poisoning are events of common occurrence, and the investigation of these and like offences occupy no inconsiderable portion of the time of the district officers.

In 1849, with the remainder of the Sikh territory, the district passed under British rule. The tranquillity which followed was broken in 1853 by an attempted outbreak led by Nádir Khan, a Ghakkar of Mándla, who joined a conspiracy which was formed in favor of a pretended son of Ranjít Singh Prince Pahora Singh. He had been murdered some years before at Attock, but the conspirators declared him to have escaped, and personified him by a Hindú medicant. The rising might have been serious, but was promptly quelled by the district authorities. Nádir Khan was captured, tried for rebellion, convicted and hanged.

The following account of the events of 1857 is taken from the "Punjab Mutiny Report":---

"Mr. Thornton, the Commissioner, was at the head-quarters of this district at the commencement of the outbreak. He states that as soon as the news from the North-Western Provinces got abroad amongst the people, some of the well-disposed

Chapter II, B. Political. The Sikh rule.

53

British rule.

The Mutiny.

,

#### CHAP. II.-HISTORY.

Chapter II, B. Political. The Mutiny. came and expressed to him their unfeigned sorrow at the prospect of the certain extinction of our rule! They considered the struggle a hopeless one for our nation. Hindustáni emissaries cagerly fostered this idea amongst the country-folk, assuring them that the King of Delhi had sent directions to his loyal subjects to send all the English down the Indus without husting them, and that the deportation of the Hindustánís from the Punjab, which was going on, was simply a fulfilment by the English of the commands of the same potentate, who had forbidden the English to keep his subjects any longer up here, as he required their services at his capital !

"These idle tales found credence among the simple population of the Murree hills. They also had imaginary wrongs; they longed to renew their old intestine feuds, and retaliate on our countrymen also for the wrongs they thought we had done them. Rumours reached the Deputy Commissioner, Captain Cracroft, and the other authorities during May and June, of an uneasiness amongst some of the neighbouring tribes. It was affirmed that a dua-i-khair, or solemn compact, had been effected, that the object was an attack upon our power, from what quarter or on what place did not appear. Such information could not be slighted. The chief of several tribes were called to Murree, and told that their presence there would be of use to us, as affording a ready means of communication between Government and their several clans, should the active services of these be needed. In reality, these men were hostages; but, to prevent their thinking so, a small allowance of Rs. 8 per mensem was made to them by the authorities. As time wore on this allowance excited the jealousy of other tribes, whose representatives considered themselves neglected by not sharing in it. Other compacts were formed, and other plots hatched, which culmianted on the night of the 2nd September, when the station of Murree was attacked by 300 men. The fidelity of one of Lady Lawrence's personal attendants, himself an influential man of one of the tribes which had risen, and the sagacity of the local officers, were the means under God of saving Murree. Lieutenant Battye, Assistant Commissioner, was informed on the 1st idem by Hákim Khan, the individual above alluded to, that the place was to be attacked that night-he could not say by what force or from what quarter. The ladies of whom a large number were then in Murree, were immediately concentrated, the police and the detachment of European invalids were called out, the civil and military officers held a consultation, and despatched urgent requests for help to Mr. Thornton at Ráwalpindi and Major Becher at Hazára. A cordon of sentries was drawn round the station, composed of Europeans and the police force under Lieutenant Bracken, and strong pickets were posted at three places which were considered the most vulnerable. The enemy came at the dead of night, expecting no foe, looking only for butchery and spoil. They were briskly opposed by Captain Robinson and his party, and soon

#### CHAP. II.-HISTORY.

retired, leaving one corpse on the field. One of our men was wounded : he afterwards died. This skirmish constituted the whole of the fighting, but two bodies of the enemy of 100 men each, held two neighbouring heights during the whole of the 2nd September, and, as there was no knowing how far the confederacy had spread, the station of Murree could not be weakened by sending men to drive them away. On the evening of 3rd the Commissioner arrived with a reinforcement from below; supplies of food, which he had providently ordered to be bought in Ráwalpindi and sent up, began to arrive; the country was scoured, rebellious villages were burnt, their cattle harried and their men seized. Twenty-seven men were punished, of whom 15 suffered death. The smoke of the eleven villages which were destroyed was seen afar by a party of Kharrals which was coming on to renew the attack ; while the white and unscathed houses of Murree showed plainly that no burning had occurred there. The rebel force slunk off disheartened, and their tribe professed deep loyalty; but it was known to be second in ill-feeling only to the Dhúnds who made the attack.

"On Mr. Thornton's pressing solicitation, Major Becher had despatched from Abbottabad his company of the Satti tribe, numbering 40 men; this had joined Mr. Thornton. But on the receipt of more urgent letters, Major Becher sent, under the command of Captain Harding, accompanied by Captain Davies, nearly the whole of his force, leaving himself only 87 men, of whom all but 12 were recruits. The force was pushed across a most difficult country full of morasses and defiles. The Kharráls laid an ambush to cut it off but Providence saved it. The road on which the trap was laid became impassible from the rains. The force turned off, and not till it had passed the spot did it learn the greatness of the peril from which it had been delivered. It returned to Hazára by Ráwalpindi, leaving Murree on the 14th. After the repulse of the Dhúnds it was found that the conspiracy affected many more clans and a much wider extent of country than had been suspected. It reached far into llazára and nearly down to Ráwalpindi, and, excepting the Kharrál insurrection in Mooltan, was by far the most extensive rebellion that has occurred in the Punjab during the year. Treachery was added to violence. Two Hindustani native doctors in Government employ, educated at Government institutions, and then practising in Murree, were found guilty of being sharers in the plot. They were both executed. There seems no doubt that the hillmen reckoned much on the support and directions they were to receive from their Hindustáni friends in the station and several of the domestic servants were seized and punished for complicity: several also fled from justice and escaped punishment. Two of the ringleaders in the raid are still free through the connivance of their countrymen.

"On the frontier, beyond the district of Ráwalpindi, are the homes of the wild and disorderly tribes of Sitána and

Chapter II, B. Political. The Mutiny.

#### CHAP. II.-HISTORY.

Chapter II, C. Administration. The Mutiny.

56

Mangaltána. They are Muhammadans, keep a fanatic Hindustáni-Muhammadan army, and are in communication with the Muhammadan Nawabs of the North-Western Provinces and Bengal through this army. They were sources of much anxiety to Captain Cracroft, the Deputy Commissioner. The state of feeling in Kashmír was unknown. The Mahárája had given no intimation, at that early period, of the line of policy he meant to pursue; there was a large force of Hindustáni troops in the Pesháwar district, one of which, the 55th Native Infantry, had mutinied on the 21st May. To guard against dangers from Kashmír and Pesháwar, it was found needful to organize a force of upwards of 1,500 policemen and  $d\hat{u}k$ -runners; this force was disposed down the rivers Jhelum and Indus. A movable column was composed of detachments from Her Majesty's 24th Foot and Captain Miller's Police Battalion to restrain the men of the country.

"The fort of Attock commands a very important ferry of the Indus, and Mr. McNabb, Assistant Commissioner, was deputed to occupy it, in order to superintend the provisioning of it for troops, which were constantly crossing the river, and to protect the ferry from attack. He performed this duty with great diligence and ability, until he was removed to act as Deputy Commissioner of Jhelum on Major Brown's promotion to the Commissionership of Leiah. Mr. McNabb was succeeded by Lieutenant Shortt, who was also deputed to follow up the Jhelum mutineers in July, and displayed much vigour in this excursion. In the district there were two regiments of Irregular Cavalry, the 58th Native Infantry and a wing of the 14th Native Infantry, a regiment of Gurkhas, and a native troop of horse artillery. This was a brigade powerful enough to give just cause for alarm; the Chief Commissioner, therefore, who was present at Ráwalpindi, determined to disarm the Native Infantry. This was done on the 7th July, but the men did not lay down their arms for upwards of an hour after they had been ordered to do so. Even after the disarming, the men of the 14th continued so insolent and insubordinate that they were all confined in the Central Jail. The Gurkhas remained perfectly staunch throughout, and did excellent service before Delhi. Other operations in this district were the despatch of reinforcements to Murree with Mr. Thornton, and the mission of a party to act against the mutineers of the 9th Irregular Cavalry.'

#### SECTION C.-ADMINISTRATION.

Probably no district in the Province has undergone greater Administr a t i o n to English development since annexation than that of Ráwalpindi. prior rule.

Writing in 1864, Colonel Cracroft says in his final report :-

" In former years, the high roads were universally unsafe. Passing through the limits of different tribes, travellers and caravans had to satisfy the rapacity of each by paying blackmail, or they had to submit to be plundered, outraged, and

Digitized by Google

-\$

#### CHAP. II.-HISTORY.

ill-treated, happy sometimes to escape with life. This was particularly the case in the western part of the district. It is not many years ago, that even under this order-loving rule, crimes were perpetrated of a nature to curdle the blood and to make one despair of achieving success. Let two or three examples suffice."

The sub-division of Pindigheb is noted for the violence of The ders. the passions of the men, and the fierce blood feuds, whih from time immemorial have rendered the region a scene of violence and bloodshed. In a village called Jandál, situated in the tract called Bálágheb, or Uppergheb, and inhabited by Ghebás calling themselves Rewals of Mughal descent, a case occurred of a young woman, a widow, the daughter of the principal man of the place, called Mahmúd, wishing to marry a person, Shah Nawáz, who belonged to the faction opposed to her father. She had lost her husband two or three years before, and according to the custom of the country was considered the property of her deceased husband's brother, a boy only eight years of age. She formed a fatal attachment to Shah Nawaz, and had several clandestine meetings with him, but the thing was kept secret; not so secret unhappily, but that the father began to entertain suspicions. One afternoon not long before dusk, Mahmúd asked his daughter casually, whether she had had any intercourse with Shah Nawáz. She replied that she wished to marry him. Nothing more was said at the time. When night set in, Mahmúd collected his followers, struck off his daughter's head and threw her body into the street. Proceeding to the "Hujra," or assembly room, of Shah Nawáz, he surrounded it, six persons were sleeping, and some cattle tethered in the house. One of the sleepers was a barber entirely unconnected with the parties. He had come to the village that evening on business. There were only two openings to the Hujra. One was a door of ordinary dimensions in front, and the other a small window in rear. Piling thorns and wood to both apertures, Mahmúd and his followers set fire to them. The whole place was soon in flames. The unhappy inmates could not escape. Two of them attempted to unroof the house, and succeeded in getting. out, but on reaching the ground they were instantly cut down. The perpetrators of this monstrous crime escaped, and took refuge with the Afridis of Boree and Jana Khor, sometimes shifting their quarters to Sitána, from which places they continued for many years, as out-laws, to commit depredations in our territories. Their property was confiscated by the State, and made over in compensation to Fatteh Khan, the present lambardár, one of the only survivors. It is scarcely credible, but a fact, that when Major Becher, Deputy Commissioner of Hazára, in order to put an end to the continual anxiety, trouble and loss of property occasioned by these outlaws, gave them service in regiments engaged during the mutinies, and subsequently condoned their offence, allowing

#### Chapter II, C.

#### Administration. Administration prior to English

The Jandál murlers.

#### CHAP. II.-HISTORY.

Chapter II, C.

Administration. ders.

them to return to their homes, Fatteh Khan wished to restore to some of them their proprietary rights. So light in the estimation of these wild people is human life held. Apart The Jandal mur from the murder of his own relatives, Fatteh Khan doubtless considered the act praiseworthy, and the feeling is shared by the whole population.

> It must be stated in justice to the Ghebás, that with the exception of a proneness to settle their disputes in a good hand-to-hand fight with swords and clubs, and a determination to take the life of man or woman in cases of adultery, and of failure to fulfil the custom of the tribe in regard to matrimony, as above instanced, they are addicted to no other crime; theft and robbery by them is unknown.

Cases of murder

Far different from them are the Khattars, bordering on of merchants in the the Indus and inhabiting that wild solitary tract lying south "Chitta Pahér." of Attock. They are at heart robbers, and delight in nothing more than deeds of blood. .

> So near to foreign territory that they could laugh at justice, and readily escape its grasp, they were formerly at any time ready to plunge into crime, and are now deterred only because by our frontier arrangements under the management of the Commissioner and Superintendent of Pesháwar, and his able Deputy Commissioner, they are no longer able to take refuge with the Khattaks and Afrídís. A strong special constabulary was at one time organized, and is now largely reduced; heavy fines were imposed, and police were posted at the expense of the tract.

> On one occasion a trader had given offence to the Khattars by exaction of payment of a debt. Having some business at Attock, he started with his mule, and reached a solitary spot where he was seized upon, plundered and killed. His head, hands, and feet were cut off, and placed in the mule's bags. The mule turned homewards carrying the remains of the deceased to his relatives.

> Five Khatris were travelling from Attock to Domel, and had to pass through the Khoora, a dell in the Chitta Pahir. It used to be a wild, lonely place, a fit spot for any dark deed. It is now traversed by the Attock and Makhad road and patrolled by police. Here they were set upon, massacred, and mutilated, their legs and arms cut off, and their bodies thrown about without much attempt at concealment. This case occurred in 1855 A.D. No clue whatever was obtained to the perpetrators of the crime.

In Chach, crimes of violence were also frequent. Both in State of crime in Unach, crimes of violence were also frequent. Loon in Chach, and other this region and in Khatur, the kidnapping of traders occasion-parts of this district. ally occurred. The mosques were filled with Tálibulilm or socalled scholars, living on charity and ready for any kind of mischief. Since the expulsion of this class and the levy of fines, crime has become less frequent though not extinct. In

#### CHAP. II.-HISTORY.

former years gaug robberies or dacoities with murder and Chapter II, C. wounding were of frequent occurrence.

In the rest of the district, murders on account of the State of arms State of crime in unfaithfulness of women, burglaries and thefts unattended with Chach and other aggravating circumstances, affrays with and without homicide, parts of this district. may be said to form the staple of crime.

As to the Hindús, they are very much like the Hindu The Hindu trad-trading population all over the Province, and are not ordinarily Khatri of Jandál. addicted to crime. When criminally disposed, they prey on the community by extortion and usury, fraud, and perjury, rather than by deeds of violence.

One class of Hindús, however, does deserve mention. They are the trading class, or Khatris of Jandál. If on the one hand the Khattar be fierce and blood thirsty, the Khatri of Jandál is courageous, persevering, and, although living day to day with a knife at his throat, is as defiant as if he were backed by force, far outweighing that of the Khattars and Khattaks and Afrídís together.

One feature in the constitution of society, as it exists at The spirit of facpresent chiefly in the western portion, participated in by Hindu part of the district. and Muhammadan alike, is the spirit of faction. The whole of Pindigheb is divided into two parties, into the politics of which the people of neighbouring tracts zealously enter. This spirit tinges all the transactions of life, and renders investigations into rights and judicial cases generally very difficult and lengthy. It is hoped that this description of the population will not be considered lengthy or superfluous. Everything in the administration of a district depends on a comprehension of native society; and far from considering what I have written too much, I regret that want of space does not admit of my entering into more detail.

Since these words were written communications have been vastly improved, many new roads have been made and 164 communications. miles of rail-road have been constructed in the district. The main line runs through Gujar Khan, Ráwalpindi and Attock, the branch line to Khushálgarh, through Fatehjang and Pindigheb. The Indus has been bridged at Attock. The district has become in the main peaceable and orderly, although many of the tribes have by no means lost all their old fierce and lawless characteristics. The cultivated area had increased from 820,003 to 1,225,998 acres in 1885 and the revenue has increased from Rs. 7,31,778 to Rs. 9,77,033. The cultivated area in 1893 amounted to 1,307,351 acres.

The following is a list of Deputy Commissioners who Deputy Commis-have held charge of the district since annexation, as far as sioners of the dis-trict. records are available :---

It will be seen that the average term of office is 5 months 14 days and that no Deputy Commissioner has held charge of the district since 1868 for more than two years and four months.

Development of

Digitized by Google

y

-

# 60

# CHAP. II.-HISTORY.

Administration. Operations and its conclusion, thirteen different Deputy Com-beputy Commis. missioners held charge of the district.

Names.	From	То
Colonal C. H. Hall		
Colonel C. H. Hall Mr. R. T. Burney, officiating		6th October 1868.
Major H B Urmster		1st December ,,
Major H. B. Urmston		20th February 1870.
Mr. J. Frizelle, officiating	21st February 1870	14th March
Malor H. B. Ursuston		30th June
Mr. J. Frizelle, officiating Major R. G. G. Shortt, officiating Mr. J. Frizelle, officiating	lst July ,,	2nd December
Major R. G. G. Shortt, officiating	3rd December ,,	12th March 1871.
	1 1246 Manah 1971	8th June
Major H. B. Urmston	Oth Tune	6th October 1873.
Captain B. P. Nisbet, officiating	7th October 1979	6th November ,,
	7th November 1873	13th April 1874.
Mr. H. E. Perkins, officiating	1 1 (th Amail 1074	Lith Sontamban 1975
	14th April 1874	14th September 1875.
Colonel J. M. Crinne	0.0.1 11 1 10.000	24th February 1876.
	25th February 1876	3rd November "
Colonel J. M. Crippe	4th November ,,	19th December ,,
Lientenant C F Magan and the	20th December "	23rd September 1877.
Colonel J. M. Crippe	24th September 1877	11th November "
Colonel J. M. Cripps Licutenant C. F. Massy, officiating Colonel J. M. Cripps Mr. G. Knox	12th November ,,	20th December ,,
Cantain H Waad . m	21st December ,,	8th August 1878.
Captain H. Wood, officiating	9th August 1878	10th November "
Mr. G. Knox	11th November ,,	21st November ,,
" T. O. Wilkinson, officiating	22nd ,, .,	23rd April 1879.
	24th April 1879	174h Tunn
Captain C. F. Massy, officiating	18th June	31st July ,,
	1 at Anonat	17th September 1880.
,, C. P. Bird, officiating	18th September 1880	17th October
. G. Knor	18th October 1880	
. C. P. Bird. officiating	22nd Tanuary 1891	
Lieutenant-Colonel I W U	22nd January 1881	13th Februay ,,
Jounstone	141. 17.1	0011 4 11
Mr. C. P. Bird, officiating	14th February "	20th April ,,
Major R. T. M. Lang	21st April ,,	29th ,, ,,
Mr. T. T. Trourand	30th ,, ,,	29th September "
C P Bird officiating	30th September,,	30th October ,,
Major B T M Law	31st October	30th November ,,
My I A F Million	Ist December	19th December "
Main D. M. M. Miller, officiating	20th December ,,	16th January 1882.
Major R. T. M. Lang Mr. T. T. Troward, officiating , C. P. Bird, officiating Major R. T. M. Lang Mr. J. A. E. Miller, officiating Mr. J. A. E. Millor, officiating Mr. J. A. E. Millor, officiating	17th January 1882	17th July
Mr J. A. E. Miller, officiating	18th July	17th September "
	18th September ,,	6th July 1883.
	7th July 1883	7th November ,,
Mr. H. Lawrence, officiating	8th November	11th April 1884.
, H. Lawrence, officiating		19th November ,
	12th April 1884 20th November	
R. Clarke	20th November ,,	and Tuno
Colonel R P Ni-Luc a r	2nd February 1885	3rd June ,,
JIF. O. O. Thorburn	4th June ,,	26th November " 2nd March 1886.
Colonel R. P. Nishet C I F	27th November "	
	3rd March 1886	25th April ,,
Colonel R. P. Nisbet, C.I.E.	26th April ,,	26th July ,,
Mr. J. W. Gardiner	27th July ,	31st October ,,
A Merodith of the	1st November	7th June 1888.
,, A. Meredith, officiating	8th June 1888	15th November
, S. S. Thorburn	16th November 1888	20th February 1890.
M. F. D. Stane, officiating	21st February 1890	19th June ,,
	19th Juno	9th August
., D. Beckett	10th Angust	20th October 1891.
,, C. E. F. Bunbury, officiating		16th November ,
" H. B. Beckett	17th November 1891	15th Octoler 1892.
W.C. Rononf official	16th Ostober 1891	
Lieut. C. P. Thompson, officiation	16th October 1892	lst November
Lieut. C. P. Thompson, officiating Mr. H. B. Beckett	2nd November	15th January 1893.
	16th January 1893	9th September ,,
Mr. H. B. Beckett	10th September ,,	17th October "
	18th October ", …	Up to date.

# **Rawa**lpindi District ]

# CHAPTER III.

# THE PEOPLE.

# SECTION A.-STATISTICAL.

The population of the Ráwalpindi district is essentially Chapter III, A. rural. There are no towns with as many as 10,000 in-habitants, except Ráwalpindi city, and not many large villages. Throughout the eastern portion of the district the houses of population the agriculturists are scattered about over the cultivated area, and every "village" is formed of a large number of small hamlets, consisting of from one to fifty houses, and locally known as *dhoks*. This is particularly the case in the hilly parts of the district, in which clusters of even a dozen huts are rarely met with ; each family having its own set of buildings, dwelling-house, cattle sheds, &c., in the midst of its own fields.

In the western part of the district the case is different. and this is partly due to the greater wildness of the tract, the lawlessness of the people in past times, requiring the inhabitants to build their houses close to each other for the sake of mutual protection and also partly to the fact that there is not the same advantage to be gained from separation that there is in the more easterly parts, where the houses are distributed with the view of readily and easily obtaining a supply of manure for the fields adjoining them. In the hot dry tracts of the west there is not the same benefit to be got from placing manure on the fields, and there is not the same supply of cattle to provide it.

These dhoks are found all over Murree, Kahuta, Gujar Khan, and the greater part of the Ráwalpindi tahsíl. They are never seen in Pindigheb or in Attock, and only occasionally in Fatehjang.

The following table, extracted from the Census Report Statistics of popuof 1881 and 1891, gives statistics on the subject of the distri-lation. bution of population. .....

	1881.	1891.
Percentage of total population who live in villages Formales Formales	89·60 87·92	89·04 86·63
Cremales	91.63	91·87
Average rar population per village	449	470
Average total population per village and town	498	526
Number of villages per 100 square miles	34	33
Average distance from village to village, in miles	1.84	1.88
Total population	169	176
Rural population	151	157
Density of population per Caltizated area [ Total population	541	434
square mile of Cultivated area ( population	485	387
Density of population per square mile of Tota area Cultivated area Culturable area Total population population Total population Total population population Total population Total population population Total population population Total population population Total population population Total population population Total population population Total population Total population	433	360
Culturable area ¿ Rural population	388	821
Number of resident families per occupied [ Villages	1.23	1.41
house (Towns	1.54	1.25
Villages	8·19	6.04
Number of persons per occupied house { Villages Towns	6 <sup>.</sup> 79	5.60
Villages	5.12	4.29
Number of persons per resident family { Villages Towns	4.40	4.47

Statistical. Distribution of

#### CHAP III.-THE PEOPLE.

Chapter III, A.

62

Statistical.

Migration lation.

The population of the district is not migratory in character, but owing to the large cantonments within its bounds and the length of railway line, there is always a certain and fluctuating population of coolies and laborers of all kinds and birth-place of popu- of military followers, and persons of a similar description. At the time the census of 1881 was taken the circumstances of the district were somewhat abnormal, and Mr. Steedman, then Settlement Officer, wrote on this point as follows :---

> "I have already alluded to the extraordinary demand for labor which work on the Punjab Northern State Railway and the transport arrangements in connection with the Kábul campaign had created at the time of the census; and consequently we find that, with the exception of Pesháwar and Kohát, where precisely similar circumstances had produced an even greater demand, Ráwalpindi takes from every district in the list. The immigration is to the emigration as 349 to 100, yet 93 per cent. of the village population and 96 per cent. of the village females, are born in the district; while of the town of population only 52 per cent. of the persons and 44 per cent. of the males are indigenous. The fact is that, apart from the actual work in progress at the time of the census, the construction of the railway and the temporary fixing of its terminus, workshops, and head-quarters at Ráwalpindi attracted an enormous foreign population, the number of souls in the town of Pindi itself having risen from 28,586 to 52,975 since 1868. Moreover, a series of bad seasons had driven numbers of herdsmen with their cattle into the Murree hills in search of pasture. The large proportion of males among the immigrants shows how generally temporary the immigration is, and how never reciprocal. The figures for emigration are curious. The only districts to which emigrants have gone from Pindi in any numbers are Jhelum, Pesháwar, Hazára and Kohát: that is to say, there is no emigration across the Salt Range. I have already pointed out that the Trans-Jhelum tract is hardly a part of India; and its people are so distinct in habits and race from the people of the plains that they decline to settle among the latter. The large immigration from the North-Western Provinces is due to the cantonments and movements of troops. That from Kashmir largely consists of famine-stricken fugitives attracted by the demand for labor. The immigrants from Afghánistán are chiefly Hazára coolies employed on the new railway, where was assembled a motley crew of Kashmírís, Hazárás, Patháns, Western Panjábis, Musalmán Jats from the Rechna Doáb, and Purbiás from Oudh and the North-Western Provinces, almost exclusively males." These remarks refer to the census of 1881.

> The total number of residents shown as having been born out of the district in 1881 was 91,768, of whom 67,514 were males and 24,254 females. The number of persons born in the district, but living in other parts of the Punjab, was shown as 26,305, of whom 17,248 were males and 9,057 females. The

# Rawalpindi District.]

# CHAP III.-THE PEOPLE.

63

figures given below show the general distribution of the Chapter III, A. population by birth-place:--

									·
		PROPOR	RTION P	BB mill	e of Bi	SIDENT	POPUL	ATION.	Ł
Born in	Rura	l popul	atio <b>n.</b>	Urban	n popula	ation.	Total	popula	tion.
	Males.	Females.	Persons.	Males.	Females.	Persons.	Males.	Females.	Persons.
The district The province India Asia	906 969 996 1,000	960 988 999 1,000	932 977 998 1,000	439 724 950 958	653 829 982 985	517 762 961 968	850 939 991 995	935 975 998 999	888 954 993 996

The following figures show the population of the dis- Increase and detrict as it stood at the enumerations of 1855, 1868, 1881 and crease of population. 1891:-

		Census.	Persons.	Males.	Females.	Density per square mile.
Actuals	{	1855 1868 1881 1891	820,512	302,786 384,286 449,287 478,457	250,964 326,970 371,225 408,737	114 146 169 176
Percentages	{	1868 on 1855 1881 on 1868 1891 on 1881	115 <sup>.</sup> 4	126·9 116·9 106·5	130·3 113·5 110·1	128 116 176

The figures given for 1855 are probably not very trustworthy, but it is quite certain that a very large increase of population has taken place since that date, due to the greatly increased security and prosperity of the tract, and to the gain by immigration consequent on the Kábul War, and the construction of the North-Western Railway.

The increase has been far greater in urban than in rural population, the increase since 1868 being 44 per hundred in the one case, and 15 per hundred in the other. Between 1881 and 1891 the urban population increased by 14 per cent. and the rural by 7 per cent.

Statistical. Migration and birth-place of popu-

birth-place of population.

# 64

#### CHAP III.-THE PEOPLE.

For each tahsil the increase since 1868 is shown by the

Chapter III, A. Statistical.

following figures :-

Increase and decrease of population.

			To	TAL POPULATI	on.	Percentage of popula-
Тане	31 L.		1868.	1881.	1891.	tion of 1891 on that of 1868.
Ráwalpindi			175,302	211,275	243,141	139
Attock	•••		109,797	138,752	<b>1</b> 41,06 <b>3</b>	128
Kahuta			82,469	87,210	92,372	112
Murree	•••		31,869	39,198	45,772	143
Pindigheb	•••		86,736	103,581	99,350	115
Gujar Khan			126,126	133,396	152,455	121
Fatehjang	•••	•••	94,775	107,100	113,041	119
	Total		707,070	820,512	887,194	125

Mr. Steedman wrote as follows on this part of the subject in his Census Report of the district in 1881 :-

"In discussing the increase in population of each tahsil the first requirement is a standard to measure that increase and to indicate whether it is normal or not. One gauge is the average rate of increase for the district, and another is in the case of each tahsil the ratio between the percentages of increase of males and females. Where the percentage increase of females is higher than that of males, we may suspect that for some reason or other some corresponding number of the males has temporarily emigrated, and where the male percentage of increase is above the female it will probably be found that a male immigration has set in. Where a population of a given tract has not been subjected to the influence of emigration or immigration the percentages of the increase in males and females should agree, or only differ infinitesimally.

"In the Ráwalpindi, Attock and Murree tahsils the percen-

	Percen	atage of	increase.	Excess of male per-
	Total.	Male.	Female.	centage over female.
Ráwalpindi Attock	18 26	22 32	13 19	9 13
Murree	20	23	17	6

tages of the increases in total population, males and females, are shown in tabular form in the margin. The increase in the population of all three tahsils is high. The excess in the two first tahsils is due chiefly

to the influx of able-bodied men from every quarter in quest

>

Digitized by GOOGLE

### Rawalpindi District.

#### CHAP. III.-THE PEOPLE.

of employment. At the time the census was taken, there were very large bodies of daily laborers employed on Railway works in both tahsils. The largest number was in the Attock taheil, engaged on heavy cattings beyond Háji Sháh and near the Haro bridge. Hence we find the male percentage so much higher than the female percentage of increase in this tahsil. crease of population. The laborers were a motley crew, Kashmírís, Hazárás, Patháns, Western Punjab Muhammadans, Jats from the Rechna Doáb, and Hindústánís from Oudh and the North-West Provinces. Most of these had left their women behind.

"In Murree the cause of the influx of strangers was different. The census was taken in February. The rains of 1880 were a failure in the greater portion of the Ráwalpindi and Kahuta tahsils, and almost entirely in Gujar Khan. This deficiency was followed by, I fancy, the driest cold weather the district ever experienced. There was hardly a drop of rain from September until the end of February, after the census had been taken. Consequently all the cattle had been driven up into the Murree hills for grazing. With each village drove a few able-bodied zamindárs went, leaving their women and children at home. I was in camp in Southern Kahuta and across Gujar Khan during the end of February and the beginning of March, and everywhere I heard the same tale: 'Half the cattle have died of hunger, the other half have been taken to the hills.' In fact so large a number of strangers had penetrated into the hills by the 18th February, that special measures had to be taken for their enumeration.

"In Gujar Khan only is there a considerable excess in the female percentage of increase over the male. This tahsil had suffered most from drought, and of all has least waste and grazing land. It lost, therefore, proportionately more of its inhabitants. Most had gone to the hills with cattle, but not a few had wandered north into Ráwalpindi and Attock in search of labor. In Pindigheb and Fatehjang the male and female percentages of increase are nearly equal. Both these tahsils had better harvests than Gujar Khan. Some parts of Fatehjang were very bad, but along the Sohána and elsewhere the crops were good. The rabi crops in Pindigheb were the best in the district, taking them all round. In Attack and Ráwalpindi the abnormal increase in population is due chiefly to a foreign and temporary element. In Fatehjang, Pindigheb and Murree population has increased rapidly, as there has been and is greater room for expansion than in the other tahsils. Kahuta, with the exception of barren hills, and Gujar Khan, are very nearly fully cultivated, and possess but little room for an increase in the agricultural population. In neither is there any urban population."

Table No. XI shows the total number of births and deaths registered in the district for the five years from 1881 to 1885.

Chapter III, A. Statistical. Increase and de-

65

Births and deaths.

# **66**

# Chapter III, A. The distribution of the total deaths from fever for these

Statistical.							
Births and deaths.			1889.	1890.	1891.	1892.	1893.
	Males Females Fersons	•••	17 15 32	16 14 30	$17 \\ 15 \\ 32$	18 17 35	16 14 30

five years over the twelve months of the year is shown in Tables Nos. XIA and XIB. The annual birth-rates per mille, calculated on the population of 1891, are given in margin.

The figures below show the annual death-rates per mille since 1889 calculated on the population of the year.

CHAP. III.-THE PEOPLE.

	 1	ī			1
	1889.	1890.	1891.	1892.	1893
	ļ				
Males	 19	21	15	22	14
<b>Females</b>	 18	18	14	20	12
Persons	 37	39	29	42	26

, though it is yearly improving; but the figures always fall short of the facts, and the fluctuations probably correspond, allowing for a regular increase due to improved registration failed alocal with the

fairly, closely with the actual fluctuations in the births and deaths. The historical retrospect which forms the first part of Chapter III of the Census Report of 1881, and especially the annual chronicle from 1849 to 1881, which will be found at page 56 of that report, throw some light on the fluctuations. Such further details as to birth and death-rates in individual towns as are available will be found in Table No. XLIV, and under the headings of the several towns in Chapter VI.

Age, sex and civil condition.

The figures for age, sex and civil condition are given in great detail in Tables IV to VII of the Census Report of 1881. Table VII attached to this report gives the numbers of the sexes by religions. The limitation to be placed on age statistics have been very fully discussed in Chapter VII of the Census Report, and it is not necessary to go over this ground here.

The following figures show the distribution by age of every 10,000 of population according to the figures of the census of 1881 and 1891:-

					1881.					
		0-1	1-2	2-3	3-4	4-5	0-5	5-10	10-15	15-20
Persons Males Females	  	268 250 290	147 139 157	250 229 276	315 294 342	360 345 378	1,340 1,257 1,443	1,518 1,4%6 1,557	1,126 1,178 1,063	832 821 846
		20 - 25	25 - 30	30 - 35	35-40	40-45	45-50	50-55	5560	Over 60
Persons Males Females	    	873 860 888	860 870 848	922 947 892	504 527 477	606 596 617	309 313 303	416 427 403	141 147 134	552 571 529

1 1 1

# Rawalpindi District.]

# CHAP. III.-THE PEOPLE.

1891.

67

i-19	Statis	tica	1.
	Age, sex condition.	and	civil

Chapter III, A

	Under one year.	One year.	Two years.	Three years.	Four years.	Total 0-4	5-9	10-14	15-19	
Persons Males Females	  362 344 385	273 257 290	322 306 342	839 329 351	331 320 343	1,627 1,556 1,711	1,486 1,488 1,484	964 1,019 898	1,039 906 1,089	с
	20-24	25-29	30-34	35-39	40-44	45-49	50-54	65-59	60 & over	
Persons Males Females	  879 856 872	996 991 1,011	700 728 696	694 682 688	322 345 331	428 431 422	$174 \\ 166 \\ 162$	312 319 303	363 380 343	

On the subject of the relation of the number of males to the number of females Mr. Steedman, Settlement Officer, wrote:-

"In the total population of the district there are 55 men to 45 women in every hundred souls; classified according to religion, the variations are more marked. While in every hundred of the Muhammadans we find 54 men to 46 women, in the case of Christians the ratio is 76 to 24, and of Hindús 61 to 39. There are 58 Sikh males to 42 females, and the same ratio prevails among Jains and Saráogís.

"The proportion of males to females is now somewhat larger than it was found to be in 1868, and this is probably due to the presence of a large body of foreign males in the district attracted by the demand for labor of the last year. Compared with the provincial ratio (45.52), the divergence is extremely small. It is only in the case of Hindús that the male ratio is noticeably high. It is now higher (61) than it was (58) in 1868 in this district. I am not able to give any explanation on the point. Infanticide is, as far as I know so to speak, unknown in the district. Perhaps the resultant ratio may have been effected by the presence of a number of down-country Hindús working as coolies on the railway and in other miscellaneous employments, but this is a more conjecture, and in any case the effect would be but slight. Some weight is given to this view by the fact that the number of Hindu males is much higher in the Rawalpindi and Attock tahsils in proportion to the females than in any other, Murree excepted ; and in Murree the Hindu population is inconsiderable. The ratio between Muhammadan males and females is remarkably steady through all the tahsils of the district. The highest male ratio is 56 in Attock, the lowest 50 in Gujar Khan, and the district ratio is 54 in the 100 souls. I give below the district ratios per 10,000 :---

		Hindús.	Sikhs.	Jains, &c.	Muhamma- dans.	Christians.
Males Females	···:	 6,089 3,911	5,825 4,175	5,760 4,240	5,381 4,619	7,596 2,404

### CHAP. III.-THE PEOPLE.

# Chapter III. A.

68

Statistical. Age, sex and civil condition.

"In discussing the returns of the 1868 census, the large proportion of children excited some attention. The proportion was so much larger than those obtaining in European selected countries that doubts were thrown on the accuracy of the returns by some, while others maintained that the custom of early marriages prevalent in India, coupled with the fact that almost every woman married, was a sufficient reason for the excess. The results of this census clearly indicate that almost every woman who arrives at puberty (19 out of 20) is married, that of males who reach the age of fifteen, three out of four are married, and also that there are certainly more children in India than in European countries. According to the returns children under fifteen in this district are 40 per cent. of the total population, which does not really differ from the results of 1868 census."

The number of males among every 10,000 of both sexes is shown below. The decrease at each successive enumeration is almost certainly due to greater accuracy of enumeration. In the census of 1881 and 1891 the number of females per 1,000 males in the earlier years of life was found to be as given below. The figures for civil condition are given in Table No. X, which shows the actual number of single, married and widowed for each sex in each religion, and also the distribution by civil condition of the total number of each sex in each age-period.

		Populs	tion.			Villages.	Тоwnв.	Total.
					1855			5,468
All religions	•••			•••	{ 1868			5,403
					1881	5,373	5,360	5,476
Hindús	•••	•••			1881	5,850	6,446	6,089
Sikhs	· • •		•••		1881	5,669	7,052	5,825
Jains	•••		•••		1881			5,760
Musalmáns					1881	5,328	6,168	5,381
Christians					1881		7,676	7,596
All religions					, 1891	5,247	6,581	5,393
Hindús	•••	•••		•••	1891	5,379	6,361	5,829
Sikhs			•••		1891	5,319	7,327	5,706
Jains	•••	•••	•••		1891	7,000	5,493	5,563
Musalmán <b>s</b>	•••			. •	1891	5,236	6,456	5,309
Christians		•••			1891	7,429	8,164	8,156

ł

# Rawalpindi District. ]

# CHAP. III.-THE PEOPLE.

69

Year of lif	e.		Ali reli- gious.	Hindús.	Sikhe	Musal.   máns.	Chapter III, A. Statistical. Age, sex and civil condition.
0-1 for 1881			960	923		959	condition.
1-2 " " …			935	875		927	
2-3 " " …			996	858		1,012	
3-4 " " …			961				
4-5 " " …			605	•••		•••	
Under, 1 year for 1891			962	953	989	964	•
1 ,, ,, ,,			954	930	967	955	
2 years "			959	973	919	955	
3 ,, ,, ,,	••• •	!	911	971	791	908	
4 ,, ,, ,,			916	857	875	921	
0-4 ,, ,, .,			940	936	902	940	
Table No. XII	show	s the			insane, and le	blind' pers in	Infirmities.
Infirmity.	Males.	Females.	the dis	strict	in each r ions per	eligion.	
Insane Blind	4 17	3 18	of eitl	her se	x for e	ach of	

Blind ... ... 17 18 of entries sex for each of Deaf and dumb .... 14 12 these infirmities are shown Leprous .... 5 3 in the margin. Tables Nos. Census Report for 1891 give further details of the age and caste of the infirm. The figures call for no general remarks.

		1881.		1891.			
	DETAIL8.	Males.	Females.	Persons.	Males.	Females.	Persons.
RACES OF	European and Ameri- cans.	2,771	817	8,588	5,571	1,126	6,697
CHRISTIAN POPULA- TION.	Earasians Native Christians	59 73	65 37	124 110	95 129	99 85	194 214
	Total Christians	2,903	919	8,822	5,795	1,310	7,105
LANGUAGE	English Other European lan- guages.	2,632 35	836 15	3,468 50	5,655 10	1,22 <b>2</b> 15	6,877 25
, l	Total European languages.	2,667	851	3,518	5,665	1,237	6,902
BIRTH-	British Isles Other European coun- tries.	2,343 23	482 9	2,825 32	<b>4,9</b> 49 57	475 12	5,424 69
	Total European countries.	2,366	491	2,857	5,006	487	5,493

# Infirmities.

Digitized by Google

#### CHAP. III.-THE PEOPLE.

Chapter III, B. Beligions. European and Eurasian population. But the figures for the races of Christians, which are discussed in Part VII of Chapter IV of the Census Report of 1881 are very untrustworthy; and it is certain that many who were really Eurasians returned themselves as Europeans. The figures for European birth-place are also incomplete, as many Euro-

peans made entries, probably names of villages and the like, which, though they were almost certainly English, could not be identified, and were therefore classed as "doubtful and unspecified." The number of troops stationed in the district is given in Chapter VC and the distribution of European and Eurasian Christians by tahsils is shown in Table No. VII.

#### SECTION B.-RELIGIONS.

Statistics and local The rural population of the district is mainly Musalmán. distribution of religions. The urban population which is of little importance, compared to the rural, as the total number is small, is more equally divided. According to the Census Report of 1891, 91 per cent. of the rural population are Musalmáns. The immense majority of these are Sunnís. A few of the Gakhars are Shiás but not many; Hindús are chiefly Brahmans or Baniás.

> The following table shows the distribution by religions of every 10,000 of the rural, urban and total population of the district:—

	Reli	igion.	Rural population	. Urban population.	Total population.
Hindu Sikh Jain Musalmi Christia		· · · · · · · · · ·	 573 280  9,146 1	3,911 544 87 4,728 724	939 310 10 8,661 80

The religions of the principal castes are given in Table No. IX and will also be noticed when each table comes under discussion.

Christian Missions.

There is a thriving American Presbyterian Mission in Ráwalpindi, an account of which is quoted here from a note kindly supplied by the Manager of the Mission Schools :--

SOME NOTES ON THE MISSION WORK IN RAWALPINDI.

The American Presbyterian Mission at Ráwalpindi was established in the spring of the year 1856. In the spring of 1892, by a mutual arrangement between the mission bodies in this

### **Rawal**pindi District. ]

#### CHAP, III.—THE PEOPLE.

country and the governing Boards in America, the property and the control of the mission work here was transferred to the American United Presbyterian Mission. The mission premises are stituated on the north of the river Leh just in front of the Municipal garden. The mission force should normally consist of at least two ordained and two lady missionaries. But owing to removals on account of sickness in different parts of our mission field in the Punjab, the force here is reduced to one ordained missionary. This unsatisfactory state of things will be changed as soon as missionaries can be brought out from America. There are three native Bible women, four Christian teachers, one book-seller and four catechists. Outstation work has been opened at Gujar Khan and Bassáli, two catechists being located at each place.

The Christian community connected with the mission numbers 82 of all ages. Of the adults 38 are communicants. The church is the first building on the right hand side of the road leading from the sadr bazár as it enters the city. On the same side of this road and next to the church are the Mission School compound and buildings. The compound has ample room for athletic sports and the school boys take great interest both in foot-ball and cricket. The school buildings comprise twentyseven class rooms, and a fine hall,  $54' \times 27'$  in extent. By an arrangement of folding screens eight large class rooms can be thrown into connection with this hall if required.

The following is a list of the schools of the mission with the numbers of their pupils :---

#### I.-Boys' Schools.

College (teaching to F. A.	Exam	inatio	on)	•••	20	pupils.
City Main High School			•••		663	"
" Branch School	•••		•••	•••	129	
Sadr Bazár Branch School		•••		•••	211	,,
			Total	•••	1,023	**

#### II.-Girls' Schools.

These schools are three in number, teaching up to the Upper Primary Standard, and have a total attendance of 210 pupils.

# III.—Sabbath Schools.

(1) For Christians, one school	•••	•••	•••	35	pupils.
(2) For non-Christians, four sche	ools	•••	•••	95	27

The total cost of the boys' schools for the year ending 31st November 1893 was Rs. 20,477-3-7. This expenditure is met by income from :---

1. Provincial and Municipal Funds.

2. Fees from pupils.

3. Mission funds.

Chapter III. B. Religions. Christian Missions.

#### 72

# CHAP. III.—THE PEOPLE.

Christian Missions.

I. In pupils—								
(1) Main School	•••	•••		•• •••		•••	•••	28
(2) Branches						•••	•••	54
				Total		•••	•••	82
2. In fees—						Rs.	a.	р.
(1) Main School		•••				128		0
(2) Branches	•••	•••	•••	•••	•••	173	9	6
				Total		301	11	6

### RESULT OF GOVERNMENT EXMINATIONS.

#### High School.

University Entrance Examination	(in 1893, 22 ) in 1894, 26	passed "	out "	of "	35 candid 33 ,	ates.
University Middle School Exami- nation		" "	" "	" "	69 , 63 ,	
Upper Primary Examination	{ in 1893, 69 { in 1894 *	"	"	"	125 ,	,
Lower Primary Examination	( in 1893, 89 ( in 1894 *	"	"	"	132 ,	,

#### Work among Lepers.

A contribution is received from the "Mission for Lepers," and a catechist is employed who labors among the inmates of the leper asylum which is maintained by Government not far from Ráwalpindi city.

#### Book and Tract Distribution.

A bookshop is maintained in one of the main bazárs of the city, and the book-seller also takes his stock of books around to the different parts of the station. The number of Bibles, Testaments and portions, as well as of other religious books and tracts, sold every month is very satisfactory. Most of the stock of books are vernacular, but a few English books are also carried.

#### New Work Proposed.

An effort is being made to procure land in or near the Murree bazár for a preaching place, and it is proposed to open a sub-station there as soon as a satisfactory worker to take charge can be arranged for.

The mission has a house near the church building in Ráwalpindi city in which it is hoped that a charitable dispensary will be opened ere long.

There are few peculiar Hindu sects to be found in the district, and there are no special peculiarities of religious belief to be noted. A short account of the Kúkás or Jagrásís is given further on.

Sects.

<sup>\*</sup> These examinations not held as yet this year.

# Rawalpindi District. ]

## CHAP. III.-THE PEOPLE.

The rural population is nearly all Musalmán as mentioned above, but they are neither very strict in following the tenets of their religion, nor, except as regards the Sikhs, are they very fanatical. The intense hatred which subsists between some of the Musalmáns and Sikhs in this district is probably more to be attributed to the severity of Sikh rule and the extortionate character of their assessments, which are not yet forgotten, than to religious animosity. On the other hand, the Sikhs fully reciprocate the sentiment of hatred, and on their part it is mostly due to the fanaticism of some of their leaders.

The Sikhs of the district are not very numerous, but are of considerable importance, and the spiritual head of the Pothowár Sikhs, Bába Khem Singh, has his head-quarters at Kallar in the Kahuta tahsíl, where he has built himself a palace. There are no other religious sects requiring special notice.

Table No. VII gives the numbers in each tahsil and the whole district who follow each religion, as ascertained in the census of 1891, and Table No. XLXII gives the same information for towns.

Further information on the subject can be found in the Census Report, Tables Nos. III, IIIA, IIIB.

The Kúka sect owe their origin to a Sikh who resided in Hazro in the Attock tahsil, in the time of Ranjit Singh. One Dal Singh, Arora, of Hazro, had two sons, Bálik Singh and Mana Singh. There was at that time a Sikh fort in Pírdád, a village adjoining Hazro, and a Sikh official had his office in Hazro, and the garrison of the fort and all the officials connected with Bánki Rái, the Sikh Civil Officer in charge at Hazro, got their supplies from Dal Singh's sons. Bhái Bálik Singh professed the Sikh religion, and obtained the name of a wise and holy man, and became a teacher among the people, and many of the Sikh garrison of Pirdád became his disciples, and others from the neighbourhood also began to look up to him as their spiritual adviser and head. This garrison was moved down southwards, including in it one Rám Singh, belonging to a village in Ludhiana. He, too, was a disciple of Balik Singh, and spread his doctrines wherever he went. After the Sikh power passed away Bálik Singh continued to teach at Hazro and built a place of reception there, where his disciples and friends assembled to hear him teach. He died at the age of 70 in 1863 and was buried at Hazro. Rám Singh returned to Hazro two years before the death of Bálik Singh and obtained his permission to instruct the people in his doctrines. Many joined the sect, and in time the Kúka outbreak took place in 1873. Rám Singh was arrested and sent to Rangoon. Bálik Singh left no son; his brother, Mana Singh, left two, of whom one, Khair Singh, has succeeded to Bálik Singh's position as apostle of the sect of which as it is now characteristic, that its disciples are strictly enforced not to reveal the tenor of its teaching. The sect is not called

Chapter III, B.

73

Religions. Sects.

Kúkás.

#### CHAP. III.-THE PEOPLE.

Chapter III, B. Religions. Kúkás. Kúkás in Ráwalpindi, but Jagrási. In Siálkot they call themselves Nám-dhári; further south round Amritsar they have got the name of Kúkás, from their habit of reading their sacred books with great vehemence, wagging their heads the while until they became unconscious of their actions, when they commence shouting  $k\acute{u}$   $k\acute{u}$ , whence the name Kúka. This sect recognise Guru Nának as the chief Sikb priest; further south the Kúkás are all followers of Guru Govind Singh only. For an account of the Kúka Branch the Final Report of the Ludhiána district at pages 56 and 57 may be consulted. The Jagrásís do not attempt to conceal that they belong to the sect, as the Settlement Officer of Ludhiána states is the case with the Kúkás.

The Bhábrás are a small trading class of Ráwalpindi, who, though very small in number, deserve passing mention. They are willing to do all kinds of work, and are all well-to-do. They only number 800 souls all told, but are divided into 9 tribes. Their most remarkable characteristic is their custom of undergoing long voluntary fasts, ranging from 6 to 10 days, during which they are said to eat nothing and only to drink water. They will not eat flesh or drink wine, and are very careful not to destroy animal life in their food and drink. They usually wear red "pagrís" (turban), whatever their age, and generally some jeweiry. They are one of the innumerable small Hindu sects of India, and form a somewhat remarkable little colony in Ráwalpindi. No other Hindu sects deserve separate notice.

The superstitions of the people here, as elsewhere in this country, are very numerous and complex; and any complete account of them would take months to write, and the necessary information years to collect.

The Ghakhars are probably the most superstitious of all the Musalmán tribes, the Hindús more so by far than the Muhammadans.

The common forms of superstitions are found here as elsewhere; it is held unlucky to start on a journey northwards on Tuesday or Wednesday; Mondays and Fridays are lucky days to commence such a journey. It is bad to start southwards on Thursday; good on Wednesday.

"Mangal Budh na jáeye pahár, Jiti bázi áeye hár" ("Do not go northwards on Tuesday or Wednesday, for if you succeed it will still end in loss") is the popular proverb on this subject.

You should not go east on Monday or Saturday, but should choose Sunday or Tuesday, if possible; for journeys westward, Sundays and Thursdays are bad, Mondays and Saturdays are good. On starting on a journey it is fortunate to meet some one carrying water, to meet a sweeper, a dog, a

74

Bhábrás.

Superstitions.

## Rawalpindi District. ]

#### CHAP. III.-THE PEOPLE.

woman with a child, a Khatrí, a maiden, all kinds of flowers, a máli (gardener), a donkey, a Rája, a horse-man, a vessel of milk, curds, *ghi*, vegetables, sugar or a drum (*nakára*).

It is considered unlucky to meet a Brahman, a Mullán, a man with a bare head, any person weeping, smoking fire, a crow flying towards one, a widowed womau, a broken vessel in a person's hand, a cat, a gardener with an empty basket, a goat or a cow or any black animal, a snake or an empty gharrah carried along. To hear the sound of crying or to hear a person sneeze while on a journey is most unfortunate. This last will almost always occasion at least a delay in a journey. It is not easy without much more careful enquiry than a Settlement Officer can find time for, to give any satisfactory reason for these superstitions : meeting water at starting is considered lucky, because water is much prized; sweepers are humble, honest and useful; dogs are faithful, and so on. Brahmans are seldom seen without their asking for something; Mulláns are unlucky to meet for much the same reason.

Zamíndárs will not commence ploughing on Sundays or Tuesdays. It is considered very unlucky for a cow to calve in Bhádon, for a mare to drop a foal in Sáwan, a buffalo to calve in Mágh, a cat to have kittens in Jeth, a donkey to have a faol in Sáwan, a camel to have young in Baisákh, a goat to have a kid in Poh, or a dog to have pups in Chet. If any of these things happens in any household the Brahman or Mullán is at once consulted as to what should be done, and the prescriptions always include a fee to the person consulted, in some shape or other. To hear a horse neighing in the daytime is unlucky. Hindús greatly dislike to have a child born in Katik.

Lucky days, depending usually on the state of the moon, are recognized here as elsewhere. Charms and spells to ward off evils from, and to cure the diseases of, men and cattle are commonly believed in and are highly esteemed by both Muhammadans and Hindús. Only the Patháns of the district appear to care for none of these things.

A very eprious instance of imposture and credulity occurred in the Ráwalpindi district in the year 1879, known always as the "Háfiz's swindle." A man of the name of Sháh Zaman, an Admál Ghakhar of the Nauroz Khan Branch, of Mauza Nára. of tahsíl Kahuta, was the hero of the late swindle. He owned land paying Rs. 6-14-0 per annum, and had no brothers. He was born in Chet 1915 = March 1859; and when 3 years old became blind after an attack of small-pox, and began to learn at the Masjid and committed to memory 5 out of the 30 Sipárahs of the Qurán, and then gave it up; but by this means he acquired the title of "Háfiz." He then went and became the pupil of a *fakir* of Beor, tahsíl Kahuta, known as Sáin Fateh-ulla, "Fakir Nausháhi," a man of no note. In the end of 1879 our Háfiz went and settled in Mauza Lulihál, tahsíl

Chapter III, B.

75

Religions. Superstitions.

Háfiz's windle.

#### CHAP. 111.-THE PEOPLE.

Religions. Háfiz's swindle.

Chapter III, B. Gujar Khan, where he had relatives, and there he kept a forty day's fast, and became known through this and began to attract disciples, giving out that he could obtain their desires for them, whatever they might be, discover stolen property, &c. Α zamindár of Dokhua had some jewels stolen from his house ; he came to the Háfiz and offered him quarter of the value if he could discover his jewels. They had not been discovered when the zamindár went to the thána and reported him as a júdúgar (sorcerer), and said that he had taken Rs. 5 to discover the jewels. The case was sent up and investigated by Sálig Rám, Extra Assistant Commissioner. Sardár Bakar Khan, Rais, of Mator, and Mirza Hashmat Ali Khan of Nára came in and represented him to be a poor and blind and inoffensive man. In absence of proof against him he was released; and he then gave out that God had brought about his release in order that he might help his impoverished Musalmán brethren who were now so much indebted and in the hands of money-lenders, and declared that he was going to clear off their debts. He accordingly announced that for every rupee brought to him he would return five rupees. Some zamindárs of Lulihál brought in a few rupees and received the promised return. The news soon spread and rupees began to pour in. At first the promised return was always made until crowds began to assemble daily with rupees for the Háfiz, who then made one Fatch Jang, of Sukho, his Munshi at Re. 1 per day, and began to enter the amounts paid in and to announce more distant dates for their return four-fold. Then he summoned Nádar Ali, Gakhar of Doberán, his relative, to come and also act as his Munshi. For some time the money was regularly repaid two-fold, three-fold, as even four-fold as at first announced. The Háfiz always making the returns with his own hand, and he began to be looked upon as a "Wali." He used to sit at night on his bed and throw rupees up against the roof; the people outside heard this, and it was spread about that God rained down rupees upon the Háfiz every night. When he had got a large number of rupees collected from believers, Bákar Khan, Garwál, of Mator (since murdered), Mirza Hashmat Khan, Gakhar, of Nára, and Hashmat Ali Khan of Lehri, all of tahsíl Kahuta, took away the Háfiz with them, first to Mator, where he received many more rupees; and Faiz Talab of Nara was made a third Munshi. The Hafiz then moved on to Nára, and commenced to build a masonry house. It then began to be reported that when any one brought rupees to give to the Háfiz, the three Ráis mentioned above took ten per cent. for themselves first. This still left such a margin of profit that rupees continued to be poured in. The Háfiz then took to veiling his face and saying long prayers. He appeared to take no thought of his rupees. People sent their daughters to him with money, and it was said that he had given money to poor people to marry their daughters. Then the Háfiz married in Mauza Lulihal himself, and then betrothed himself to a woman of Doberán, but before this second marriage could

76

Digitized by Google

#### Rawalpindi District.]

#### CHAP. III.-THE PEOPLE.

come off, the bubble burst. Bakhshi Khushwakt Rái, a Khatri of Kallar, made a report of his proceedings, and a warrant was issued for his arrest, but notice reached the Háfiz and his three " Musáhibs," as Bákar Khan, Hashmat Ali, and Hashmat Khan were called, who were then at Nára, before it could be executed, and it is reported that they cleared off with all the money; Mirza Hashmat Ali getting, according to common report, which rests on no foundation of proof, Rs. 7,000, Bákar Khan, Rs. 8,000, Mirza Thánu, nephew of the Háfiz, Rs. 12,000, Hashmat Khan, Rs. 7,000, Mirza Thánu of Lulihál, Rs. 4,000, Nádar Ali Munshi, Rs. 20,000, Fatch Jang, Munshi, Rs. 8,000, Juma Khán, of Maira, Rs. 2,000. Of course this is all hearsay, and is merely given as the gossip of the country side, forming part of the story. The father of the Háfiz is also said to have buried a quantity of money. Debts were certainly paid off by some of those concerned about this period in a wonderful way. At Lulihál, a box containing Rs. 25,000 was said to be in possession of the relatives of the Háfiz, and that they buried it in a field whence it was stolen by an outsider. Many persons were nearly, if not absolutely, ruined by this swindle, having sold and mortgaged their property to bring money to the Háfiz.

When the Deputy Inspector of Police, with the warrant from Kahuta, reached Nára, he arrested the Háfiz, and his three associates. No money was found in any of their houses. Before the arrest, Nådar Ali's friends had placed Rs. 4,000 with Rám Diál, and Rs. 2,960 with Khazána, goldsmith, in deposit, both of Doberán; and also buried some money in a field in a degcha (cauldron), which was discovered and dug up, but nothing was found in Nádar Ali's houses. All the parties were sent up for trial, and the trial cost all the accused, according to common report, a very large sum of money in legal and also in illegal ways. The result was finally that the Háfiz was imprisoned for one year and a half for his impudent and daring swindle; Nádar Ali for 2<sup>1</sup>/<sub>2</sub> years ; Farmán Ali, father of the Háfiz, for six months; Sirdár Bákar Khan for six months; Hashmat Khan, of Lehri, for six months. Mirza Hashmat Ali was not convicted. Bákar Khan and Hashmat Khan were released on appeal, and their sentences quashed. Hashmat Ali died in prison; the rest served their times and were then released.

The Háfiz lost nearly all he had got during the progress of the trial, being made to pay freely in all directions. The common saying on the subject was—

#### Mál-i-harám búd, Bajá-i-harám raft,

(" His ill-gotten gains have gone in the same way as they were acquired.")

The Háfiz after his release remained three or four years in his home, and then went to Mauza Soháwa, tahsíl Chakwál, in Jhelum, where he began the same game again; but when he had

Chapter III. B. Religions. Háfiz's swindle.

>

.

# CHAP. III.-THE PEOPLE.

Chapter III, B. Religions. Hátiz's swindle. 78

got Rs. 2,000 together, he was again arrested and put into prison on a further sentence of two years' imprisonment in the Jhelum jail. He was released on account of the Queen's Jubilee, being apparently considered a fit subject for elemency. The following is a song made up in the district on the whole case, which is still commonly sung in the villages in which the Háfiz was best known :—

#### SONG OF THE HAFIZ.

1.	Ganna kamáde da adh-lakkon tarutiáí, Mál logán da us zori lutiáí. The sugar-cane has been broken in two, He greatly robbed the people.	
2.	Háfiz Náre da Mehro ti bhuliáí, Mál logán dá kassi wich ruliáí. Háfiz of Nára was enchanted by a woman (Mehro), The money was thrown into the ravines.	
3.	Wáh ! Wáh ! Háfiz dián kæmáián, Main ta kari pazebán páián. Háfiz's performance was good. I came to wear bracelets and anklets.	
	Note (This is supposed to be Mehro's remark.).	
<b>4</b> .	Hátiz Náre da piá rori kutdáí, Mál logán da us zori lutiáí. Háfiz is pounding kaukar, He swindled the people grossly, and stripped them off:	
	Note (This is an allusion to hard labor in the jail).	
5.	Main tá nawín nath gharáí, Oh bhi Háfiz de kam áí. I caused to be shaped a new nose-ring, That was lost in Háfiz's swindle too.	
Note	- (The lamentation of a woman who gave her jewelry to the Háuz.)	
6.	Main ta nawín gharáí wáli, Oh bhi Háfiz pichche gáli, I got made a new ear-ring, That was also lost for Háfiz's sake.	
7.	Háfiz phas giá par-desi, Us di kaun gawáhi desi. Háfiz, a helpless fellow, is put into prison, None there is to give evidence in his favor.	
Q	Note(This may be taken as sympathetic or sarcastic). Moin éi ghoréién konién	
8.	Main áj gharáián karián, Gallán ja Sarkáre charhián. I got bracelets made to-day, But the matter came to the notice of the authorities.	
9.	Sun ke Háfiz dián auliaíán, Logán zaminán gahne páián. They heard that the Háfiz was "wali," They mortgaged their lands (i. e., mortgaged their lands	

to give to the Háfiz to get a double return).

Digitized by Google

#### **Rawalpindi** District ]

#### CHAP. III.-THE PEOPLE.

There is a good deal more, but this will suffice as a specimen. Chapter III, B.

When rain fails for any considerable period, and the people are threatened with drought or famine, they proceed to invoke Invocation of rain. rain in some of the following ways :-

I. They take grain, collecting a little from each house and place it in a vessel of water and boil it, and then take it to a khankah or masjid, and after prayer divide it among all present, and in Attock they also pass round confectionery and sweet breads.

II. Men and women collect together, and repair and clean up the masjid and pray there.

III. A boy is taken, and his face blackened and a stick put into his hand. He then collects all the other children, and they go round begging from every house and calling out-

> Aulia ! Maulia ! Mính barsa, Sádi kothi dáne pa; Chiriye de múnh páni pa ;

and whatever grain they collect they boil and divide.

IV. Men, women, boys and girls collect together and fill a gharah with water, mud, cow-dung and similar things, and, choosing out the most quarrelsome person in the village, they fling this gharoh into his or her house; upon this a violent quarrel immediately takes place. The idea being that the Almighty, seeing to what straits they are reduced, will send down rain.

V. Men and women fill gharahs with water and take them and pour them over some holy person and bathe and wash him telling him to pray for rain.

VI. Boys and girls are collected together : two dolls are dressed up as a man and a woman, and then they all say, Guddi gudda margia: and they then burn them with small sticks and lament their death saying :-

> Guddi gudda sária Was mián kalia; Guddi gudda pitta, Was mián chittia; Kále patthar chitte ror, Baddal pia giranwen kol;

Which may be translated thus-

Dolls we burnt to ashes down, Black cloud ! soon come down ; Dolls well we bewailed, Do, white rain ! set in ; Stones black and pebbles white, Cloud (rain) fell near village site.

#### This custom is a Hindu one.

79

Religions.

#### CHAP. III.-THE PEOPLE.

Chapter III, B. Religions. Invocation of rain.

VII. Several women of one village go to another and seize goats from their flocks. The women of that village come and fight with those taking the goats. If they do not succeed in rescuing the goats, they, too, take goats from another village. The stolen goats are then killed and eaten. This is supposed to show that the women are starving, and thus to appeal to the pity of the deity.

VIII. The common people get some person of high rank who has never put his hand to the plough to come and plough some land. It is said that on one occasion a former Deputy Commissioner was induced to put his hand to the plough, an action which was speedily followed by the fall of the desired rain!

Such a state of affairs is supposed to be indicated by this, that the deity must be moved thereby to send rain. Numerous instances are quoted in which such a proceeding on the part of men of high rank and station was effectual in bringing down rain from heaven.

IX. In Sikh villages, the Granthi reads prayers night and day until he has gone through the whole. Then confectionery is divided and presents are made to the readers, and a valuable cloth is placed on the Granth book.

X. The Mulláns and others go to the margid and call the báng seven times at each corner, and also go round the village calling the báng. Crowds of villagers assemble and repeat prayers. This is known as zári. This is common in tahsíl Attock. Religious books are read and presents made to priests and shrines. A ploughshare's weight of grain is a common gift at such a time.

The principal religious gathering in this district takes place at Núrpur, a small village at the foot of the Márgalla hills, nine miles north-east of Ráwalpindi city. Several springs gush out of the hills here and form a pure fresh stream of water. There is a shrine of a Musalmán saint, called Barri Latíf Sháh, which is visited by large crowds at the time of the fair or mela. Barri Latif Shah is said to have been born in Gujar Khan tabsil, then to have gone to Sherpur in Hazára and married there, and leaving that place for some reason, to have lived alone for 24 years in a forest in that district; and there is a shrine to him there also. Coming through the forests, he came to the spot, then barren, where Núrpur now stands, where he settled, associated four disciples with himself, and started a mela or fair during his own life-time. Latif Shah got the name of Barri from his constant wanderings in the forest. The Emperor Bahádur Sháh of Delhi is said to have visited Núrpur in the saint's life-time, when some of the buildings were erected. The fair now takes place on each Thursday in the month of Jeth (May-June); originally in Latif Shah's time it was in December. Many persons come to it from Pesháwar, and in Phagan (February-March) the fakirs of the shrine in their turn visit Peshawar, where they are much thought of.

Fairs, &c.

80

. 1

# Rawalpindi District 7

#### CHAP. III.-THE PEOPLE.

About 20,000 persons attend the fair annually, a large Chapter III, B. number of *nitch* girls always attending. The last Thursday of the month of Jeth is the chief day of the fair, which is attended by many Hindús as well as Muhammadans. Another fair takes place at Saidpur, a very similar village at the foot of the Márgalla range with beautiful springs of water. This is a Hindu fair, the shrine being known as Rám Kund. This is a thindu about 8,000 persons annually. There are here four springs known as Rám Kund, Sita Kund, Lachman Kund, and Hanumán Kund. Rája Rám Chandar is said to have come to this spot in his wanderings with his companions, for which reason the Hindús regard the place as sacred. The fair takes place in Baisákh (April – May).

There is another well known shrine in Ráwalpindi itself, that of Sháh Chirágh, a Sayed, which is the scene of a religious fair. Sháh Chirágh is said to have been born in Saiad, tahsíl Gujar Khan, some 270 years ago, and to have come to Ráwalpindi in his old age. Every Thursday many persons, both Hindús and Musalmáns, visit the *khankah* or shrine, but the four Thursdays of the month of Sáwan (July-August) are the days when the attendance is largest, especially on the last Thursday of that month, when there are nearly 10,000 visitors on the average. These are the three principal fairs of the Ráwalpindi tahsíl.

In Gujar Khan there is a fair at Sangni, attended by some 2,000 persons. This is a Hindu gathering, and takes place in Chet (April). There is a Muhammadan fair at Rukia in the end of Jeth (7th June) at the shrine of one Shah Mir Kalan attended by about 4,000 persons. There is a larger Hindu gathering at Kurnáli near Sukho, on 1st Baisákh, at the shrine of Bába Mohan Dás, a well known fakir, who used to live in a cave in the ground dug out by himself. He died only 12 years ago, and the fair has been established since his death, but is now attended by some 10,000 persons annually, and it is in a considerable degree taking the place of the Saidpur Fair.

In Kahuta tahsil there are a number of small fairs, which take place at various intervals, but none of them are of great importance. At Dora Khálsa there is an annual fair at the shrine of Sáin Ghulám Sháh, which takes place on the Bára-wafát, attended by some 3,000 persons. Human beings and animals bitten by mad dogs or jackals are brought here and are supposed to be cured by drinking water placed in vessels on the tomb.

There is a fair attended by some 4,000 persons in Baisákh at the Samád of Bhái Tán Singh at Kot in the Fatehjang tahsíl.

At Makhad, on the Indus, in tahsíl Pindigheb, a fair is held at the "Ziárat" or shrine of Sayed Abdulla Sháh Sitáni, known generally as Núri Bádsháh. It is held in August, when

Religions.

Fairs, &c.

#### CHAP. III.-THE PEOPLE.

Social Life.

Fairs, &c.

82

charity is dispensed. Pir Chan, the head of the devotees or gaddi nashin, is held in high repute. It is attended by some 0,000 persons. A Hindu fair is also held in Makhad in honor of Bába Bodh Náth Jogi in February, attended by some 5,000 persons. These Jogís are connected with those of Koh Tilla in Jhelum district.

At Attock a fair takes place on the first Thursday of Bhádon (August), attended by both Hindús and Musalmáns, at the *khankah* of Sultán Sadr Dín, Bukhári, attended by some 7,000 persons. There is also a three days' Baisákhi Fair at Attock, annually visited by some 10,000 persons. There is also a shrine at Thikarián, tahsíl Attock, Khankah Mián Wali Sáhib, Gujar, visited by persons with diseases of the eyes, which diseases are supposed to be cured by placing earth from the tomb upon the eyes.

At Hasan Abdál, there is a very well known shrine at the top of the Hasan Abdál hill, 2,346 feet high, known as that of Wali Kandhári. This is visited every Thursday by a number of persons, and a lamp is kept burning at the shrine throughout Thursday night, which in the common belief cannot be extinguished by wind or rain. The Panja Sáhib tank and temple is also the scene of a religious gathering in Baisákh, attended by some 3,000 or 4,000 persons.

These are the only gatherings of any importance of their kind in the district, but there are many more held at various intervals, which do not justify special notice. There are about fifty of these in all. There is no religious gathering of any note in the Murree tahsil.

#### SECTION III, C.-SOCIAL LIFE.

The houses.

Throughout the district the houses of the people ure, as a rule, made of rough stones and mud cement; they are one storied, and are low in the roof, not being more than 10 or 12 feet high. They mostly consist of one large room about 36 feet long by 15 feet wide, with one or two other rooms built on each about 12 feet square. A cattle-shed also is often built adjoining the main room.

Considering the great difference in climate and physical condition of the various parts of the district, there is a singular unanimity of pattern in the dwelling-houses of all seven tahsils; those even of the highest parts of Murree being of much the same character and plan as those of the plains.

The houses have always flat roofs; and it is somewhat remarkable that this should be so in the hills, where so much snow falls in the winter, that the roofs frequently give way under its weight, and are supported by rows of beams and nprights, made usually of pine wood in the hilly tracts and of *phula* or *tút* in the plains. The roof never rests on the walls,

# **Rawalpindi District**.]

#### CHAP. III.—THE PEOPLE.

which would not be strong enough to bear the strain. Across the beams wooden rafters are laid, and over the rafters branches and leaves, the *dhúmán* (*Grewia elastica*) being the shrub most prized for this purpose; and then the whole is well covered with earth mixed with chopped straw; it is then plastered with cow-dung and chopped straw.

The house is generally built at one side of an enclosure, surrounded by a mud wall; on one side, adjoining the house, will generally be found a cattle-shed, built much in the same way as the house itself; on the other, ranged against the wall of the enclosure, will be a raised earthen bench with the family chúla, or fire-place, earthen water-pots, &c., and on the fourth side of the square will be the entrance door, and possibly another rougher shed for cattle or goats, or for a store of grass and other fodder.

This enclosure is called the sahn or vehra, and outside this there is often another, surrounded by a low mud wall with thorns heaped over it, or of thorns only, for the protection of goats and sheep, &c., from wild animals.

The doors of the house itself revolve in wooden sockets, or are made like shutters, and are closed usually by hasp and padlock. They are made of deodar or pine; the door-ways in the hills are often elaborately carved and of handsome appearance. There are no glass windows, naturally, to be found in any of the houses of the agricultural classes, but their dwellings are generally kept very clean and comfortable. The floor is only of earth, but is kept clean and neat, being frequently hand-scrubbed with light clay and cow-dung. The furniture consists of a few beds (chárpáis), often, especially in the hills, of shisham wood roughly carved, and colored a bright red with a kind of lacquer, some spindles, also with some bright color about them, some low stools, and in one corner of the room, what corresponds to a cupboard, but which here takes the form of a circular tower about five to six feet high by three in width, made of dried clay, in which is kept a store of corn. Pegs for hanging things on, colored red, will also be found in the walls of most houses. This type of dwelling is found throughout alike in the dhok, consisting of one or two houses only, and in the village of a hundred or more.

Many of these enclosures contain a Persian lilac tree, or an acacia or *ber* tree, which gives them a more pleasing appearance. The peasants of the Ráwalpindi district are well housed. Each village has at least one *hujra*, corresponding to the *chopál* further south. These are places of assembly where travellers are entertained, and where the villagers do congregate to talk over their affairs, to smoke and to gossip. A *masjid* of some kind, too, is to be found in every village of any size, and all the larger ones boast of several, as every faction must have one for itself. Where factions run high, it is usual, not only for

83

Chapter III, C. Social Life. The houses.

#### CHAP. III.-THE PEOPLE.

**Chapter III**, C. each faction to have its separate *hujra*, but also its separate *masjid*, in which each can go to pray against the other.

Social Life.

84

The houses are thrown together as accident may dictate, no attempt at regularity or symmetry is ever made. They are generally built on ground raised above the surrounding country, but not always, and contain a few buildings, such as a masjid and a hujra, a little superior to the rest, and which impart a certain picturesqueness by breaking the monotony, and have a few Persian lilac, bér, or willow trees, with occasionally a bor (Ficus Indica) and more rarely a pipal (Ficus religiosa) tree. Taken as a whole, the villages, without being actually picturesque, are often neat, clean, comfortable and well-to-do in appearance, with a strong character of uniformity about them. The haweli of the baniya is only rarely seen dwarfing the humbler dwellings of the peasants.

Household furniture.

# The cooking vessels used by the villagers consist of-

Katwi (degchi), a big vessel in which the food is mixed and cooked, to stir which a chamcha or doi (spoon) is used ; rakábi, a saucer, used as a small dish ; tubákh, an earthen vessel, used for putting bread on, and for mixing the flour with water before cooking; sahnak or pútar, larger earthen vessels of the same kind; gharah, earthen pot, for water; katora, a small open vessel, usually made of mixed metal in this district; thal, also of mixed metal, for placing bread upon when about to be eaten; piála, tás, bathal or cup, of earthenware; changer, or chakor, a sort of flat open basket or wicker tray; tind, an carthenware vessel, a sort of small gharah; tawa, a flat iron dish or plate, upon which the bread is cooked (in chapátis, &c.); karáhi, also of iron, with two handles, of all sizes, used for confectionery; kúza, usually an earthenware vessel, used for washing the hands; chaturi, used for keeping milk, made of earthenware ; dola, also of earthenware, used in milking, &c.; galni, an earthenware vessel, used for making butter, curds, &c.; kulfi, an earthenware vessel with a lid to it; and battakh, an earthen water-bottle, used by pedestrians, or by shepherds, graziers, &c., to carry their drinking water in.

The miscellaneous articles usually found in a zamindári house consist of—

Kúhli and ghalota, earthen cupboards used for storing grain. A kúhli holds up to 25 or 30 maunds; a ghalota, three or four maunds. The kúhli is usually a rectangular tower built in one corner of the main room, open at the top, with a moveable lid, and an opening in the side for taking out the grain. The ghalota is much smaller and is circular in shape.

*Piri*, a low square stool, some 6 inches high and 18 inches square, on which women sit; *chaki*, the flour-mill of two stones, one of which revolves on the other; *chúla*, the

.

## **Rawalpindi District**.]

#### CHAP. III.-THE PEOPLE.

fire-place; charkha, the spinning wheel; súi, needle; shhánni, or sieve for cleaning flour; pakhi, small fan; tokra, basket for various purposes; uri, a kind of bobbin from which the thread is spun; ateran, for winding thread on to before ture. placing it on the bobbin or uri; silái, a large iron needle; nála, a kind of reel; tarakla, a bobbin; karandi, an iron ladle for oil; madháni, a churn put into the galni, and revolved to make butter; belni, a cotton gin; tarakri, scales; binda, a low stool; palang, a bed; balang, ropes for hanging clothes on, clothes lines; diva, small lamp, chirágh; chhaj, a sort of shovel-shaped basket for sifting grain, or, when larger, for sifting refuse; langri, a mortar of stone or hard earthenware; chattu, a large stone mortar; mohla, a pestle made of wood; chauki, a square unbacked chair; choha, a measure of capacity, usually of wood; paropi, a small measure of the same kind; bat, a weight, usually of stone; dabba, a small round box of wood or brass; surmedáni, a small vessel for blacking the eyclashes; shisha, small looking-glass; ucha, a small pair of pincers for extracting hairs and thorns; pirha, a very low chair with a back, lacquered usually, and used at marriages and feasts; matti, a large earthen vessel for water; jháwli, an earthen vessel used for holding miscellaneous things; and the hukka last, but not least, completes the tale.

The wardrobe of the men of this district usually consist of Clothes, jewels, pagri, kurta, chúdar, langota, fargal, loi, suthan, or tambi people. and juti.

The pagri is usually of large size, often twenty yards in length; those of tahsils Pindigheb and Fatebjang are often of most imposing dimensions. The kurta is usually made of home-spun white cloth, a long loose blouse. The chádar is made of gárah, a coarse white cotton home-spun, about three yards in length, and about  $1\frac{1}{2}$  in width. It is used as a cloak, and is almost universally worn. The langota, or waist-cloth, is made of much the same description of cloth. The fargal is an overcoat worn over the kurta, but often made to do the duty of both. The loi is a soft blanket, usually made from sheep's wool. The suthan or tambi is a loose trouser or pajáma, made of the same coarse cotton cloth as the kurta. The juti, or shoes, are of the usual description worn by natives. Sandals or *kheri* are worn in some parts of the Pindigheb and Fatehjang tahsils and the Khattar tract of Attock tahsfl. Blue pagris are common in Chach and Makhad, but blue cloth, which Colonel Cracroft describes as the common dress in those tracts, is not now often seen.

#### The women wear suthan, kurti, bhochhan, salári, and juti.

The women's costume does not differ very materially from that of the men. They wear loose, very full, trousers, tight at the ankle, generally of colored cotton cloth, with silk lines

85

Chapter III, C.

Social Life. Household furni-

1

### CHAP. III.-THE PEOPLE.

Social Life.

Chapter III, C. running through them. They contain much cloth, sometimes as much as twenty yards, and hang in innumerable folds ending in a tight band at the ankle. They have generally a working Clothes, jewels, &c., pair and a dress pair. worn by the people.

> The kurti is a coat of cotton cloth, usually finer than that used by the men, of home-spun or purchased from the bazárs, usually colored, but sometimes white. The bhochhan is a kind of shawl, worn over the head and hanging down over the shoulders and body, about three yards in length, of all colors.

> The salári is a colored cloth, usually blue or yellow, used on gala occasions or on appearance in public, made of cotton mixed with yellow or red silk ; these often give a gay and picturesque appearance to a group of women. They are much worn abont Hasan Abdál and in the Attock tahsíl, but are used throughout the district. The women's shoes are of the usual type.

Males' ornaments.

The ornaments worn by the males are mundrán, chháp kara, and hassi.

The mundrán is a small ear-ring, usually of silver, occasionally of gold, worn by boys and youths, but discarded later in life. Chháp is the signet ring, usually of silver. Kara, a bracelet, is occasionally worn by youth, seldom by grown-up men. Hassi, or necklace, is only worn by boys.

Females' ornaments.

#### The womens' ornaments consist of-

Pazeb, kara, bangán or churián, chháp, chhalla, hasli, itti or jawa, bahádarián, tavítri, koka or nali or long, bolák nath, bhovatta, chandkán, patri, har-hamel, tikka, dholnu, chaunpkali, hauldili, tawiz, and jugni,

Pazeb or anklet, usually of silver; kara, a brace-let, also usually of silver; bangán or chúrián, bangles of silver; chháp, an ear-ring; chhalla, ring; hasli, necklet, usually of silver; itti, locket of gold or silver; bahádarián, large ear ornaments, usually of silver; tavítri, an ornament worn on the forehead; koka, or nali or long, nose-ornaments of silver or gold; bolák, a golden nose-ornament; nose-ornament ; nath, a nose-ring; bhovatta, a silver armlet, worn above the elbow; chandkán, an ear ornament of silver ; patri, a thin ring, with a broad back ; har-hamel, a necklace of coins, rupees, or eight-anna pieces strung together; tikka, usually of gold, worn on the forehead; dholna, of silver or gold, an ornament worn like a locket; chaunp-kali, another neck ornament; hauldili or dilrakhni, a kind of charm, of stone set in silver, worn round the neck, and sucked by the wearer; tawiz, usually of silver, a charm, a kind of philactery, worn on the arm, or more usually on the neck; and jugni, a small gold ornament, usually attached to a necklace.

# **Rawalpindi District** ]

CHAP. III.-THE PEOPLE.

The day is divided by the Muhammadans and Hindús into the following portions :---

			Doctar Mile.
Musalmáns.	Hindús.	Corresponding English time.	Division of time.
Sargi		З л.н.	
Dhami or Suntán da vela	Amrit vela or Parbhát vela	3 A.M. to 4 A.M.	
Fajr or Namáz vela	Bara vela	About 5 A.M.	
Kachchi roti vela		8 A.M.	
Roti vela	Roti vela	10 л.м.	
Dop <b>ahr</b> án	Dopahràn	Noon.	
Peshi		2 P.M.	
Lohri Peshi	Laudhe vela or nadhe vela	74 р.м.	
Digar	or Degchián vela	5 р.м.	
Namáshan or Shàm	Tarkálán vela	7 р.м.	
Khuftán or Sota	Sota	8 to 10 p.m.	
Adhi rát	Adhi rát	Midnight.	

The daily life of a zamindár of this district is pretty much as follows :- Except in the very hot weather, the cultivator rises just before dawn, milks the cows and goats and then goes off to the plough. Ploughing goes on for nine months of the year, that is, in all months but November, December, January. In the hills the plough is not so much used as the spade.

In the hot weather, May, June, July, ploughing goes on till about 10 A.M. and the zamindár rises about 3 A.M. When sowings are going on, the cultivator will be out all day. Malliars work on their irrigated lands chiefly with small hand hoes all day; the women of this tribe also do much work of this kind. On returning from the plough the cultivator has to feed and water his cattle, and to prepare oilcake and sift chopped straw for them; on this work all the males of the household from five or six years of age upwards give their aid.

In the various months of the year the cultivator's time is taken up as follows :-

In January, from 15th Mágh, he commences ploughing for the next autumn and the following spring harvests, and takes on his agricultural servants.

Ploughing goes on for the next month also, and by the end of it some of the sarson and young wheat is ready to be cut for fodder.

Daily life.

Chapter III, C. Social Life.

Division of year.

>

#### CHAP. III.-THE PEOPLE.

Chapter III, C.

88

Social Life. Division of year. In Chet (March) ploughing still goes on, and melons and pumpkins and cotton are sown.

In Baisákh (April) ploughing proceeds; moth is sown, and sarson and tárámíra are cut as well as barley and gram, and in the hotter tracts some of the wheat.

In Joth (May) some ploughing is done, and the wheat is cut, and some of it garnered.

In Hár (June) some ploughing is done, and the remainder of the wheat threshed and garnered, and, except in manured lands, maize, bájra, jowár, and mung are sown.

In Sáwan (July) much ploughing is done, and the manured fields are sown with maize, bijra, &c.

In Bhádon (August) much ploughing for the ensuing spring harvest is done, and ploughing is done between the stalks of growing crops of bájra, makki, &c., and green grass is brought in for the cattle.

In Asúj (September) wheat, gram, sarson, and other spring crops are sown, and much of the bájra makki, and jouár is cut.

In Kátak (October) sowing for the spring harvest still goes on, and the *moth*, *mung* and *másh*, hemp and similar crops are cut and garnered.

In Maghar (November), should rain fall seasonably, the Lipára lands which have just yielded an autumn crop are sown with spring crops.

In Poh (December) there is little field work done. Hemp is picked and daily labor frequently undertaken.

Johdrás and Gakhars and some of the other Sahús rarely cultivate themselves, and spend a life of almost complete idleness, unless they have taken service in Government employ.

They are usually married about the age of 12, when they are supposed to have come to maturity. When they first come to their husbands' houses, for a longer or shorter period, according to the status of their husbands, they are kept from work for from ton days to a year.

When they commence their household labors they rise early before sunrise, make the butter and sweep out the house, and bring the water, from two to five gharahs full. When the women are in parda, as in Chach, they bring the water before daybreak. Later they mix the flour and water for food, collect the cow-dung, prepare their husbands' food, and, if the men should be out in the fields, take it to them with

# **Rawalpindi District.**]

#### CHAP. III.-THE PEOPLE.

buttermilk. Then, on return, they spin and sew the clothes of the family and grind the corn, and then prepare for the evening meal, and then sometimes spin again. In the harvest time they watch the ripening crops to keep off the birds.

They also from time to time plaster the walls and floor and repair the fire-places, and so on. The rest of their time is taken up in going to and from wedding or funeral feasts and ceremonies, saying their prayers, and other miscellaneous matters. The women of the cultivating classes assist the men in every branch of their work, except ploughing.

The meals of the ordinary agriculturist are as fol-

At kachchi roti vela, i.e., 8 A. M., a small meal of bread (chapátis) cooked the night before, and left over from last night's meal, made of bájra (millet) or wheat, with butter-milk, or salt and pepper, if lassi (butter-milk) cannot be got. At roti vela, or breakfast, or 10 A.M., a full meal of new baked cakes (chapátis) of bullrush millet or wheat with butter-milk is eaten. At peshi vela, or 2 P. M., or so, a piece of the bread left over from the morning meal is eaten with salt and pepper.

At namáshán, 7 P. M., the chief meal of the day, consisting of bread (chapáti) of millet, maize or wheat with  $d\acute{a}l$ made of másh or múng, moth or súg (tárámíra or sarson), with occasionally meat or chickens and sweets, is eaten. In the hills the cakes are usually of maize or rice.

The food of the people is, therefore, usually in the plains, of wheat or millet  $(b\dot{a}jra)$ ; and in the hills, chiefly of maize with some wheat. Except in the Jandál iláka of the Pindigheb tahsíl, it is not common to mix gram with other grains as the food of the people.

Ghi is a luxury not much indulged in. When it is made by zamindars it is usually for sale and not for home consumption. Gur is also a luxury not easily obtained, except in the Chach iláka of the Attock tahsíl.

The boys in the villages play various games, some of them resembling those played by English boys.

Lambi-kaudi is a kind of prisoner's base; chhappanchhot is the same as hide and seek; kanhúri-tala corresponds to "tip-cat;" chinji-tarap is hop-scotch; and there are various other games of a similar kind.

The men play *bhir-kaudi*, a sort of rough prisoner's base, which is played by large numbers, sometimes in competition by the men of various villages. This is played at all times of the day when not too hot.

Bugdar uthána or tarár-ultána, consists in the lifting of heavy weights; mungli-pherna is the working of heavy

Chapter III, C. Social Life. Division of year.

Food.

89

Amusements.

#### CHAP. III.-THE PEOPLE.

Chapter III, C. Social Life. Amusements. 90

Indian clubs; *bini-pakrna* is a kind of wrestling in which the athletes seize each other by the wrist only; and *sammi*, *lodhi*, *bhangra*, and *dhamál* are usually practised at weddings, and consist of a kind of dance.

Nezá-bázi, i.e., tent-pegging, lime-cutting and so on, is practised to a considerable extent in some parts of the district. In addition to these amusements are those connected with fairs, wedding feasts and so on, which only come occasionally, but to which all resort whenever they get the chance.

The higher classes, too, indulge much in hawking, coursing and shooting.

Customs connected with birth. When a child is born, the Mullán is sent for and calls the báng or azán in the child's ear.

If the child is a boy, eight annas or one rupee and some cloth is given to the Mullán, and there is much rejoicing. If the child is a girl, some grain only is given. A small portion of gur and ajuáin (Apium-involucrotum) are mixed together, and a few grains are placed in the child's mouth, and this is done daily for three days. On the fourth day the female relatives are all collected, and the child's paternal aunt places the child on its mother's breast, from which time it is suckled by its mother, and a present is then made to the aunt. On the seventh day the núi (barber) is sent for, and the child's head is shaved, and the núi gets a money present, and a small money present is also made to other kamins. On the seventh day the mother and child are bathed, and the head of the family names the child, and food and sweets arc distributed to the relations. This is all done when the child is a boy; when it is a girl much less fuss is made.

The boys are circumcised up to the age of eight years by the *nái*. Gur and sweets are distributed, and the *nái* is paid from one rupee to ten for performing the operation.

Except in Attock, the customs connected with betrothal are as follows :---

When the parents of the children arrange a marriage, they appoint a date upon which the boy's father provides some 10 or 12 sers of gur, Rs. 4 or 5 in cash, clothes for the girl and jewels according to their station, and a clove; these things are placed on the head of the nai or barber, and sent to the girl's house.

The girl's father or guardian takes the gur inside, and the nói takes care of the rest. That night the girl's father gives a feast to the boy's father and others, and next morning the girl's relations assemble and feast the guests, and place the gur sent by the boy's father before all the relatives of the girl; and the other things,—the jewels, clothes, clove, &c., taken charge of by the nái aro placed in a thál or open vessel, and placed before the girl's relatives. t

**Rawalpindi District** ]

#### CHAP. III .- THE PEOPLE.

In the Pindigheb tahsíl among certain classes from Rs. 60 to Rs. 100 in cash is also placed in the *thál*. The Mullán is present at this time. In accordance with the Shara Muhammadi the promise of marriage or Shara Jawáb is repeated three times by the girl and boy themselves and marriage. If they are at full age, by their guardians for them if they are not.

The gur is then divided amongst all those present, and the other articles are taken by the girl's relatives, and one rupee is given to the Mullan and annas six to the nai or barber, and the boy's father and relatives take leave, receiving from the girl's relatives one rupee in cash, a pagri, some two sers of gur; and the clove brought by them colored with kesar or saffron is at the same time returned by the girl's father to the boy's father. Occasionally, too, pagris are given to some of those accompanying the boy's father. The girl's father then feeds his own relatives and dismisses them. The girl's female relatives sing songs of rejoicing at this time.

In Attock the custom is somewhat different. The boy's father goes to the girl's village in the afternoon and sits at a hujra, with a musician with him, who, however, is kept out of sight : then the girl's father prepares food and feeds the boy's father and those with him; this meal is known as khora. After this they sit together on a mat or carpet, and the nái, on behalf of the girl's family, places sugar in a thái before them. The boy's relatives then place jewels and money in this vessel. The  $n \dot{a} i$  of the girl's family has been previously instructed as to how much is to be put into the vessel, and until this amount has been put in, the nái continues to ask for more. When the amount is complete, the  $n\acute{ai}$  takes up the vessel and places it before the girl's relatives, who sit apart; the girl's father then takes out as much as pleases him, and returns the thál to the boy's father and relatives.

Then all the girl's relatives come and join the boy's relatives, and all sit together, and the nai then brings a cup of sharbat and hands it to the boy's father or the head of his family with a civil speech ; and the musicians who accompanied the boy's father, and who have been kept at the back-ground till now, strike up, and all the women of the girl's family throw color over the boy's relatives, and sharbat is handed to all. The Mullán is then called, and the betrothal is formally entered into, and each party then goes off to its own house, and gur is distributed to the girl's relatives, and money to the Kamins.

On the third day after this, the boy's sisters, with a male and female relative, take vegetables, ság, rice and milk, and bring it to the girl's house. This the girl's relatives take, keep their guests one night, and next morning dismiss them with

Chapter III. C.

#### CHAP. III.-THE PEOPLE.

Social Life. Customs connectand marriage.

Chapter III, C. a present of bhochhan or shawl, or some cash; this is After this, if the girl's household called milni or meli. agree, the boy's female relatives pay a visit to the girl's, taking ed with betrothal the boy with them, and clothes, consisting of a bhochhan or shawl, is given to each of the female relatives accompanying the boy. They remain one night and go back, the boy remaining for some days. He is then dismissed with some clothes and a ring, accompanied by the girl's female relatives, who also each receive a bhochhan from the boy's father or guardian. This is known as "*pair-gala*." After this, up to the time of the wedding at each I'd, presents are made to the girl's family by the boy's family of jewels, clothes, gur, rice and so on.

> Betrothal in this district usually takes place, for the boy between the ages of 5 and 15, and for the girl before her twelfth year.

> After an interval, the boy's friends proceed to discuss a date for the marriage with the girl's friends, and similar ceremonies and courtesies are gone through again; colored threads are also presented; and when the date has been fixed, a knot is tied on this thread for each day remaining, sometimes by the Mullán, sometimes by the Brahman, although the parties are Musalmáns; this is known as gandh. Among the Patháns of Pindigheb and Attock, an estimate is made of the cost of the wedding, and this is paid by the boy's family to the girl's, in the shape of rice, ghi, goats, &c.

> After fixing the date, the parents of both parties despatch small presents of gur, &c., to their more distant relatives and friends by the hands of the nái, who receives small presents of cash, two annas or four annas, or of grain. Fifteen days before the wedding, the women of the family come together and sing, which they do nightly thereafter until the wedding day. Seven days, or in some cases four days, before the wedding, except among the Patháns, mayán, a sort of biscuit, made of ata and gur cooked in oil, is distributed; twenty-five of these are placed before the bride, and the rest are kept in reserve. When the bridegroom comes, two of these are given to each of the special intimates, and the rest are then divided amongst the guests. This custom is not universal. At the same time that these cakes are prepared, the gana is tied round the bridegroom's right wrist. This is a black string of wool with an iron ring with some sarson, &c., tied on to it. This is known as binda. The custom of binda follows that of mayán.

> The day before the wedding, or, if the bridegroom lives near the bride, on the morning of the wedding, the women of the bridegroom's family go with him about 4 P.M. to fill their gharah with water, taking musicians with them singing as they go; they fill one gharah and a small vessel with water and return to the house, and placing the bridegroom

1

3

#### Rawalpindi District. ]

#### CHAP. III.-THE PEOPLE.

on the chauki, or low stool, they mix oil, flour, turmeric (haldi), &c., with curds, and therewith they wash the boy's head. Each woman dips her finger five times in the mixture and places it on the lad's head; then the nai shampoos and ed with betrothal bathes him, and the women throw small sums into the vessel and marriage. for the nai and musicians, who divide it. After bathing him, the nái places water in the bridegroom's hand, who scatters it to the four cardinal points, said to be indicative of a desire to include all in happiness similar to his own; then some embers are placed in a small earthenware cop, and some harmal seeds are thrown into them, which emit an odour: this is placed before the boy to avert the evil eye; the boy then kicks this over and gets up off his chair, and, putting on a black blanket, goes and sits with his friends and eats confectionery with them. Then the women of the family color the bride and bridegroom's feet and hands with cochineal (mehndi), and their own hands also. The order of these ceremonies is sometimes altered. The bridegroom's friends assemble a day or two before the wedding and are fed by his family; then, when the bridegroom is ready to start for the bride's house, a wreath is tied round his forehead, of tinsel and flowers, and he is dressed in his best, and the nái gets his old clothes. The bridegroom is then addressed as Mahárája, and is made much of, and clothes are distributed also to near relatives, who then wear them, and these in their turn make presents to the bridegroom and his family in cash of sums corresponding to their station in life, and small money presents are made to the kamins.

The bridegroom then mounts his horse, salutes his near female relatives, each of whom gives him some coin, and his sister offers grain to his horse, and holds his halter, and he makes her a present, and the marriage procession then starts for the bride's house. Any shrine passed in the way is saluted and an offering made.

The girl is treated much in the same way up to the day of the wedding, and is then placed in retirement (parda), and other girls of her own age assemble round her. When the bridegroom's procession arrives, néza-bázi, &c., goes on in front of the house. Then the women of the bride's house turn out and throw Persian lilac seeds at the bridegroom's party and abuse them ; the bridegroom's party then presents gur to them, and the whole party adjourn to some large building arranged for the purpose, and the nái of the bride's family gives a cup of milk to the bridegroom, who gives him two annas. Then the potter brings some sharbat and gives it to the bridegroom and guests, and he gets two annas. Then one rupee is sent to the girl's house; and then the bride's family feast the guests who accompany the bridegroom, then the guests of their own connexion, and then fakirs, beggars, &c.

Chapter III, C.

93

Social Life. Customs connect-

#### CHAP. 111.—THE PEOPLE.

Chapter III, C.

94

Social Life. Customs connected with betrothal and marriage.

Then at night the women take the bridegroom to a place by himself, where lights are set out, and sing obscene songs. Later the women take the boy out with them and perambulate the village singing similar songs. In the morning the boy is brought to the house of the girl's father, and the carpenter knocks in five pegs into the door, which the bridegroom takes out, giving the *tarkhán* a small money present of from one to six annas. Then the bride and bridegroom are bathed and dressed.

After that, the friends of both parties assemble in a suitable place, and the marriage contract, or  $nik\acute{a}h$ , is performed by the Mullán. The girl's friends answer for her, and the bridegroom answers for himself, and the ceremony is witnessed by four witnesses and the dower fixed. The Mullán gets from one rupee four annas to five rupees for performing the ceremony. Then the bridegroom is taken into the bride's house, where he seats the bride on a bed, and presents are made to the bride at this time, and presents are given by the bridegroom to the kamíns of the bride's house, and the bride is then placed in a litter and sent off with her husband.

In Chach the expenses of the wedding are all borne by the bridegroom's family, and not by that of the bride.

When the bride reaches her husband's door, the litter is placed on the ground in front of it, and the females of the family abuse her, and the bridegroom's mother, after moving the water, she has brought, round the bride's head three times, tries to drink it, which the bridegroom does not permit her to do; the litter is then taken into the house, and the nái's wife remains with the girl.

In the morning the kahárs and kamíns, who come for the litter, get presents and are dismissed. In the afternoon the threads on the boy's and girl's wrists are removed, each by the other.

This is a description of the marriage of an ordinary landholding Musalmán zamíndár in this district. There are slight differences observable in different parts of the district, most of which have, however, been noted.

97. When any Musalmán dies, his relatives are summoned by the nái or other kamín, and the female relatives assemble and weep round the body. His male relatives in this district go themselves to dig his grave, and preparations are made for the funeral feasts.

If the deceased is a male, the Imám of the masjid bathes the body; if a female, the women of the family bathe and lay it out, and the shroud is prepared of white cotton cloth. Twenty-five yards are taken up in a man's grave clothes, which consist of a suit fitting to the body, and two long winding sheets.

Customs cnonected with death.

Digitized by Google

# Rawalpindi District.

#### CHAP. III.-THE PEOPLE.

When the grave is ready, the bed on which the body is Chapter III. C. lying is lifted by the near relatives and carried to the grave, those accompanying it repeating the Kalma as they go, having prepared themselves as for prayer. At some distance ed with death. from the grave-yard the bed is set down with its head to the north and its feet to the south. The Mullán stands on the east side and turns his face towards Mecca, and the by-standers range themselves in three rows behind him. Prayers are then said, and charity is collected from Rs. 3 to Rs. 40 in cash, or grain from 4 to 20 maunds, with copies of the Qorán. The Qorán is first passed round from hand to hand, and then the money, grain and copies of the sacred book are distributed. The charity thus collected is known as the "askát." It is divided into three shares; one share goes to the Imám of the Masjid who leads the prayer, one share to the kamins or village servants, and one share to the other Mulláns, Darweshes and the poor who may be present.

After this the body is taken to the tomb, and lowered into it. The grave is always made north and south, and the head is placed north and the feet south, the face, as far as may be, being turned towards the Qibla and Mecca; the winding clothes are then loosened and the tomb is closed with stones and filled in with earth and gravel, made into a mound. One stone is set up at the head and a smaller one at the feet, and thorns are placed over the grave to keep off animals. The imam then stands at the west of the grave and exhorts the people that all must die, and then gives forth the call to prayer or báng.

Then the relatives and others who have come in are fed by the deceased's relatives. After four days charity is again dispensed, and for the next four Thursdays the Mulláns are fed. After forty days charity is dispensed, and thereafter one day in each year is fixed for a commemoration feast, to which the relatives bring contributions with them, and all the brotherhood; the Mullán and imáms, any strangers who may be present, or any mendicants who may ask for it, are fed, and as much as twenty maunds of flour and ten maunds of meat are sometimes consumed. These funeral feasts and expenses are nearly as great a strain upon the resources of the people as the expenses of their weddings.

Colonel Cracroft's view of the character of the people Characters. of the district may be gathered from what has been already quoted from his Settlement Report in paragraph 67 :---

"Murder and crimes of violence are not nearly so common as they were, and 30 years of law and order have not been without their effect even on the Pathán and the Khattar, but the fondness for faction and proneness to bitter quarrels, handed down from previous generations, have only been very partially modified. The inhabitants of the western tracts-

95

Social Life. Customs connect-

Digitized by Google

#### CHAP. 111.-THE PEOPLE.

Chapter III, C.

96

Social Life Characters.

the Patháns, Khattars, Jandál, Awáns, Johdrás, and Ghebás -however, deserve this description far more than the hillmen in the east.

"Speaking generally, the rural population of the district may be described as robust and energetic, of good physique and with many manly qualities. One thing strikes every officer who mingles much with them, and that is the heartiness of their enjoyment and the reality of their laughter, not only at the jokes of the sahib, but at their own and those of their comrades. The hill people, especially the Sattis and Kethwals, too, are often characterized by a certain frankness of their own. They will sit with one on the hillside and discuss all manner of subjects without a trace of mauvaisehonte, and although many of the tribes are quarrelsome, vindictive and deceitful, there is always the feeling present that one is dealing with a race of men. That the character of these tribes will much improve under firm, steady and just rule, can hardly be doubted, but the district certainly requires firmness as much as any Cis-Indus district of the Punjab to keep it in good order."

The District Superintendent of Police in his report for 1885 says :--- "The normal crimes of the district are murder, burglary with violence, and mischief by fire. To these may be added cattle poisoning, especially in Chhachh. In 1885 there were thirty murders in the district. In 1893 there were 56."

Out of a total population of 887,194 not less than the population ac. 835,924, or 94 per cent., speak Panjábi ; about 20,000 are recording to language. turned as speaking Pashtu and 19,500 Urdu. Pashtu is spoken in the Makhad ilaka of the Pindigheb tahsil, lying alongside the Indus between Kálabágh and Khushálgarh, and in the northern portion of the Attock tahsil, in what is called the Chhachh iláka. The inhabitants of the Makhad iláka are Sagri Patháns; of the Chhachh iláka, a miscellaneous body allied to the Yusafzai Patháns of the Pesháwar district. There are several dialects of Panjábi spoken in this The boli of the residents of the Murree hills is district. very different from that of the Pothowár plain below in the Ráwalpindi, Kahuta and Gujar Khan tahsíls. In Fatehjang and Pindigheb a third dialect is spoken, resembling more the language spoken by the residents of the hills round Sakesar and the Thal beyond, which is again not very different from the Mooltan language. The Pothowár dialect is allied to the Panjábi of the Northern Punjab; that of Gheb to the Punjábi of the South-west Punjab. The Urdu speaking inhabitants of the district consist of the better educated classes, and of temporary residents whose homes are down country. It takes a District Officer some time to understand all the various patois spoken in the district.

> The following table shows, according to the census of 1891, the languages spoken by each 10,000 of the population.

Distribution of 1

## CHAP. III.-THE PEOPLE.

### 97

Further information on this subject will be found in the Chapter III, C. Census Report, Chapter IX and Table X :--

		Social Life.
LANGUAGE.	Proportion per 10,000 of population	Distribution of the population accord- ing to language.

								population.
Hindustáni	•••						 	220
Bagri	•••		•••	•••	•••	•••		1
Dogri and P	ahári	•••	•••		•••	•••		3
Kashmíri	•••	•••	•••	•••	•••			16
Panjábi	•••	•••	•••	•••	•••	•••		9,422
Pashtu	•••	•••	•••		•••	•••		<b>2</b> 36
All Indian la:				•••	• ••			9,907
Non-Indian l	auguag	ges	•••	•••	•••	•••		93

On the subject of the educational attainments of the Distribution of the population according to education. district, Mr. Steedman wrote in 1881 :---

"The population of this district appears to be remarkably illiterate. Of the male population only 8 in 100 can read and write or are at school. The great mass of the population is utterly uneducated. The females are worse than the men. About one woman in 300 has been or is being educated; only 763 out of 371,225 can read and write. Grouped according to religions, the table below gives in percentages the results of the religions, the table below gives in percentages the results of the census :---

			MALES	•	1	FEMALES.			
Religi	on.	Under instruction.	Not under instruction and able to read and write.	Not under instruction and unable to read and write.	Under instruction.	Not under instruction and able to read and write.	Not under instruction and unable to read and write.		
Hindús .	•• ••	5	22	73		1	99		
Sikhs		7	26	67			100		
Jains, &c		10	55	35			100		
Muhammadans	••••	2	2	96	•••		100		
Christians	• •••	9	72	19	27	41	32		
Pársís	• •••		35	ie 65	2	11	88		

#### CHAP. III.-THE PEOPLE.

#### Chapter HL, C.

Secial Life. Distribution of the population according to edupation.

According to the census of 1891, 10 in every 100 of the male population can read and write or are at school, instead of 8 in 1881. Of women 1,650 out of 408,707 can read or write. The table below gives the percentages according to religion for the census of 1891. These figures show distinct improvement over those for 1881.

				_		Males.		FEMALES.			
	Rel	IGION.			Learning.	L iterate.	Illiterate.	Learning.	Literate.	Illiterate.	
Hindús		•••			6	29	65		1	99	
Sikhs	•••				8	85	57		2	98	
Jains	•••		•••		9	52	39	1	1	98	
Muhammada	nns		•••		1	3	96			100	
Christians		•••		•••	7	87	6	27	52	21	
Pársis		•••			6	84	10	-4	60	36	

As was to be expected, the Muhammadan portion of the population, in other words, the agricultural class, is grossly ignorant. Only two persons in a hundred can read and write, and only one is learning. Jains appear to be given a better education than Sikhs, and Sikhs than Hindús. The district cannot be congratulated on the literary acquirements of its inhabitants.

Female education is at a very low ebb in the district, but has been lately making considerable progress. Female schools have been set on foot in the district, as in Jhelum lately, chiefly owing to the exertions of Báwa Khem Singh of Kallar.

The following table shows the number educated among every 10,000 of each sex according to the census returns of 1881 and 1891 :--

		Rural pop	oulation.	Total population.			
Education.		1881.	1891.	1881.	1891.		
MALES	Under instruction	176	able.	198	195		
MALES	Can read and write	356	Detail not available	554	769		
FEMALE	Under instruction	5 <sup>.</sup> 8	il not	<b>3</b> ·9	18 <sup>.</sup> 9		
TERALE	Can read and write	8.4	Deta	20.6	<b>4</b> 0 <b>4</b>		

98

### CHAP. III.-THE PEOPLE.

Details.	Во	y8.	Gi	rl <b>s.</b>	Chapter IIL, C. Social Life.
Detaile.	1881.	1891.	1881.	1891.	Distribution of the population accord- ing to education.
European and Eurasians Native Christians	87 	} 264	{ 142 	} 325	
Hindús	1,339	2,399	299	55	
Musalmáns	3,373	3,651	130	249	
Sikhs	799	1,193	869	40	
Others	3	44		4	
Children of agriculturists* ,, of non-agriculturists	2,721 2,880	7,551		673	

\* Statistics of the number of girls who are the children of agriculturists or non-agriculturists have not been recorded.

There are five presses in Ráwalpindi as follows :---

Presses.

99

(1). The "Gulshan-i-Punjab." This was started by Buta Mal, a book-seller, in 1882. It is a lithographic press and is employed mostly in printing off books, notices, forms, &c.

(2). The "Egerton Press," which was started in 1880 by Naráin Dás who has since died, and has been succeeded by his younger brother Jiva Rám. It is a lithographic and English typographic press and is employed in printing notices, forms and newspapers. It issues the following papers :--

- (i). The "Punjab Times," a small English advertising sheet, bi-weekly (every Wednesday and Saturday). Its circulation is said to be about 300 copies.
- (ii). The "Tájul Akhbár," a small vernacular paper, every Saturday, circulation about 350 copies.
- (iii). "Tiger and Sphinx," is issued monthly. It is a military paper and is edited by Military Officers. Its circulation amounts to about 1,300 copies.

(3). "The Victor Press." This was started in 1890. It is a lithographic and English typographic press. Printing is done both in English and vernacular. It is chiefly employed in printing notices, forms, &c. The proprietor is Lála Gobind Pershád.

(4). "The Frontier Exchange Press" is a lithographic and English typographic press. It was started by Mámunji in 1889, and is employed in printing notices, &c.

(5) The "Star Press" was started in 1883. It is an English typographic press, printing notices, forms, &c.

100

#### CHAP. III.-THE PEOPLE.

Chapter III, C.

Indigenous schools are noticed in Chapter VA.

**Social Life.** Native Samájes.

There is a branch of the "Arya Samáj" in Ráwalpindi city, which meets every Sunday. It was established in September 1877. Its members regard the Vedas only as of great anthority, and are more or less pure theists, and lay great stress on the learning of Sanskrit.

Since 1893, the "Arya Samáj" here, like the parent Samáj at Lahore, has been divided into two parties, one of which considers the use of meat objectionable and the other not. The members of both parties hold their meetings separately.

There is also a branch of the "Wachár Sabha" known as "Aluwália," which meets every Sunday. This was started in 1881, and has for its object the improvement of morals and extension of knowledge.

The "Sajjan Sabha" is partly a charitable, partly a religious society, founded in Ráwalpindi in November 1881, by Bhagat Jawála. Charity is disbursed at its head-quarters to all demanding it, for which purposes collections are made among its richer members. This is now well known in the city.

The "Guru Sikh Singh Sabha" was established in July 1883. This recognizes Guru Govind Singh as the founder of their religion. This meets every Sunday, and has for its object the conversion of other Hindús into Sikhs, and exaltation of the Sikh religion.

A number of immigrants from the neighbourhood of Bhera in the Shahpur district, have settled in the Ráwalpindi city, and have formed a society among themselves known as the "Sukhdait Sabha Bharochia." This was established in 1883, and is a kind of mutual improvement society. This prints a report of the doings of its members and of the society every three months.

The Anjaman-i-Islámia, Ráwalpindi and Murree. This was established in 1893, and is partly a charitable and partly a religious society. The Anjáman meets for the disposal of business, usually once a quarter, or oftener if the state of the business so requires.

Poverty and The question of the wealth and poverty of the people wealth of the people is far too large a one to be discussed in a single paragraph.

All that need be said here is, that the district has made enormous strides in prosperity since annexation, and that in general the zamindárs of the district, though not rich, are wellto-do in their station, and the tract is not over-burdened with debt. The artizans of the towns are poor, as these are in most towns. Those in the villages depend almost entirely on the harvest, as they are usually paid in kind.

1.

### CHAP. III. - THE PEOPLE.

## 101

The license-tax and the income-tax have not affected any Chapter III, D. large proportion of the inhabitants, but the statistics of incometax are given below for the five years ending 1893 :--

Poverty and wealth of the people.

Parts.		Assessment.		1889.	1890.	1891.	1892.	1893.	
I.	{	Number taxed Amount of tax	•••	80 3,573	80 3,513	92 3,808	89 3,496	90 3,712	
II.	٤	Number taxed Amount of tax	 	1 2,188	1 2,187	1 2,898	2 3,083	1 42	
ш.	{	Number taxed Amount of tax	•••	 		•••		•••	
IV.	٤	Number taxed Amount of tax	 	1,422 30,587	1,614 36,941	1,532 33,070	1,417 31,879	1,478 33,112	
Total	٤	Number taxed Amount of tax	•••	1,503 36,348	1,695 42,641	1,625 39,776	1,508 38,458	1,569 36,866	

Note :- These figures are taken from columns 9 and 10 of the Income-tax Administration Report.

The figures are for financial year and not for agricultural year.

Table No. XXXIV gives statistics for the license tax for each year since its imposition.

### SECTION D.-TRIBES AND CASTES.

The principal tribes of the district may be classed as follows :--

Statistic	s and
local distri	ibution of
tribes and	castes.

Caste or tribe.				Number.	Caste o	Caste or tribe.				
Awán				129,812	Satti			9,444		
Arora	•••			13,520	Kethwál	•••		1,834		
Biloch, 8	ċc.		·	737	Dhaniál			8,327		
Bhatti	••••			31,432	Sayad	•••		21,427		
Pathán	•••	•••	,	39,151	Shekh	•••		23,157		
Jat				23,863	Gujar	•••		35,854		
Janjua	•••			13,363	Gakhar	•••		7,714		
Chohán				6,844	Moghal			33,103		
Rájpút	•••		•	142,864	Máli	•••		48,324		
Dhúnd				18,278						

î

۷

3

#### CHAP. III.-THE PEOPLE.

**Chapter III. D. Tribes and Castes** Statistics and castes. Statistics and castes. Tribes and castes. The chief social distinctions observed are those of Sahú and zamíndár. The use of the term Sahu is entirely dependent on the tribe; the poorest coolie belonging to certain hocal distribution of tribes would be recognized as a Sahu; the richest zamíndár not belonging to one of these could not call himself so, and would not attempt to. The origin of the term is not very clear. It has been explained as derived from the word "asl," and that "Sahu" means a man of an asl khándan, but the derivation is given for what it is worth only. The term is much more commonly used in the eastern than in the western portions of the district. The Gakhars and Janjuás are pre-eminently Sahu,

Dhúnds, Dhaniáls, Kethwáls and Sattís, all hill tribes, also claim to be Sahús.

and all the tribes claiming to be converted Rájpúts call them-

The zamindár almost always cultivates his own land; the Sahu often does not, never if he can help it, but the great majority are now obliged to do so by their circumstances. The term means, as nearly as possible, of "gentleblood."

To take the tribes in detail :-

The Awans.

The history of the Awán tribe has been already given in the Settlement Reports of the Shahpur and Jhelum districts, paragraph 73, page 36, and in Griffin's Punjab Chiefs, pages 521, 561, 563, 570, and 571. They are numerically very important in this district, and are to be found in every tahsíl, but are strongest in tahsíl Pindigheb, in the north-east, round Jand, and in the Jandal iláka. The Awáns of that tract belong chiefly to the Kutbshahi Division. Awáns, as a rule, will not give their daughters in marriage to any but Awáns.

The Golrás, who own a number of villages in the Ráwalpindi tahsíl, north-east of Ráwalpindi, including the well-known village of Golra, are Awáns. They do not bear a good character even now, and Colonel Cracroft in his report speaks of them thus:--

"They levied black mail on the road south of the Márgalla, and are one of the most marauding tribes in the district." They are not nearly as industrious as the other branches of the tribe.

The Awáns in general are good and hard-working cultivators, and their villages are usually prosperous and well-to-do. Awáns have been recorded as proprietors of 32 villages in tahsíl Pindigheb, of 14 in tahsíl Attock, 42 in tahsíl Gujar Khan; or 88 in all. The principal branches of the Awáns found in this district are Kutbsháhi, Bugdiál, Chechi, Sadkál, Saidán, Koreshi.

102

selves so.

CHAF. III.-THE PEOPLE.

The Khattars claim a common origin with the Awáns, but the **Chapter III**, D. Awáns repudiate the connexion. The Awáns occupy a high, but not the highest place in the social scale among the tribes of the district. The principal men of the Awán tribe in 1837 were as follows :--Chaudhri Muhammad Ali of Chúhr Harpál, Mawáz Khan of Mári Kanjúr, Lál Khan of Kot Chajji.

The Biloch element is unimportant in the district, and does Biloch. not require discussion.

Bhattis.

Patháns.

The Bhattis are found in the Gujar Khan tahsil. They B claim to be, and are generally, acknowledged as Rájpúts, but they do not occupy a high position, but are good cultivators Bháttis own nine villages in tahsil Ráwalpindi. In tahsil Gujar Khan, where they own many more, they are included with other Rájpúts.

There are two Pathán settlements; one in the north-west corner of the district at and round Makhad in the Pindigheb tahsil, is of Sagri Patháns, a branch of the Bangash Khel, allied to the Khattaks; the other is in the Attock tahsil, chiefly in the Chhachh iláka, allied to those of Yusafzai, on the opposite side of the Indus in the Pesháwar district. The country lying between these two settlements of Patháns on the banks of the Indus is occupied by Khattars and Kutbsháhi Awáns. Colonel Cracroft believed that these Patháns came in with Mahmúd of Ghazni, at which time the Chhachh plain was being slowly reclaimed from the river Indus. The word Chhachh in fact is said to be derived from Chhechb, a Pukktoo word, meaning "island" or "swamp." The Patháns of Chhachh and Burbán, however, now appear to be a mixed tribe. They are generally good cultivators; they do not differ much from their brethren across the Indus, and have no subdivisions worth recording.

The chief man of the Sagri Patháns was Ghulám Muhammad Khan, always known as the Khan of Makhad. He was a man of considerable influence and of strong character. He died in 1887 and was succeeded by his son Fakír Muhammad Khan who also died in 1890, leaving an only son, named Sher Muhammad Khan, who was born on 1st January 1877, and is now a ward of the Court. Fakír Muhammad Khan did not bear the same high character which his father did. He was at bitter feud with the Paráchás of the town of Makhad.

Among the Attock Patháns may be mentioned Mír Alam Khan, of Ghúrghashti, who received a *zamindári inam* of Rs. 150, died in May 1892, and was succeeded by his grandson Najab Khan, Muzaffar Khan, of Malk Mala, Amír Khan, of Waisa, and Akbar Khan, of Burhán. Ali Akbar, of Yásín, is also a prominent man, but his character is not very good, and he is litigious and deceitful. The subdivisions of Patháns,

## 104

### CHAP. III.—THE PEOPLE.

Chapter III, D. according to the census of 1891 are shown in the following Tribes and Castes. table :---

Patháns.

Name.	Number.	Name.	Number.
Pathán Afrídi ; Bábar Dandzai Dotanni Gandapur Gandapur Gigiáni Gigiáni Isot Khalil Khalil Khalil Khattak Khagiáni Mishwáni Mishwáni Mulagori Maskhel Niázi	$ \begin{vmatrix} 176\\ 115\\ 95\\ 59\\ 16\\ 1,030\\ 4\\ 373\\ 2\\ 2\\ 2\\ 2\\ 4\\ 4\\ 574\\ 22\\ 428\\ 428\\ 428\\ 7\\ 1,405\\ 47\\ 512\\ 17\\ 519\\ 331\\ 331\\ \end{vmatrix} $	Safi Shinwári Shiráni Shiráni Suri Tarklani Turín Turín Turín Utmankhel Vazir Warding Yusafzai Dilazak Gadun Kheshgi Shilmáni Swáti Urmur Miscellaneous	$\begin{array}{c ccccccccccccccccccccccccccccccccccc$

Patháns have been recorded as owners of 7 villages in Pindigheb, and of 48 villages in tahsíl Attock. Ghazan Khan, a Pathán, well known for his loyalty, and who did good service in connexion with the Patna-Sitára plot, was recorded as proprietor of a fine estate in tahsíl Kahuta; granted to him in reward for his services. He has since died and been succeeded by his son, Ibráhím Khan.

Nore.—Mír Alam Khan, of Ghùrghashti, died in May 1892 and was succeeded by his grandson, Najab Khan. Asaf Khan, of Malk Mala, died in May 1891, and was succeeded by his son, Muffazar Khan.

The principal settlements of Paráchás are at Makhad and Attock, both on the Indus. They are a race of traders, whose transactions extend to Turkistán and the Khánates. They are converted Hindús, and seem to be much the same as Khojás. They have no peculiar customs and no subdivisions worth mentioning. The settlement at Attock is not flourishing, owing to the diversion of trade by the construcsion of the Attock bridge. They have no men of any note.

The Jats in this district are strongest in tabsil Gujar Khan, of the total area of which they cultivate nearly a third. They are also found in the Ráwalpindi and Kahuta tahsils.

The Jats of this district may be roughly described as the low caste agriculturists, who have not the courage, or who do not care to claim a Rájpút ancestry. It is not very clear when they came into this district, or whence; though it is certain that they are all converted Hindús, and must have -1

Jats.

Puráchás.

Э

#### CHAP. III.—THE PEOPLE.

come originally from the east, if they are not aboriginal Chapter III, D. tribes or their descendants. It need hardly be said that, physically and in appearance, no difference can be discerned Tribes and Castes Jats. between the ordinary Rajpút and the ordinary Jat. Probably the zamindárs mentioned in paragraph 324 of the Ráwalpindi Settlement Report include the tribes that are now returned as Jats, though other tribes that have now claimed to be Rájpúts are also included. The Settlement Officer's remarks in that paragraph were probably true twenty-five years ago, but now every agriculturist could give his particular tribe. The Jats are excellent cultivators. Malliárs take the first place, and after them come the Jats. There are no subdivisions of sufficient importance to be shown separately. In social position the Jat is at the bottom of the agriculturists' scale.

Jats have been recorded as proprietors in 26 villages in tahsíl Gujar Khan. They, however, own much land in villages in which they are not the principal proprietors. The following have been included as Jats in this district, Ahír Hún, Bains, Lulhál, Bagwál, Kamiál, Jatál.

Janjuás rank next to the Gakhars in this The district in the social scale. There are not many families of this tribe in the district. The principal Janjua settlements are at Kahuta and in some villages near the extremity of the Khairi-Murat range. There are many more in the Jhelum district; and the history of the tribe will be found in the Jhelum Settlement Report, Part I, Section I, paragraph 47, and in Griffin's Punjab Chiefs, pages 602-606. They are very proud of their ancestry, make good soldiers, but bad agriculturists. They are usually addressed as "Rája," and stand very high in social rank. Their widows do not re-marry, and they only give their daughters to Janjuás or Saiads. There are no subdivisions which call for special mention. The Janjuás are a Réjpút tribe, and traces of Hindu origin are to be seen in some of their marriage customs. According to popular legend, the Janjuás, who are first mentioned by Báber, once held the whole of the Pothowár country, until driven out by the Gakhars. They are mentioned by Báber as having held the country between Bhera and Niláb, the cultivators being Jats and Gujars.

Alla Ditta Khan, Dulál, a man of good character and of considerable influence; and Ali Mardán Khan and his nephew Burhán Alia, son of Bákar Khan, who was murdered in 1882, of Mator, are the heads of the principal Janjua families of the district.

Choháns only own four villages in the district, and do Choháns. not require special mention here.

A large number of the tribes of the district claim to be of Rájpút origin, but it is not always quite clear which are Rájpúts and which Jats.

Janjúas.

105

Rájpúts.

## 106

#### CHAP. III.-THE PEOPLE.

Chapter III, D. Tribes and Castes. Rájpúts. The following table, however, gives the subdivisions as accepted for the purposes of the census of 1891; but allow-ance for errors must be made as regards the figures, as noted in the Census Report. The principal Rájpút tribes will now be discussed separately :--

0		••	٠	•		n		٠	1.	
δ	uba	u	28	ions	0t	ĸ	a	n	uts.	

				Guotectoton	<b>507 Ita</b> jpa <b>to.</b>			
	Na	me.		Number.	Name	•		Number.
Atrás Bagri Bhakrál Bhatti Chandel Cháubán Ohhib Dbaniál Dhodi Dudwál Gaura Ghorewá Golera Gondal Jadu	····	me.		Number. 89 1 8,761 31,432 4 6,844 512 8,327 163 5 52 7 14 819 13	Name. Kaloch Khetwál Khoja Minhás Manj Mekán Náru Pathánia Pathiál Punwar Ragbansi Ránjha Rathor Salahria Satti Siál	· · · · · · · · · · · · · · · · · · ·	···· ··· ··· ··· ··· ··· ···	Number. 2 1,834 12 5,224 8,965 8 (684 3 20 3,102 15 236 38 133 9,444 440
Janjua Jaswál Joia Kaniál Katil	···· ···· ···	···· ···; ····	···· ··· ···	13,366 4 2,236 1	Tiwána Tunwár Miscellancous Total Rájpúts	···· ···· ···	••• ••• ••• •••	6 84 39.962 1,42,864

Johdrás.

The Maliks of Pindigheb now enjoy chahárams in 26 villages, amounting to Rs. 2,701, and other similar grants amounting to Rs. 800, and have besides a jagir in perpetuity of the village of Notheh amounting to Rs. 844. They have a preponderating influence in Pindigheb, but the uncle, Aulia Khan, and nephew, Nawab Khan, are not on good terms, and much quarrelling and litigation takes place between them. Since this was written Nawáb Khan has died.

-----

Their influence in the tabsil is so great that native officials who do not please them are likely to find themselves very uncomfortable.

The four principal branches of the family are those set-tled at Pindigheb. There are Maliks of Pindigheb who are the heads of the family; the family of Dandi and Langriál, that of Kamliál and that of Khunda. They are a strong, high-spirited race, much given to hawking and field sports of all kinds; neza-bázi being much practised among them and the Maliks especially, and Itbár Khan and Jahán Khan of Khunda are great horse-breeders, and are seldom without several good animals. They are, however, very quarrelsome and litigious, and when their position allows it, tyrannical and overbearing. The relations between Johdra proprietors and their cultivating tenants are generally very much strained.

### CHAP. III.—THE PEOPLE.

Aulia Khan, of Pindigheb, is a man of strong character, but quarrelsome and overhearing. Itbár Khan, of Khunda, who succeeded his uncle Abdulla Khan, a man held in very high estimation, has produced very different impressions on different officers with whom he has come in contact. Suffice it to say that he has in no degree succeeded to the reputation, although he has the position of his uncle. Jahán Khan, another member of the same family, also of Khunda, bears a very high character. Allayár Khan, of Kamliál, is not a man of much mark. The Khunda Johdrás are still, as in Colonel Cracroft's time, the best specimens of the Johdra race. The Johdra tribe has been recorded as owning 61 villages in tahsíl Pindigheb.

The Ghebás inhabit the western portion of the Fatehjang ( tahsíl, and are thus near neighbours of the Johdrás, with whom they alternately intermarried and fought; the latter pastime being the one most frequently indulged in. The marriage of Mallik Aulia Khan with the daughter of Sirdár Fatteh Khan, of Kot, the head of the Ghebás, some 25 years ago, coupled with the separation of the Fatehjang tahsíl from that of Pindigheb, has done much, however, to close the bitter blood fend which previously existed between the two tribes. The Ghebás belong to the Tiwána family, and an account of them is to be found at page 535, et seq of Griffin's Punjab Chiefs.

They very much resemble the Johdrás, and are perhaps even fiercer and more prone to quarrels. Not only had they bitter feuds, with both Johdrás and Alpiáls, but some of the principal Gheba families have even more determined blood feuds among themselves.

Sirdár Fatteh Khan, of Kot, who died in February 1894, was the chief of the Ghebás. He had magisterial powers for a long time and ruled the country round Kot with a rod of iron, his position as chief of the Ghebás, coupled with the magisterial powers granted to him, gave him enormous influence in his own immediate neighbourhood. He was a man of very strong character, had been loyal to the British Government in trying times, and lived very much at his own home. He had no sons and was allowed by Government to adopt his nephew. He was a great horse-breeder, and always had a large number of horses in his stable, and a great many sowárs, trained to carry lance and sword in his employ. His nephew and heir Ghulám Muhammad Khan having predeceased him, Sirdár Fatteh Khan has been succeeded by his grandson Muhammad Ali Khan, son of Ghulám Muhammad Khan.

Colonel Cracroft mentions that Budha Khan, of Mallál, was an opponent of Sirdár Fatteh Khan's. This feud has not died out, and the Mallál family, now headed by Fatteh Khan, Mallál, a man of good repute, are still at enmity with the Sirdár. Ghebás.

### CHAP. III.-THE PEOPLE.

Chapter III, D. Tribes and Castes. W Ghebás. K

108

Budha Khan, Mallál, was concerned in the murder of Sirdár Fatteh Khan's Kot, father at Pahag, in roturn for which Sirdar Fatteh Khan annihilated the family of Budha Khan, leaving only Budha Khan and his grandnephew to represent them.

The murder of Muhammad Khan, Fatteh Khan's father, was in retaliation for the still older murder of Ghulám Muhammad Khan, chief of Pindigheb, slain by Muhammad Khan, so that the quarrel is "a very pretty one as it stands."

### Colonel Cracroft's description of the affair is as follows :----

"The tract was again given to Sirdár Atar Singh, Kalawala, who this time was determined to get rid of one of the most troublesome of the subjects of the Mahárája. He invited Ráe Muhammad Khan, loaded him with presents and honors, and immediately left for Pesháwar. On his return six months after, he invited the Ráe to the Fort of Pahág, situated about a mile from his hereditary seat, Kot. With the recollection of his former reception fresh in his memory, Ráe Muhammad Khan would not listen to the advice of his retainers and friends to take an escort, but went to the Sirdár with only a couple of followers. Scarcely had he set foot inside the fort, when he was attacked by Budha Khan, Mallál and others, and cut down. His son lived to avenge this treacherous murder by the wholesale slaughter of Buddha Khan's family, leaving only the latter and a young nephew, who are still alive, and are, as may be supposed, the bitter enemies of the Sirdár."

They cannot now openly attack each other, but it is very doubtful that they like each other any the better for that. Sirdár Fatteh Khan is, however, now by far the most important and influential of the two. Other prominent members of the clan are Nawáb Khan, son of Mihr Khan, of Dhurnál, and Aulia Khan, son of Jahán Khan, of Shahr Ráe Sadulla.

The Gheba tribe has been recorded as owning 50 villages in tabsil Fatehjang.

The Alpiáls inhabit the country on the banks of the Soán in the southern portion of the Fatehjang tahsíl. They came to this district about the same time as the other Rájpút tribes, and seem to have wandered through the country now contained in the Khusháb and Talagang tahsils before finally settling down in their present home. There are still traces of their Hindu origin in their marriage ceremonies, as is the case with many of the Musalmán Rájpúts of this district. They are a bold, lawless set of men, of fine physique and much given to violent crime, and withal are good cultivators. The principal family of Alpiáls is that of the Chaudhrís of Chakri. Chaudhri Ahmad Khan, son of Chaudhri Sher Khan, a quiet unassuming man of good character, has

Digitized by Google

Alpiáls.

ν

#### CHAP. III.-THE PEOPLE.

succeeded to the principal honors of the family, but Nádar Chapter III, D. Khan, his relative, a typical Alpial, of strong passions and Tribes and Castes. violent temper, is probably the more influential of the two.

Alpiáls.

Dhúnds.

109

The Alpiáls own five villages in tahsil Fatehjang.

The Dhúnds are a hill tribe of Rájpút origin, like the Sattís, Kethwáls and Dhaniáls. They hold the northwestern portion of the Murree hills, and also a portion of the Hazára district. Sir Lepel Griffin considers it doubtful whether they are of Hindu origin, or whether they emigrated from Hazára. They themselves claim to descend from Abbás, the paternal uncle of the prophet, but they also claim to be of Rájpút origin. An account of the tribe is given at page 593 of Griffin's Punjab Chiefs.

These hill tribes, whether located in the Murree and Hazára hills, the hills south of the Pír Panjál in Ráwalpindi and towards Bunher, whether Hindu or Muhammadan, seem to have a common origin. The Dhúnds are of fair complexion though not of very five physique, but like all highlanders can undergo much fatigue in their own hills. They have much pride of race, but are rather squalid in appearance; the rank and file are poor, holding little land, and depending much on their flocks and herds for a livelihood. All the hill tribes have a great dislike to leaving their hills even for a short time, especially in the hot weather, and they are unable to sustain the heat of the plains at such seasons. Almost all have a winter and a summer residence, going up with their cattle as high as they can manage during the hot months, returning to the valleys for the cold weather. They stand high on the social scale, being classed as Sahús. The Dhúnds do not bear the best character among the hill tribes, and are generally accounted rather deceitful and untrustworthy.

Their principal men are Mansabdar Khán, of Phulgirán, former!y a Tahsíldár and now a Sub-Registrar of Kahuta. \*Dádan Khan, a very respectable lambardár of Dewal, and Samandar Khan of Sihanna. Except Mansabdár Khan, however, they are not any of them men of any means of much prominence, and tribal feeling among the Dhúnds is not very strong and does not cause them to have much respect for their chiefs. In fact they have a very strong feeling among them that "one Dhúnd is quite as good as another." The Dhúnds have been recorded as owning 42 villages in tahsíl Murree and two in tahsíl Ráwalpindi.

The Jasgáms are a smaller hill tribe inhabiting the small valley north-east of Kahuta. They very much resemble the Dhúnds in character and physique, and claim kindred with them.

Jasgáms.

They own sixteen villages in all.

<sup>\*</sup> Note.-Dádan Khan has very recently been murdered.

#### CHAP. III.-THE PEOPLE.

**Chapter III, D.** The Sattis are the largest and most important of the hill tribes and Castes. They occupy the hills in the Murree tahsil, south of those occupied by the Dhúnds, and also the hills, including the great Narrar mountain in the north-west corner of the Kahuta tahsil.

They are probably of the same descent as the Dhúnds, who pretend to look down on them, and in physique and general characteristics are similar to them, but they are distinctly of a superior class. They make excellent soldiers, and in some regiments are now much sought after as recruits. The Dhúnd's theory of the origin of the Sattís is that their progenitor was the illegitimate son of one Kalu Rái, an ancestor of the Dhúnds, by a slave girl, that he was born at the foot of the Narrar mountain and abandoned by his parents who had lost their way, and was found three days afterwards by a fabulous Brahman who called him sat (or penance), whence Satti.

The Sattis absolutely repudiate this geneology, and they are generally accepted as Sahús, and of the same social status as the other Rájpút hill tribes, and in sincerity and general character they are distinctly the superior of the Dhúnds, who are deceitful and ill-conditioned. The principal men of the Satti tribe are in the Murree tahsíl, Panid Khan, son of Búra Khan, of Chojána, who was held to have shown loyalty with his tribe in the troubles of 1857, when the Dhúnds attacked Murree; and in Kahuta, Kurbán Ali Khan, grandson of Zabardast Khan, who is now a Subedár in one of the regiments of the Frontier Force, and Jahándad Khan, his uncle, both of Kamra. Tribal feeling is much stronger among the Sattis than among the Dhúnds, and they hold together and look up to their headmen more.

Sattis have been recorded as owning seventcen villages in tahsil Murree and thirty in tahsil Kahuta.

Kethwál.

The Kethwáls, who claim with considerable reason to be the oldest settlers of the four chief hill tribes, now only occupy the *iláka* of Charihan immediately west of the Satti country. They resemble the Sattís more than the Dhúnds. They have an old tradition to the effect that, at a time when they held the whole of the Murree hills, one of the women, named Abh, eloped with a man to the other side of the Jhelum. Nearly all the able-bodied men of the tribe went in pursuit. They came to a frozen lake which they mistook for hard ground, and settled down upon it for the night and lit their fires; this melted the ice, and they were all engulphed. In the meantime the Dhúnds came down upon their undefended homesteads, and destroyed what remained of the tribe. Hence this proverb of—

Abh loro-to

Sabh chhoro.

"Go in search of Abh and give up all."

#### CHAP. III.-THE PEOPLE.

The Kethwals bear a better character for uprightness and Chapter III, D. straightforwardness than the Dhúnds. Their principal men are, Tribes and Castes. Báz Khan and Sirdár Khan, lambardárs of Charihau. Kethwáls.

Kethwals have been recorded as owning five villages in the Murree tahsil, but of these one, Charihan, covers a very large area.

The Dhanials inhabit the south-west corner of the Murree tahsíl, and a few adjoining villages in the Ráwalpindi tahsíl. Their physique is fine, generally superior to that of the other hill tribes, and they give many recruits to the army. They are, however, somewhat quarrelsome and turbulent. They are much of the same type as the Sattis and Kethwals; but esteem themselves, with the Dhunds, superior to either, an opinion in which they find few outsiders to agree. They have no very prominent chiefs, but Kásim Khan, of Cherah, and Namána Khan, of Karor, are among their most prominent men.

Dhaniáls own 12 villages in tahsíl Ráwalpindi, and 13 in tahsíl Murree.

The Budháls and Bhakráls are two large tribes chiefly found in Gujar Khan and Kahuta. They do not, in appearance, in moral qualities or otherwise, as far as the writer knows them, differ from the mass of agriculturists that cultivate the Pothowar plain. The claim of the Budhals to descent from the Prophet's son-in-law is utterly unfounded. They and the Bhakráls most probably came across the Jhelum from Jummoo territory into this district. They have no very certain traditions as to their origin. The marriage of widows is looked upon with some disfavor among them.

The Garwals claim to be a branch of the Janjuás, and descendants of Rája Mal; a brief note concerning them is given at paragraph 340 of Colonel Cracroft's Ráwalpindi Settlement Report. There is no reason for disbelieving the tradition. They are a fine sturdy race, decidedly superior to the ordinary Rájpúts. They dwell in the eastern half of the Kahuta tahsíl, in the hilly country called the Kahru ilika situate along the Jhelum, south of the Narrar hill. Socially they hold much the same position as other Janjuás. The remarriage of widows is disliked by them. Their chief men are Ali Mardán The remarriage of Khan and Burhán Ali Khan mentioned above as Janjuás.

The Saiads are much the same as the Saiads of other districts. Many of them cultivate their own land, but they are the worst possible agriculturists. They are, however, very influential with the Musalman population and the tribes of the highest rank. The Gakhars and Janjuás are always ready to give their daughters in mar-riage to a Saiad. They are found in all parts of the district. The principal men among the Saiads of this district are :- Pir Lál Sháh of Dhullián, tahsil Pindigheb, who is one of the most

111

Dhaniáls.

Budháls.

Garwáls.

Saiads.

1

#### CHAP. III.-THE PEOPLE.

Chapter III, D. influential Saiads in the district. The disciples of the Pirs of Dhullián are to be found in many trans-Lidus districts, and Tribes and Castes. even in Cabul. The Pir of Ziárat Sháh, Rahmatulla, is also well known. Pir Ghulám Jáfir, son of Pir Chan of Makhad, a great rival of the Sagri family of Ghulám Muhammad Khan of Makhad, was another influential man. He died in January 1893, leaving a son who is a minor.

> Mahdi Sháh, of Sang-Jáni, Honorary Magistrate of Ráwalpindi city, was a man who deserves mention as a loyal and useful native gentleman, who gave assistance to the district administration whenever opportunity offered. (He died in October 1887 and was succeeded by his son Amir Haidar Shah in the inam, jágír and lambardári and Honorary Magistrate). Pír Sadr Dín, of Rattá Hotar, is also an Honorary Magistrate and a well known Saiad. Mohsan Ali Shih, of Jhang-Sayadan, though somewhat eccentric, is a thoroughly well disposed Saiad gentleman who is much thought of by the people.

> Saiads have been recorded as owning 39 villages in tahsíl Ráwalpindi, 10 in Pindigheb, 8 in Attock, and 2 in Gujar Khan ; in all 59.

> Shekhs only own six villages in this district, all in tahsil Attock. The tribe has no importance here, and need not be discussed at length. A great many of the Shekhs of this district are in Government employ. They have one prominent man among them, Muhammad Alam, of Háji Sháh, near Attock, a useful zamíndár who bears a good character.

> The Khattars of the district are an important tribe, and their numbers appear to have been underestimated at the last census.

> Khattars always claim to be descended from the same stock as Awáns, i.e., from Kuth Sháh, supposed to have come into India with Mahmúd of Ghazui, and probably some of them returned themselves as belonging to that tribe.

> They claim to be descendants of Kuth Shah's youngest son, who established himself at Nilab on the Indus, where the tribe maintained its position for many years. It was at last driven out in the 12th century by a Hindu tribe, but its chief Khattar Khan, returned with the army of Shahab-ud-dín, and recaptured Nilab, from which time the tribe took its name of Khattar from him and spread over the open country between the Indus and the Khairi-Múrat hills as far as Ráwalpindi, dispossessing Awans and Gujers. This is the usual account given of their origin, it is not very clearly proved, but they do probably come from trans-Indus, although, as remarked by Colonel Cracroft, they have certain customs which seem to point to a Hindu origin. Their claim to be a branch of the Awáns is not admitted by the Awans, who will not give their daughters to Khattars in marriage.

Shekhs.

Khattars.

#### CHAP. III.-THE PEOPLE.

The Khattar tribe now inhabits the country north and Chapter III, D. south of the Kála Chitta range, from the Indus up to the boun-Tribes and Castes. dary of the Ráwalpindi tahsíl, from Usmán-Khattar on the north Khattars. to the Khairi-Múrat range on the south. To the north their boundaries march with the Afghans of Attock, to the south with Ghebás, Johdrás, Awáns and Alpiáls.

Their character, twenty-five years ago, is thus given in Colonel Cracroft's Report :---

"The Khattars enjoy an unenviable notoriety in regard to The tract has always been one in which crime has crime. flourished, they are bad agriculturists, extravagant in their habits, keep hawks and horses, and are often backward in paying their revenue. They generally collect the rents in kind."

Their character has toned down very much since then. They are not so addicted to deeds of violence, and are daily becoming more civilized. Socially the Khattars hold an intermediate place. They rank below Gakhars, Awans, Janjuas, Jobdrás, Ghebás and the higher classes of Rájpúts, but above the Jats or zamindárs. They managed to keep on good terms with the Sikhs and enjoyed jágir and chaháram allowances from them. Their chief men at present are Nawab Khan of Dhrek, an old man of diminutive stature, and grasping and oppressive character.

Fateh Khan, who displayed loyalty in 1857, and who was the old head of the clan, left two sons, to whom would have descended a valuable patrimony; but they lost no time in dissipating the whole of it, and getting themselves hopelessly into debt by at once commencing a law suit about its partition. Of these the eldest Kále Khan was murdered by some of his tenants at Ráwalpindi in November 1893, and the younger, Khudadád Khan, died in September 1894.

Muhammad Hayát Khan, c.s.1., and the Wah family, are also Khattars.

Another important Khattar family is that of Gondal near Attock, now represented by Kázi Fateh Ahmad.

The Khattar tribe own 28 villages in tahsil Fatehjang, 12 large villages in tahsil Pindigheb, and 10 in Attock; in all 50 villages.

The Gujars are numerous in the district, but do not require any prolonged description here.

There are very few Gujars in the Murree, Fatehjang and Pindigheb tahsils. There are many Gujar villages in the northern portion of the Attock tahsil, and a few in the Rawalpindi, Kahuta and Gujar Khan tahsíls. The local tradition is that the Gujars of this district migrated from Gujrát in the time of Akbar. There are no subdivisions of the Gujars that They have no special customs. deserve separate mention. They stand low in the social scale, and occupy much the same

Gujars.

113

#### **UHAP. III. — THE PEOPLE.**

114

Tribes and Castes.

Gujars.

Chapter III, D. position as Jats. They are excellent cultivators. Their principal men are Chaudhri Saiad Muhammad and Mir Alam Khan, of Musa, in tahsil Attock. Ghulám Ali, of Palakhar, in Kahuta, was another man though of much mark. He died in 1893 and was succeeded by his son Fazl Iláhi, a minor. Hayát Khan, of Bhallar-Jogi, is also a well known Gujar who bears a high character.

> Gujars are entered as proprietors of 17 villages in Ráwalpindi tahsil, 31 in Attock, and 61 in Gujar Khan; in all of 109 villages.

Gakhars.

The Gakhars are by far the most interesting tribe and are essentially the gentlemen and aristocracy of the district. Their history has, as far as it concerns the general history of the district, been already given at page 47. As regards the claims of the Gakhars to have come into India from outside, and to be of other than Indian origin, one or two points are worthy of notice.

Old religious customs, obviously of Hindu origin, are still observed by the Gakhars, or were until within a very short period, such as customs at marriage of " Láwa-pherna and "Khári par baithána," and the Kázi and the Brahman are both present on such occasions. Further, it is curious that their headmen always call themselves "Rájás," and not by any other distinctively Musalman title. The name Gakhar too, seems to partake more of a Hindu than of a Persian or Arabic form.

It seems very doubtful indeed from whence the Gakhars came originally; but it is quite clear that for some considerable period, wherever they came from, they ruled over more or less of the whole tract between the Jhelum and the Indus, and however much their power has at any time been broken, or however depressed or even desperate their circumstances might be, they never abandoned their high claims, and always remained an important factor in troubled times, up to the days of the Sikhs.

In connexion with their claim to be of Persian origin, it is to be noted that some of the Gakhars are Shias, notably the Pharwála family. The Gakhars still bear many traces of their high descent in their bearing, and in the estimation in which they are held throughout the district. Though almost all in poor circumstances, they are as proud as ever of their name, and are emphatically the gentlemen of the district. They make first rate soldiers, in the cavalry especially, and in general no recruits are more approved of than true Gakhars. They are not, however, good cultivators, and the higher their descent, the less inclined they are for hard work, whatever their circumstances may be.

Mr. Ibbetson, in his Census Report, puts down the number of Gakhars at about 31,881, of which he says about half are to be found in the Ráwalpindi district. In the course of the enquiries made at settlement it appeared that there were only

### CHAP. III.-THE PEOPLE.

115

about 9,250 Gakhars in this district. The Census Report of 1891 gives the number to be 11,719. Possibly the cause of this difference is that given in paragraph 464 of the Census Report, *i.e.*, that many of them were returned belonging to other families as Moghal Kaiani, &c.; but, on the other hand, it is not likely that any true Gakhars, able to prove their descent, wonld claim to belong to any other clan. It is difficult to believe in the occurrence of such cases.

In this district there are six well known and important branches of Gakhars.

1. Admál-descended from Sultán Adam.

There are six chief families of this branch, i.e., the Admáls of the villages of Pharwála, of Mándla, Chaneri, Kaniat, Maniánda and Nára.

2. Sarangál-descended from Sultán Sárang.

The Saidpur family are the only well known representatives of this branch in this district. The chief families of this branch are to be found in Khanpur, in the Hazára district.

3. Firozál-said to be descended from Malik Fíroz.

The chief family of this branch is to be found in Sang, tahsil Gujar Khan.

4. Bugiál-said to be descended from Malik Búga.

The only family of this branch in Ráwalpindi resides in Shakarparián.

5. Hathiúl—said to be descended from Sultán Háthi, but there are no well known chief men of this family anywhere.

6. Sikandrál-said to be descended from Malik Sikandar.

There are very few of this branch in this district, and no well known families at all; they are mostly to be found in the Jhelum district.

In addition to these branches, the families of Gakhars mentioned above recognize Pahariál, Johdiál and Mangrál as true Gakhars; but they have no well known men among them, nor do they appear ever to have had.

These nine branches are generally recognized as true Gakhars; others, as Kainswal, Farmsiál, Sunál, Kul-Chandrál and Jandiál, call themselves Gakhars, but are not admitted to be such by the chiefs of the Admáls, Sikandráls and other unquestioned branches, nor do they appear at all able to give proof of their claims on this point, nor are there any very prominent families among them.

The chief men among the Gakhars in the Ráwalpindi district are-

Rája Karmdád Khan, of Pharuála Admál. This man is the head of all the Gakhars of the district, and is an Honorary Magistrate of the Bench in the town of Ráwalpindi. The

\*

CHAP. III.—THE PEOPLE.

Chapter III, D. Admáls of Pharwála, though much reduced in circumstances, are very much looked up to by all. Tribes and Caster.

Gakhaze.

Mirza Muhammad Akbar and Muhammad Banáris Khan, son of Mirza Wáris Khan, of Kaníat and Zamán Ali, son of Mirza Hashmat Ali, of Nára, are other notable Admál Gakhars. Hashmat Ali, of Nara, in bearing, appearance and manners, was a very fine specimen of a Gakhar gentleman. His reputation, however, suffered from the suspicion under which he labored of being connected with the "Háfiz's swindle" described on page 75. Sultán Khan of Chaneri was another man of mark. He died in January 1889 and was succeeded by his son Allahdád Khan.

The Admáls of Pharwála are always called Rája, the other Admáls are always spoken of as Mirza.

The Mándla family was once of great importance, but Nadar Khan, the then chief of this branch, joined in the outbreak in favour of Peshaura Singh, in 1853, and ruined the prospects of his family thereby. There is now no actual chief of this family, of which Ali Akbar Khau of Mándla is the best known representative.

The Gakhars of Pharwála enjoy a grant of Rs. 1,500 in the form of a *chaharam* in 34 villages on tahsíl Kahuta, which has risen to Rs. 2,155 with the increase of the revenue of these villages on re-settlement. The owners of these villages, Dhaniáls and Jasgáms, bitterly resent the form of this grant, and the *chaharam* is actually paid from the tahsíl to prevent contact between the Gakhars and these tribes. Many of the Gakhar chiefs, too, enjoy grants in various forms, *máfis* zamíndári ináms, and so on.

The Sárangál Gakhars are not so powerful in this district as in Hazára, and they rank, though very high, below the Admáls; the only important Sárangál family in Ráwalpindi is that of Saidpur.

Shahwáli Khan, who was its chief, was a very well known man. He was loyal to the British in troubled times, but was generally reputed to be the worst tempered and most quarrelsome man in the district. He was succeeded by Ali Akbar, who receives a zamíndári inám, but who is much indebted. The Sárangáls call themselves by the title of Rája, but it is not generally admitted to them, and Mirza is the title used in their sanade.

The chief Firozál family is that of Sáng. They are not in possession of any máfis or jágírs, but have good estates and are better off than most of the Gakhars of high family. They rank next to the Sárangáls. Buland Khan is their chief man, and he enjoys a zamíndári inám of Rs. 120. Many of this family, which is a very large one, are in Government service is various capacities, chiefly in the army.

#### CHAP. III.-THE PEOPLE.

The Bugiáls come next; their present head is Ali Madat Chapter III, D. Khan alias Sharf Khan. The Hathial, Sikandral, Paharial and Johdiál Gakhars, though recognized as true Gakhars, have no Tribes and Castes Gakhars. very prominent men among them, and are of much less importance than the branches mentioned above.

Of those not recognized by the Admáls and Sárangáls as true Gakhars, Fazaldád Khan, of Bishndot, calling himself Farmsiál, is a man of great respectability and some mark. He enjoys a zamíndári inám.

The Gakhars have been entered as proprietors of 27 villages in tahsíl Ráwalpindi, 11 in tahsíl Kahuta, and 24 in Gujar Khan; in all 62.

The Gakhars, as noted above, rank unquestionably firs<sup>t</sup> in the social scale, and are extremely proud of their ancestry; the Admál Gakhars of Pharwála form the pinnacles of the social pyramid. The Admáls, and some of the proudest of the other branches, will only give their daughters to a Saiad, or to one of their own tribe, and the men too always endeavour to marry Gakhar girls. The other branches are not quite so particular, and will occasionally intermarry with other tribes who are "Sahús." The daughters are kept in great seclusion, and the re-marriage of widows is not permitted.

The Admál and Sárangál Gakhars are very bad agriculturists, but some of the other less distinguished branches are adapting themselves better to their circumstances, especially in tahsil Gujar Khan. Although crushed by the Sikhs, and as far as all their chief families of highest descent are concerned, overwhelmed with debt and in great pecuniary embarrassment, they are very much looked up to by all the tribes of the district, and must be counted upon always to take a leading part.

The name "Malliár" appears rather to denote the occupation of the members than the caste to which they belong, or the tribe from which they have originally sprung. There can be no doubt that many of the Malliars of the present day are descended from an ancestor of some other tribe, who took to market gardening as an occupation. Nothing is known about their advent into this part of the country. Malliárs are fond of calling themselves by the name of some tribe higher in the social scale than themselves, as Awan Janjua. They are closely related to the Aráins, Mális and Bághbáns of the Eastern Punjab. They are excellent cultivators, the best in the district, and a large proportion of the irrigated lands are in their hands either as owners or tenants. They are scattered all over the district, with the exception of the Murree hills. Ranking first as cultivators, they rank lowest in the social scale of all agricultural tribes.

Malliárs have been recorded as proprietors of 19 villages in tahsil Ráwalpindi, they are, however, more frequently found as tenants than as owners, and they will always be found tilling the best lands only.

Málliars.

#### CHAP. III.-THE PEOPLE.

118

Chapter III, D.

Moghals.

The true Moghals of the district are very few in number. Such as there are, are descended from small Moghal settle-Tribes and Castes. ments left by the various invading Moghal armies. It is a curious fact that it has lately become the fashion among certain tribes, even of high social rank, to call themselves Moghals. Sattis, Ghebas and others do so, and it is said that even Gakhars have been known to, but it is very doubtful whether any true Gakhar who could prove his descent would ever do so. The Moghals are exceedingly conceited about their origin, and with very little They are not good cultivators, and are not much reason. thought of socially.

Arorás.

Tribal tion and garding riage.

The Arorás of Ráwalpindi are shop-keepers and traders. They are commonest in Ráwalpindi, Attock and Findigheb. The three Hindu tribes, Khatris, Brahmans and Arorás, divide the whole trade of the district between them. Numerically they are few.

There is little tribal organisation of any kind in this disorganisarules re-trict. Some of the tribes look up to their chief men more than intermar- others, but there is no actual authority recognized by any of the tribes as vested in any of their chiefs.

> As regards intermarriage between the various tribes :- Saiada do not give their daughters in marriage to any but Saiads, and only take women in marriage from tribes of the highest rank, Gakhars, Janjuás, and so on; Kurashis also only give their daughters to men of their own tribe. Moghals Moghals give their daughters to men of their own tribe, to Johdrás, Choháns and Awáns. Patháns give their daughters only to Patháns or Saiads. Awáns give their daughters to men of their own tribe, to Saiads or to Patháns, seldom to Khattars. Khattars give their daughters outside their own tribe, only to Patháns. Saiads or Gakhars. Alpiáls give their daughters to Ghebás, Awáns, and Sensrál Rájpúts. Ghebás give their daughters, outside their own tribe, to Khattars, Alpials, Saiads and Sensrals. Johdrás and Choháns only give their daughters, outside their own circle, to Khattars, Moghals and Awans.

Paráchás only give their daughters to Saiads and Paráchás

Dhaniáls give their daughters to each other, to Dhúnds, Kethwals, Gakhars, Saiads and Sattis, though when asked the question, they generally omit the Sattis. Dhúnds give their daughters to Kethwals, Dhanials, Sattis, Gakhars and Saiads.

Gakhars only give their daughters to Saiads outside their own tribe. Gujars only give their daughters to Saiads; but Gujars, of all the various gots or branches, intermarry with each other. Sattis marry their girls to Sattis, Dhunds, Kethwals, Gakhars, Saiads, Dulál, Garwals, Janjuás, Kaniáls, Sangáls, Sudars, Janháls and Jasgáms, all of which claim to be Rájpút tribes.

Jasgáms give their daughters, outside their own tribe, to Saiads, Dhúnds, Janháls and Sattis ; Janháls to Gakhars, Garwáls, Duláls and Saiads.

### CHAP. III. - THE PEOPLE.

Duláls (Janjuás) of Kahuta only give their daughters to Saiads or Admál Gakhars ; other Duláls include Garwáls within the circle, Garwals give to Gakhars, Saiads and Kahuta Duláls.

All the tribes are very much more particular about the rank and rules regarding of the tribe to which they give their daughters than about the intermarriage. rank of those from whom they take their own wives. The custom throughout is for each tribe to give its daughters only to those whom it looks upon as of superior or at least of equal rank, but it will generally take a wife from a tribe which it holds to be slightly inferior in social rank but of the same class.

At wedding feasts and at funerals, all neighbours and friends, without distinction of class or religion, assemble, more particularly, at funerals. Personal friendships are formed also quite independently of social status or of religion, and friendship is a virtue held in high esteem in this district. Musalmáns do not go to the funeral pyre with Hindús, but on all other occasions the people of this district, Hindú and Musalmán, mix very freely together. Among Musalmáns all are allowed to eat together, with the exception that others will not eat with sweepers.

The Hindús, as elsewhere, have much more stringent rules on this point, but none of them are peculiar to this district.

#### SECTION E.—VILLAGE TENURES.

At the Revised Settlement the 1,690 villages of the district have been thus classified according to tenures :---

90 Zamíndári (khális 40, bilijmal 50).

442 Pattidári.

1,158 Bhaiachára, of which 547 are divided into tarafs. As a matter of fact, it is, however, impossible correctly thus to classify many of these villages ; the constantly unsettled state of many parts of the district, and the complete break up of old forms, which was the result of the Sikh exactions in many villages, have rendered the system of tenure dependent on changes of recent date, and on incidental circumstances connected with the estate.

It is true to some extent of Ráwalpindi, as of other parts of India, that the village communities have to a wonderful degree preserved themselves even in the most troublous times ; but we do not find here the same old archaic forms that are to be met with further south.

Sikh exactions did more to break up old villages than any of the wars and invasions which preceded them. The Sikhs demanded their revenue, whether in kind or by cash appraisement, and if they could not get it from old proprietors, they put in new ones, and action of this kind naturally effected great changes in the form of village tenure as well as in the proprietary classes.

## Chapter III, E.

119

Village Tenures. Tribal organisation

Social intercourse.

Village tenures.

-1

[ Punjab Gazetteer,

CHAP. III.-THE PEOPLE.

Chapter III, E.

Village tenures.

We find a few villages still held on what is called a zamin-Village Tenures. dári tenure, but the numbers so classed has diminished from 165 at the last settlement to 90 at the present one. The tendency is for villages held on this tenure, first to change to pattidári as the number of owners increases, and the tendency of pattidári villages again is to change into bhaiachára, as the lands held by each sharer become more and more unequal as time goes on in value and in extent; thus we find the number of villages classed at last settlement as pattidári, or held on ancestral shares, was 540, whereas it is now 442.

Bhaiachára villages have increased in number from 969 to 1,158. The total number of villages shown at the first regular settlement was 1,674, increased to 1,690 at recent settlement by the subdivision of a certain number of villages into two new villages.

Proprietary rights under former Gov ernments.

Colonel Cracroft writes as follows on the effects of the constantly disturbed state of the district, and the Sikhs' conquest and subsequent exactions-

"Sufficient has already been stated in the second chapter to show that, from the oldest times, the district has been overrun by hordes of invaders, from the Greeks to the Afgháns. These invasions have left but few and very faint traces, for the district was not an alluring one to tribes impelled by the thirst for plunder and wealth to more distant lands. They swept through iŧ and disappeared, sometimes leaving a few settlers to perpetuate their memory, but more often disappearing without leaving a trace for history to record. The temporary desolation, the plundered houses, and deserted homesteads, were all things of the hour, and are now forgotten. And yet, perhaps, it would be incorrect to say that no trace at all is left of an ever-fluctuating existence, uncertain of peace even for a moment. It is to be discerned in the restless, fickle, and inconstant character of the population, and in the party spirit and state of faction, the blood fends and fierce enmities, which exist to the present day. These are worst in the western portion of the district, where for centuries no strong Government has existed capable of curbing the passions of the people. The rule of the Gakhars subordinate to the Moghal emperors reigning at Delhi did not extend beyond the Márgalla Pass, and the Khattaks exercised but limited authority. The Delhi emperors treated this as one of their outlying subahs, and held a nominal sway. The Gakhars reigned only as feudal lords, and they were at the mercy of successive invaders. They exacted tribute from some, and managed their estates or principalities fiscally. They also acquired rights in land, and now exist as part of the proprietary body of the district.

"The Sikhs supplanted the Gakhars. Their rule was a military despotism. They interfered largely with the landed tenures. Their aim was to exterminate all classes and families with any pretensions to ruling power, and their strongest measures were accordingly levelled against the Gakhars, and

#### CHAP. III.-THE PEOPLE.

all the gentry who shared with them in the management of the country. Their custom was first to grant a jágir, to resume it later, granting in lieu a chaharam, or fourth part of the assets or revenue, as the case might be, and ultimately to absorb the Proprietary rights chaháram, substituting for it an inam or two granted to the ernments. principal men of the tribe. This process was not effected without bloodshed and political commotions; but such has in turn been the history of the chief families of the district. The Sikhs were most powerful in the eastern part of the district. Accordingly, we there find the Jakhars exiles, or reduced to abject poverty; the Janjuás in receipt of comparatively small inúms, the Golrás almost extinct as a powerful clan; the Garwáls, Duláls, and Dhaniáls shorn of the greater part of their possessions, beholding strange people, Brahmins and others, pro-prietors of their lands. The Sikhs did not, as a rule, take the proprietorship of land into account at all. They simply looked to their revenue. If a proprietary body was willing to engage for the revenue on their terms well and good, the engagement was made with the headmen of that body, who generally received inims, and were always able, from the support they received from the Sikh officials, to obtain for themselves terms more favorable than the body of proprietors. If, for instance, the revenue was taken by appraisement of the standing crop, the lambardár, or mugaddam as he was then called, had his crop appraised at more favorable rates; and if there was a lease, he would often evade payment of the demand on his own land, or be let off with a nominal amount. The rest of the proprietary body was ignored altogether. If, on the other hand, the proprietors were refractory, the Sikhs did not hesitate to farm the estate, locate cultivators with all the rights of property, and expel the rightful owners. The result of this state of things in the eastern part of the district has been indescribable confusion in the tenures. On the annexation of the proviace to the British Crown, all the resident classes, whether original proprietors or not, at once came forward and engaged for the revenue; and it has been only by slow degrees that the proprietors have ascertained that the British Government recognizes rights in the soil, which the Sikh power ignored. In the western portion of the district, parts namely of the tahsils of Fatehjang and Attock, and the whole of Pindigheb, Sikh rule was established later, and was never so fully developed. Some tribes, it is true, such as the Tarkhelis, were subdivided, driven to their Gandgarh fastnesses, and dispossessed of all their rights in this district; but others, the Khattars, Ghebás, and Johdrás for example, retained their chahárams and managed their estates more or less directly. In this part of the district, therefore, we find the rights in property much better defined, and the proprietary body in much greater force."

The revenue of the villages has been distributed over the Mode of payment holdings into which they are divided in varions ways. In zamín- of revenue on vildári khális villages the sole proprietor pays the revenue direct.

121

## Chapter II', E.

Village Tenures.

#### CHAP. IIL-THE PEOPLE.

Chapter III, E.

122

Village Tenures.

In zamindúri bilijmal villages, in some cases the owner's share of the crops are divided, each proprietor taking his share, disposing of it as he pleases, and paying in his share of the Mode of payment revenue demand. In other cases the whole of the owner's share of revenue on village of the crops is handed over to the Khatri or to some oue of the proprietors themselves who is capable of managing the affair, the Government demand is paid, and then the remaining profits are divided among the proprietors according to ancestral shares.

> In pattidari villages the revenue is paid either on purely ancestral shares (hissus jaddi) or on ancestral shares modified by incidental circumstances, such as purchase, relinquishment by certain sharers and so on (hissus-rasdi).

> In many villages in the Attock tahsil, where some sharers have wells in their lands, aucestral shares have been maintained as the basis of distribution, a special water-advantage rate per kanál (ábiána) being paid by those owning irrigated lands.

> In bhaiachára villages ancestral shares are no longer the standard by which the amount of revenue payable is fixed, the payment being regulated by the extent of the holding in each owner's possession.

> Many of the bhaiachára villages, numbering 547, are divided into tarafs, and in some of these, though classed as bhaiachára in one taraf, the revenue will be paid on ancestral shares, and in the other on holdings. When this occurs, it will usually be found that the tarafs are owned by different tribes. These cases are much more rare than they used to be, and the pure bhalachára tenure in which revenue is paid either on soil rates or an "all over" rate on all classes of cultivated lands alike, is now most commonly met with. The tarafs to be found in many of these villages are usually merely relics of the time when they were held on a pattidári tenure. In some cases the lands of different larafs in the same village are of such a different degree of fertility that different rates have been fixed to be paid on the lands of the different tarafs, and occasionally the total to be paid by each taraf had to be fixed by the Settlement Officer, when the amount of revenue to be paid by the village in future was announced.

> The shares in *pattidári* villages are known by different names in the various parts of the district.

In tahsil Ráwalpindi, and in Murree and Kahúta, the shares are known as hund or wand. In some villages the shares are divided on ploughs, each plough consisting of as much land as it is assumed can be turned up by one plough. In a few villages of tahsil Fatehjang, the term rassi is in common use for division of the villages. In Attock the pao, adhpai, chhitánk are the terms invariably used in Pathán villages; shares are also calculated by "annas" and "pies."

The use of the term "sum," and the division of villages into so many horses, mentioned in Colonel Cracroft's report as common in the Soán ilábka of tahsíl Pindigheb, are now things of the past.

-

### CHAP. III.—THE PEOPLE.

Most of the curious modifications of the pattidári tenure once existing in the district have died out within the last twentyfive years, and the distribution and payment of revenue at the recent settlement on bhaiacháro villages has been uniformly in accordance with a pure bhaiachára tenure.

Chapter III. E.

123

Village Tenures. Mode of payment of revenue on village tenure.

	VILLAGE TENURES AT												
		First Regular Settlement.						Revised Settlement.					
Tausu.	CIRCLE.			Bhaiachára.	Bhaiachára tarafwár.	Pattidári.	Zamíndári khális.	Zam índári com munal.	Bhaiachára.	Bhaiachára tarafwár.	Pattidári.	Zamíndúrí khális.	Zamindári communal.
RAWAL- PINDI.	Kandi Soán			117	103	142	2	5	1.11	99	124	1	
	Kharora			13	13	44	з	-1	15	16	42	3	
Аттоск.	Chhachh		- <del></del> 	• 17	6	36	 ]	 9	17	7	42		
	Sarwála			11	7	- 7]	-4	13	15	6	18	2	
	Nála	•••		29	7	7	-4	36	34	7	31	3	:
A.	Pahár	·		23	9	2			24	9	1		
∎н∪т	Kallar Kahú	ta		54	45	28	3	1	55	47	27		3
R. KAHUTA.	Káhru			-42	15	3	1	4	44	14	3	1	
MUR. BEE.	Murreo				8	78	3	4	2	81	11	1	
EB	Makhad			4	6				3	7			
PINDIGHEB	Jadál		•••	4	12	4	1		-1	17		1	
_	<u>Síl</u>			30	39	9	3	19	36	44	8	3	
GUAR Khan.	Gujar Khan			155	113	107	5	4	193	109	73	2	
FATEHJANG	Nála			2	7	6	3	7	2	7	14	3	
	Gheb		•••	6	20	27	10	13	5 8	22	2 23	17	1
	Síl Soán			15	37	40	-	1					
		trict	•••	522	~	540		$\sim$			44:		$\sim$
Total Number of villages			<u></u>		69	1,674		65	<u> </u>	158	1,69		0

### CHAP. III.-THE PEOPLE.

124

Chapter III, C.

Village Tenures.

lage headmen.

Zaildárs and vil-

No zaildárs have been appointed in the Ráwalpindi district, nor are there any chief headmen (or ála-lambardárs). Instead of this a number of small grants, known as *lambardári* ináms, have been made to useful and prominent village headmen.

These inams, or rather somewhat similar inams, were previously paid from the patwari cess, but this was clearly the wrong source from which such rewards should be given, and the system under the orders of the Punjab Government ceased with the settlement which has just expired; and in their place, ináme, amounting in the gross to Rs. 13,100, have been granted nominally from the revenue of the various villages in which they are held, but in fact from the land revenue of the district. One per cent. on the revenue is usually allowed for zaildars, and 4 per cent. in addition for indins. No zaildárs being appointed in Ráwalpindi, 14 per cent. on the revenue was taken as the basis upon which the amount of inams to be granted was calculated in six tahsils, Ráwalpindi, Gujar Khan, Kahuta and in Pindigheb; and in Fatchjang 11 per cent. was allowed; in Attock 2 per cent. on account of their special circumstances and proximity to the frontier.

To a large number of lambardars and prominent zamindárs, the inams granted from patwari fees at last settlement were continued for life. The principles observed in the distribution of the remainder was that the inams should be given to prominent and influential lambardárs of the various tribes of the district, in reward for service rendered to the District Administration in the past, and in return for a continuance of such service to be rendered in the future. These indime have been distributed over all parts of the district in such a manner that no large tract is without one, and they have been given at places where much assistance is demanded from the lambardárs, such as camping grounds, kánúngos' head-quarters, and to heads of important families who have influence in the neighbourhood, and who have shown themselves loyal and well disposed. They have been distributed according to the old fiscal divisions known as *ildkás*, rather than by assessment circles, which are too large, and they are to be held for life or during good conduct only. On the death of any incumbent, the conditions laid down are that the inams must be given in the same ilaka to one of the same tribe as the deceased "inúmkhor." Thus the heirs of the holder of an inúm have no claim to succeed to it simply on that ground; though a relative of a deceased inám-holder will frequently get the inám on the ground that he has succeeded not only to the estate but to the influence and duties of his father or near relative.

The satisfactory distribution of these *indims* was not easy in those parts of the district as Gujar Khan and Ráwalpindi where the races are much mixed; tribal feeling is not strong, and really prominent and influential men are few, and in Pindigheb and Fatchjang it was rendered difficult by the presence

h

### CHAP. III.-THE PEOPLE.

of a large number of old *inúms*, and by the fact that the **Chapter III**, E. most influential men were already in receipt of large grants, as in the case of Fatteh Khan, of Kot, the Malliks of Pindigheb, and Ghulám Muhammad, of Makhad, in the form of *júgirs*, lage headmen. mati and chaháram allowances.

In Attock the principal men are much better known, and in Murree and the hill tract of Kahúta, where the tribal relation is still to some extent maintained, the difficulties of selection were much less.

Village headmen are appointed in each village, and their rights and duties are governed by the Land Revenue Act and the rules under it.

In the castern part of the district, especially in the hills, lambardárs have little influence in their villages. There are too many of them, and their status is not high, and they are cclipsed by the tribal chiefs.

In the west they have more influence, and the position is coming daily to be thought more of by the people; but up to the present time it has been very common to find two or more members of the same family dividing the pachotra, i.e., lambardárs' fees among them, and collecting the revenue together, and many claims to be declared lambardárs were brought during the currency of the settlement, on the ground that the claimant had always received a share of these fees from the nominal lambardár, a statement which was in many cases found to be quite true. The number of village headmen, and the number of villages in each tahsil is as follows :--

		Tahs	íl.				Number of villages	Number of lam- bardárs.	
Ráwalpindi							415	693	
Attock					••		193	415	
Kahúta	•••	•					232	-109	
Murreo	••	•••	•••	•••	•••		101	160	
Piadigheb			•••			•	132	369	
Gujar Khan		•••	•••				383	949	
Fatehjang		••••	•••				204	303	
,		•	1	Total			1,690	3,307	

125

Zaildárs and vil-

Villago headmen.

### CHAP. III.-THE PEOPLE.

E. Village chaukidárs are appointed in the district in the usual manner as laid down in rules made by the Punjab Government under Section 39 A of Punjab Laws Act, IV of 1872.

The *dharwái*, or weigher out of grain and other products, is to be found in 47 villages only in the Ráwalpindi district, 6 in Gujar Khan, 5 in Kahuta, 13 in Pindigheb, 5 in Ráwalpindi, 3 in Fatehjang, 15 in Attock.

In Gujar Khan itself a considerable income is obtained from this source, owing to the large exports of wheat and oil-seeds which are made from that mart. In no other village does the income reach Rs. 1,000 per annum.

The *dharat* is almost always occupied by a Khatri, and various customs obtain as to the amount of weighing fees to be paid, and their division after receipt. In some cases these rates are paid by the purchaser, and vary from one pie per rupee to three pie, or are paid in kind at one pao or one-quarter sér per maund; sometimes they are paid by the vendor. In most cases the *dharwái* takes the whole of the proceeds, in some he has to share with either the lambardárs or the leading family of the village. In return for the monoply of these fees, the *dharwái* is bound to send supplies for sale to the camps of officers on tour, and to perform other duties of a similar nature.

The place of the *bania* of other districts is, in this district, taken by the Khatri. The Khatri of the western tahsils, however, is very different in personal character from the *bania* of the districts further south. He is very independent in manner and conduct, and often fierce and intractable. Colonel Cracroft thus describes the Khatri of Jandál in by-gone days, and some part of the characteristics thus described are to be found in their descendants of the present day.

"If, on the one hand, the Khattar be fierce and blood thirsty, the Khatri of Jandál is courageous and persevering, and although living from day to day with a knife at his throat is as defiant as if he were backed by force far out-weighing that of the Khattars and Khattaks and Afridis together."

The proprietary tenures of the village have been very much affected by the fiscal system of the Sikhs. The Sikhs looked simply to their revenue, and ousted old proprietors without mercy, whenever they could not pay it. The consequence was that, when the British rule was established and rights were recognized which had been ignored by their predecessors, when the first regular settlement was commenced, there were a very large number of cases in which the old dispossessed or partially dispossessed owners claimed to be settled with rather than the present occupants, and these disputes were often very fierce, and their decision was frequently a matter of great difficulty.

126

Chapter HI, E.

Village Tenures. Village chauki-

d**árs.** Dharwái.

Khatris.

Proprietary tenures.

Digitized by Google

**>** :

#### CHAP. III.-THE PEOPLE.

Many tenants-at-will throughout the district have to thank Chapter III, E. these disputes for their occupancy rights, a tenant-at-will often siding with, and giving evidence in favor of, the claimants who Village Tenures. promised to make him into a hereditary tenant in return for Proprietary tenures. such support.

The Gakhars, who were much oppressed by the Sikhs, seem to have fared badly in these disputes and only to have recovered a few of their old villages; their dispossession having been too complete, and their connexion with the villages claimed too slight to allow of their restitution.

The various forms of proprietary tenures known as talukdúri, superior and inferior proprietor (úla and adna málik), the chahúram tenure and the "possessory owner," málik kabza, are all more or less the result of the unsettled state of proprietary rights in the villages of the district at the time of the commencement of British rule. Each of these tenures will be briefly described below. In many cases they represent a compromise between the claims of the older proprietors and those of the persons in possession at the time of the first regular settlement who had borne the burden and heat of the day, and had paid the Sikh demands, and who were undoubtedly worthy of great consideration.

In some villages at last settlement, one class of persons were declared to be owners of the village, and the settlement tors. of the estate was made with these, while certain others who had claims upon the estate were declared to be entitled to receive a talukdári allowance from those declared owners. Sometimes these rights were decreed in favor of a person or a family, sometimes in favor of a number of persons of one tribe. In addition to these talukdárs, the frequent disputes about the ownership of villages led to another distinction, and we frequently find ala máliks and adna máliks in the same village. The rights of ála máliks are not uniform. In Pindigheb the ála máliks sometimes are entitled to share in the common lands, but commonly they merely receive a talukdári allowance; the adna máliks being the actual owners and the persons settled with, and the only ones entitled to share in the common lands.

In regard to talukdúri allowances, Colonel Cracroft said in his Settlement Report : -

"There have been few large cases in which talukdári allowances have been awarded to superior from inferior proprietors. The generality of these awards have been in recognition of superior rights exercised by some classes, who, though now debarred from the managements of the estates, yet received by prescriptive right certain dues, which they had acquired either from being rulers of the country, or from being managers during Sikh rule, or from being the real proprietors but dispossessed and receiving these small dues in acknowledgment of their original right."

127

Superior proprie-

#### CHAP. 111.—THE PEOPLE.

Chapter III, E. Village Tenures of The Chaháram cl tenures.

128

Chanárams figure frequently in the history of the district. The chaháram was simply the grant of one-fourth portion of the kind revenue taken by the Sikhs to certain tribal chiefs and headmen for their assistance in collecting it and for their general aid to the Sikh administration, it was thus esseutially an alienation of revenue, for the Sikh took all that could be got from the cultivators, leaving nothing to them from which such a claim could be paid.

The claim of certain of these to *chahárams* was recognized by the British Government on accession to power over this district, and the allowance was made in various ways. It has been much discussed whether these *chahárams* were alienations of revenue or proprietary profits, and the matter was finally dealt with, by giving to those whose claims were recognized, *talukdári* rights over the owners, and an *inám* from the Government revenue. The principle applied was that, as the people were no longer rack-rented and unable to bear any share of the burden, it was fair and right that they should pay a share of these allowances from the share of prefits now left to them by an equitable assessment.

The Malliks of Pindigheb were the principal claimants of chaháram allowances, and their case has been made the subject of a special report upon which the orders of Government have been issued, continuing very liberal allowances to the present incumbents, and also making liberal provisions for their descendants. In certain other cases in which similar claims were made, ináms were granted to the claimants in lieu of chahárams, but these arrangements will cease on the death of their present holders.

The origin of the inferior proprietary tenure, known as the kabza málik, is thus described by Colonel Cracroft :-

"From the conflicting circumstances brought to light, and consequent, as before stated, on Sikh over-assessment, Mr. Thornton bethought himself of an expedient for recognizing the rights of the cultivator without introducing into the settlement records the anomalous holding of a cultivator paying no rent to the proprietor. He decided that in all cases in which the person recorded as cultivator at summary settlement paid no rent to the proprietor, he should, under the circumstances of his particular case as proved by judicial enquiry, be recorded either as proprietor of his holding, málik kubza, in which case he was to exercise all the rights of property, and pay only the Government demand or cesses, or as cultivator paying rent to the proprietor. The tenure is an anomalous one for the málik kabza does not share in the village responsibility and enjoys no share in the common land or profits. It was, however, the only way out of a great difficulty.

"The practice has been to record as málihs kabza only individual cases and small holdings; wherever the holding was -+

CHAP. III.-THE PEOPLE.

large and the class claiming proprietary right important, a share Chapter III, E. in the village common profits has been awarded."

Such proprietors are very common in some parts of the dis- The trict, and the status conferred on them seems to have been a tenures. very fair compromise between their claims and the objections of the other owners. These men paid no rent and were not in fact tenants in the ordinary acceptation of the term. They were often persons who had settled in the village in troublous times, or during the currency of Sikh contracts and had borne their share of the burden along with older proprietors, who were often only too glad to allow them to do so, and they were. therefore, clearly entitled to a higher status than that of a mere tenant.

The tenants of the district may be divided roughly into three classes-

- (1) Mokarridárs.
- (2) Tenants with rights of occupancy.
- (3) Tenants-at-will.

The mokarridár tenant is found in the western portion of the district, and is most common in Attock and Pindigheb. Some of these tenants obtained their peculiar status in the same manner as the kabza móliks obtained theirs, and they only differ from them in so much as they pay fixed rents to the proprietors. They have full power of alienation. The remainder of the mokarridáre of the district are cultivators who have sunk wells on the lands in their cultivating possession, and have thus attained the status of a mokarridár tenant in respect of the land irrigated by the well, paying irrigated rates at so much per kanál to the proprietors of the land in question.

Tenants desiring to sink wells in their lands usually have to make a present to the owner of the land (nazarána), and the rent to be paid is then fixed, after which the tenant may sink his well, and the proprietor grants him mokarridár's status.

In six villages in tahsil Attock wells are to be found belonging to one person, but irrigating the lands of another; the owner of the well takes a water-rate (abiána), from the owners of the land; the owner of the land is only responsible to the lambardár for the unirrigated rate fixed upon the land in the village distribution of revenue, the owner of the well being responsible for the water-rate. This is known as a cháhdár tenure.

The hereditary tenants of the district have obtained their Hereditary tenants. rights in various ways. Very few would have come under the first paragraph of Section 5 of Act XXVIII of 1868.

Some have obtained their status as a result of assisting the proprietors to bear the burden of the Sikh assessments ; some obtained it as a compromise with the parties declared owners,

Village Tenures.

129

ohaháram

Tenancy tenures.

Puniab Gazetteer,

#### CHAP. III.-THE PEOPLE.

Chapter III, E. the tenants agreeing to give up their claim to be declared Village Tenures. proprietors in the village, which they despaired of proving, on Village Tenures condition of their being declared hereditary tenants. Many Hereditary tenants. obtained it as a reward for giving evidence in favor of the successful party in a claim for proprietary rights.

> One point deserving notice is that a very large number of the hereditary tenants of the district pay rent in kind rather than in cash.

> In the Chhachh circle of Attock, it is customary, if a proprietor sinks a well in the land of a tenant paying rent in kind, for the rent to be at once commuted from kind to cash. In Pindigheb the exact reverse takes place. When an owner sinks a well in a tenant's land, cash rents are at once converted into kind rents. In Chhachh, the irrigated areas cultivated by tenants are small, and the crops very valuable, so that it suits the land-lord to take a heavy cash rent, and to allow the tenant to sell the crops, which are likely to be sugarcane or vegetables, &c.; whereas in Pindigheb the irrigation usually merely increases the outturn of the same kind of crops as were grown before, and renders it secure, so that it is to the advantage of the proprietor to take his rent in kind at the higher rate charged for irrigated lands.

> The status of hereditary tenants in this district is not very clearly defined or understood. That many of them are in the habit of alienating their rights is unquestioned, the owners, however, denying their power to do so; on the other hand, where the owners are strong and the tenants weak, the rights of the latter are correspondingly contracted.

> Colonel Cracroft's remarks on this part of the subject are of considerable interest :---

Cases regarding status of oultivators.

"Cases regarding the status of cultivators were contested with great warmth on either side. The cultivator tried to prove antiquity of tenure, the proprietor endeavoured to show that he, or his father, had located him, and had allowed him to remain on his lands, but that he was not, therefore, obliged so to continue him. The cultivator often pleaded that the proprietor had been in great straits, and had been rescued by the cultivating class, and that it was hard that he should be at the mercy of the proprietor in these good times, when in bad ones he would have made any sacrifice to retain him. He also claimed to have brought waste land under cultivation, to have improved it by manuring it, or raising embankments, to have erected hamlets, planted trees, and the like. Sometimes the claim advanced was, that he was, in fact, an original proprietor; such claims fall under the preceding section. All these claims and pleas were gone into scriatim. The rule of limitation was ultimately applied with the greatest reserve in favor of the proprietor, and it was found that it satisfied him. At first a more detailed classification was attempted, with a view not to

130

)

#### CHAP. III.-THE PEOPLE.

injure the interests of the cultivating class. It was ruled, after Chapter III, E. consultation with the heads of subdivisions, that a cultivator Village Tenures. who had brought wasts land under cultivation, and had paid cash rates for 12 years or who had received cases regarding cultivated land, paid cash rates, and had possession for 20 years, or who had received cultivated land, paid in grain, and held for 30 years, prior to settlement, should be recorded an hereditary cultivator. But at last the practice resolved itself into this, that 12 years' clear occupancy prior to British rule, *i. e.*, A. D. 1848-49, should, under any circumstances, constitute a title to an hereditary cultivating tenure. It was asked of the proprietor himself, as suggested by Mr. Thornton, whether he considered he would, could, or would not, or could not, oust a cultivator; in a great many cases he declared he would not; such a case was entered on what is called the mudakhilat paper, or statement of the rights and liabilities of cultivators, and considered at an end, unless either party subsequently came into court, endeavouring to show that his statement was incorrect, and that he had proof to substantiate his claim against that The fact is that there is some difference in statement. the tenures of the cultivating class in the eastern and western parts of the district. The cases in the former were first The preponderance of the Sikh power had adjudicated. rendered the position of the cultivator more secure, and such a burden had been imposed that, though theoretically the proprietor had the power of ousting the cultivator, practically he had never the will; while in the western part the revenue was lighter, the proprietor more powerful, and the Government weaker." Since the above remarks were written the Punjab Land Tenancy Act of 1887 has come in to force.

The cultivated lands of the district were divided, as regards cultivation, among the owners and the various classes of tenants in the district at the time of the revised Settlement as follows :---

			Acres.	
Cultivated by	owners		$656,\!480$	
Do.	Mokarridárs	•••	7,352	
Do.	hereditary tenants	•••	235,528	
Do.	tenants-at-will	•••	326,638	
	Total	•••	1,225,998	
	Total	•••	1,440,998	

Thus 46 per cent. of the cultivated lands of the district are in the hands of tenants of various descriptions. The highest percentage cultivated by tenants is in tahsil Attock, where it is 69 per cent., and the lowest is in Gujar Khan where it is only 21 per cent.

Mokarridárs pay rents in cash from Re. 0-8-0 per kanál up to Rs. 2-8-0 per kanál, that is, from Rs. 4 to Rs. 20 per acre. The highest rates are paid on the rich sugarcane bearing lands near Hazro in the Chhachh circle of tahsil Attock. acre.

Cases regarding

131

Rent rates.

#### CHAP. III.--THE PEOPLE.

Chapter III, E. Village Tenures Rent rates. The rents of hereditary tenants paying in cash vary from Rs. 4 to Rs. 10 per acre on irrigated lands, and from Re. 0-10-0 to Rs. 3-8-0 per acre on rain-watered lands. The highest rents in both cases are paid in Chhachh.

The rents of hereditary tenants paying in kind vary from one-third to half of the produce ; the commonest rates are twofifths and one-half.

Hereditary tenants, however, very frequently pay rents in terms of the Government revenue, that is, they pay the amount of the revenue, with so many annas per rupee extra to the owners. These rates vary from nothing up to 44 per cent. on the revenue, these are known as "múlkúna rates." Cash rents of various kinds are paid by hereditary tenants on 102,834 acres, kind rents on 140,046 acres.

The rents of tenants-at-will paying cash, on irrigated lands, vary from Rs. 16 to Rs. 32 per acre. The highest rents are paid in the village of Wáh near Hasan Abdál. The cash rents paid by tenants-at-will on unirrigated land vary from Rs. 1-2.0 to Rs. 3-8-0 per acre. Cash rents, however, are not often paid by tenants-at-will. Cash rents are paid by tenantsat-will on 24,815 acres, kind rents on 297,776 acres.

The rents of tenants-at-will paying in kind vary from onefourth to half produce. The lowest rate, one-fourth, is very rarely met with; half is the commonest rate of all, and this rate is always paid on irrigated lands. Tonants-at-will always pay considerably higher rents than hereditary tenants, for the same class of lands. Rents have steadily risen since the first regular settlement.

Paimáish khángi.

In connection with the tenancy tenure of the district, the curious custom known as *paimáish khángi* or special measurement, deserves notice.

This is a well established custom in many of the villages of the Chhachh circle in tahsíl Attock. Some of the proprietors, notably Roshan Din, of Shamsabad, at the conclusion of settlement operations, endeavoured to get the entries in the settlement records of the term paimáish khángi struck out, on the ground that they had no meaning; but a full and careful enquiry showed that the custom was in full force in sixty-three villages in Chhachh, and had a very distinct meaning. This custom consists in measuring up the lands of hereditary tenants for payment of rent by means of a measure larger than the Government measure; thus giving the tenant the benefit of the difference. In some villages, by paimáish khángi, 16 or 17 marlás only go to a kanál according to Government measure, and the rent per kanál is, therefore, paid really on 23 or 24 marlás; the tenants getting, in fact, a reduction of from 15 to 20 per cent.

The origin of this custom is not far to seek. It dates from the times when the proprietors of the villages were rack-rented by Sikh officials and had to depend on their tenants to help them to

#### CHAP. III.-THE PEOPLE.

pay the revenue and save them from ejectment. In those times the owners were often only too glad to keep their tenants on any terms, though now that the country has enjoyed peace and prosperity for 30 years, the owners are often only too anxious to forget this, and to deprive their tenants of whatever privileges they possess whenever occasion offers. It is possible, too, that it points to a device for making out the area smaller than it really was, in order to deceive the Sikh revenue collectors.

In addition to the rent rates, in various parts of the district, additional dues are taken by the owners from tenants, and occasionally from inferior proprietors also.

Puchh-bakri is one of the best known fines exacted by owners. It consists either in a cash payment of from Rc. 0-8-0 up to as much as Rs. 10, or of a goat or a pagri to the owners on the occasion of the marriage of the tenant's daughter. These dues are heaviest in Attock and Murree. These are usually taken from all residents in the village who are not full proprietary owners in the estate. The custom is by no means universal, obtaining in about one-fourth of the villages of the district, and is commonest in Murree, where it is almost universal and in Fatchjang.

Hak buha is a due exacted from kamins and non-proprietary residents in certain villages, in all about one-twelfth part of the district, amounting to from Re. 0-4-0 to Rs. 2-0-0 per house. It is, in fact, a door tax (buha or opening) levied on inferior classes by the proprietors of the village. It is commonest in Pindigheb and Fatehjang, and is not known in the hill tahsils.

Banna bhár is also not uncommon, and consists in the owners taking a certain amount of the straw (bhúsa) from the tenants in addition to their rent. Green fodder (khawid) is also sometimes exacted, especially in Pindigheb, and it is not uncommon for owners, when powerful, to claim a share of the straw as well as the grain of crops, grown on lands paying kind rents.

Mohassali is a cess levied by the owner's agent, who has been entrusted with the duty of watching, stacking and dividing the crops; the mohassal gets from one to two sers of grain per maund from the common store before partition.

In some parts of the district a custom obtains on the part Agricultural partof owners of joining an outsider with them in the cultiva-nerships. tion of their fields. This assistant is called a *bhaiuál*, and each party usually supplies an equal amount of ploughs, and plough cattle and each pays half the costs of cultivation. Of the produce, the bhaiwal takes 1 grain and 1 straw, the proprietor paying the Government demand and cesses; but these shares vary according to the custom obtaining in the tract. Bhaiwáls are not employed in Attock. In the hills, these agricultural assistants are termed bhagi, in Dewal, Chárihan and Kotli, and in Karor piháli. The custom is commonest in

Chapter III, E. Village Tenures. Paimáish khángi.

133

Other dues.

#### 134

produce than elsewhere.

#### CHAP. III.-THE PEOPLE.

Chapter III, E. Village Tenures.

Agricultural partuerships. he

Another form of agricultural partnership is that known as  $h\dot{a}li$ , in which the owner finds the plough, cattle and seed, and the  $h\dot{a}li$  sows the crop and tends it, receiving generally one-fourth of the grain after deducting menials' fees, and no straw. In Attock these  $h\dot{a}lis$  are sometimes in debt to the proprietors, and are then bound to continue to cultivate his lands until the debt is paid off. The incidents of this kind of agricultural partnership, and the share taken by the  $h\dot{a}li$  or samdár vary from place to place.

tahsil Pindigheb, where the owners take a larger share of the

Agricultural laborers.

The class of agricultural laborers is known in this district as káma, and laborers also as naukar chhamáhidár (i.e., six monthly servant) or tahlia.

He is employed in all the various branches of agricultural work, and ploughs the crop, tends and reaps it, receiving cash wages of from rupees two to rupees twelve for the half-year, and also shoes, clothes and food from the owner. These laborers are engaged harvest by harvest as required, but are very often employed continuously. The class from which these laborers are drawn is the poorer class of land-owners in the district; the younger members of large families often making their living in this way. It is common, however, for zamíndárs requiring assistance in any particular work of husbandry, to call in their unemployed neighbours, whom they supply with food during the continuance of the work. This assistance is most often required for ploughing, sowing, reaping and threshing; this is known as *lihtri*. This is also common for the purpose of levelling lands and making embankments, and an expansion of the system is also practised occasionally when wells are sunk.

Another common plan is to call in the kamins, or village menials, or people out of employment at harvest time to assist in reaping the crops. This is most common at the harvesting of the spring crops. Such laborers are paid in kind, receiving  $\frac{1}{2^{1}}$ st part of what they cut, *i.e.*, one load for every twenty loads gathered. These men belong to no special class, and it is not possible to ascertain their number or condition.

Village menials.

The village menials (kamins), recorded in the administration papers of this settlement as receiving dues from the village owners are the—

Blacksmith			•••		(Lohár).
Carpenter	•••			•••	(Tarkhán).
Sweeper		•••	•••	•••	(Mosalli).
Potter		•••	•••		(Ghumár).
Tailor	•••	•••			(Darzí).
Shoc-maker	•••	•••		•••	(Mochí).
Barber			•••		(Hajjám).

-

#### CHAP. III.—THE PEOPLE.

The blacksmith receives a share of the grain at each harvest, as does the carpenter throughout the district, the share given varying in the different tahsils. The mosalli winnows the grain and performs various similar duties as well as supplying the chhaj (a basket for collecting refuse). He receives a larger share of grain than the other kamins. The potter supplies the water pots for Persian wheels in addition to the usual household vessels, and in respect of land irrigated by wells, for which he supplies the pots, he is frequently paid by a share of grain; but the potter is now very often paid in cash for what he actually supplies, and one potter will supply a number of villages. He has in many cases ceased to be in fact a village menial at all. The tailor is usually paid rather more than the blacksmith and tarkhun, who receives the same, commonly about twelve sers of grain per plough on each harvest, and a sheaf of the newly cut crop, but the method of calculating the share varies. The shoe-maker receives about one-half what the blacksmith and carpenter do when paid in kind, but he is now generally paid according to the work he does. The barber's dues vary greatly throughout the district. He usually receives a share of the grain at each harvest, and also receives presents at marriages and other festivals.

The village menials do not occupy at all the same position in this district as in most other districts of the Punjab. They can hardly be called true village menials. The carpenter and blacksmith and mosalli best merit the term; the others are practically independent of the village community, being paid by various methods for the commodities they supply. The lambardárs have little or no control over them. In some places the tailor is in fact one of the washerman (*dhobi*) caste, who also makes and mends clothes for his employers. Kamíns, as a rule, in this district, perform few services and receive small pay. The kamíns' fees amount throughout the district to about ten per cent. of the total harvest on unirrigated lands, and fifteen per cent. on irrigated lands.

In his final report on the first regular settlement, Colonel Cracroft makes the following remarks on the subject of waste lands:---

"The difficulties attending this species of litigation are very great; the areas are ordinarily large, the crowds which assemble immense, and the vehemence of feeling displayed extraordinary. In Pindigheb and Khattar, I have occasionally found it difficult to prevent an affray in my presence. In general the oath of one of the parties, or of some witness who had adjudicated, or who had been present at some former adjudication of the case, was accepted by the parties or the presiding officer, and was disposed of after both parties, and the deciding officers were completely exhausted. In some claims to waste lands, the subject of contention has been summarily decided by the land being declared a Government rakh preserve. Village waste.

Chapter III, E. Village Tenures. Village menials.

135

Digitized by Google

#### CHAP. III.-THE PEOPLE.

Chapter III, E. Village Tenures. Village waste.

In general, the disputes were on account of waste lands. Boundaries in cultivated lands were very seldom contested. Most cases in dispute were submitted to, and decided by, arbitrators selected by the parties.

"During Sikh rule, no demarcation of boundaries had ever taken place, and even the summary settlements had not taken up the matter. The villages had divided the waste amongst themselves, and fixed their boundaries by certain well defined land marks, generally the water-shed of hills or ravines, where such marks existed; but it may be stated generally that, when the subject was raised, every one scrambled for what he wished to get. As a general rule, the waste lands were common lands open to all the residents of the district. Land had no value, fuel and timber were not required, and the only thing valued was the grazing. Beyond what was required to feed their cattle, the zamindárs did not care to preserve the waste. But when, after some years, the detailed settlement operations commenced, the value of land, fuel and timber was well known, extraordinary efforts were made successfully to contest the most imaginary boundaries. In a district like Ráwalpindi, I conceive the State to have a strong claim to the waste lands, subject to the grazing rights of the agricultural community, for which the Government has a right to exact a small payment. It has been over and over again explained to the landowners that their assessments are based solely on the cultivated lands, and that, therefore, the State, while taking into consideration their wants for the preservation of cattle, considers its right to the waste paramount."

The Supreme Government, in its orders on its Ráwalpindi settlement, remarked :--

"His Excellency in Council is glad to observe that the right of the State has been assorted to all waste tracts materially in excess of the wants of the people. This principle should be asserted in all settlements."

Since last settlement, however, much of the waste of the district has been marked off and formed into Government reserves of various kinds, the remainder being left to the villages in the five plain tahsils in full proprietary right.

Murree and Kahuta have beeu the scene of a complete Forest Settlement, the result of which has been to leave a large area of waste to be entered as belonging to the proprietors of the village, the trees and shrubs of spontaneous growth remaining the property of Government, who have made suitable rules for its management.

Petty village grants.

There is nothing specially worthy of notice in regard to petty village grants in this district. They are not very numerous, and are of the usual type, *i.e.*, grants to village menials and watchmen for services rendered, to attendants at temples, mosques, shrines, and village rest-houses, so long as the grantees perform the duties of their posts, and for the

Digitized by Google

136

¥

#### CHAP. III.-THE PEOPLE.

maintenance of monasteries, teachers at religious schools, to Chapter III. E. holy men, and such like. Village Tenures.

These grants are made in various forms. A common form Petty village consists of a grant from the common land of the village, which grants. is given free of revenue. A tenant usually cultivates the land, paying a large share of the produce to the grantee.

The zamindárs of the district are to be considered, as a Poverty and wealth of zamindárs. whole, well off.

Some of the old families, notably the Gakhars of Pharwála and Dhrek family of Khattars, who have just dissipated considerable wealth in insane litigations, are in bad circumstances, but the average land-owner is not burdened by debt, has good credit, and is in comfortable circumstances.

Colonel Cracroft's assessments worked excellently. They were fair, and in disturbed parts of the district which required nursing, judiciously light, and the agriculturists of the district are now in a far more prosperous condition, and much less in debt than they were before British rule, and a very considerable increase in the general prosperity of the district may be reasonably looked for in the next few years. The new assessments, though yielding a fair return to Government, are certainly not oppressive, and the great improvements in communication and the opening up of new markets has done much, and will do more for the district.

The rates of interest now commonly obtaining in the district are-

When the loan is secured on moveable property, such as jewels, precious metals, and the borrower is a merchant or trader, deposited with the tender, from eight annas to one rupee per cent. per mensem, or 6 to 12 per cent. per annum. When the borrower is a zamíndár, from twelve annas to two rupees per mensem, or from 9 to 24 per cent. per annum.

When the loan is secured on land, traders and moneylenders among themselves take from 6 to 24 per cent. per annum, from zamíndárs from 12 to 37.5 percent. Similar rates are charged on bonds, one anna per rupee being first deducted from the capital amount, one anna per rupee of interest being given up by the banker when striking the balance duc.

When the money is borrowed on land, however, interest is not usually paid in cash, but possession is either given to the mortgagee, or a share of the produce is given by the mortgagor, who remains in possession, to the mortgagee, usually amounting to one-half of the crops.

When the grain is advanced to zamindars, the rate of interest depends on the degree of necessity under which the loan was taken; the amount charged varies from ten sers per maund in easy times, up to one maund per maund, when the pressure is great, to be repaid from the next harvest.

137

Ra

# CHAP. III.—THE PEOPLE.

Chapter III, F.

138

#### SECTION F.-LEADING FAMILIES.

Leading Families. Notable men of I each tribe.

The most notable men of each tribe have already been mentioned in the remarks on the tribes to which they belong, but the following chiefs deserve special notice, as representing the leading families of the district :--

Rája Karmdúd Khan, Gakhar (Admál) of Pharwála.

Ghulám Muhammad Khan, nephew of Sirdár Fatteh Khan, Gheba, of Kot.

The Malliks of Pindigheb.

Sher Muhammad Khan, grandson of Ghulam Muhammad Khan, Sagri Pathán, of Makhad.

The Khattar families of Dhrek and Wah.

Although much in debt, and in very reduced circumstances, the Pharwála family of Admál Gakhars stands unquestionably in social rank first in the district.

A history of the Gakhar tribe has already been given at page 128. The present head of the tribe is Rája Karmdád Khan, son of Rája Hayátulla Khan. He was at one time an officer in the 19th Native Infantry, but has since left the army. He and his family enjoy the following grants from Government:—

_						LUO.
Pension	•••	<i>n</i> .				1,870
Chaháram	•••	•••	•••	•••	•••	2,199

A full account of the family will be found at pages 573-581 of Griffin's *Punjab Chiefs*, which concludes with these words, which accurately describe this ancient tribe.

"However great may have been the reverses of the Gakhars, they have lost neither their pride nor their courage. They have been crushed by the Sikhs, a people of yesterday, but there may still be seen, in the chivalrous bearing of a Gakhar gentleman, some remembrance of the days when Pharwála was an asylum for all who were oppressed, and of the wars in which his ancestors fought on equal terms with the Emperors of Delhi."

Rái Fatteh Khan, Gheba, of Kot, was, from his character and position, one of the most important persons in the district. When over 90 years of age, he was still in full possession of his faculties, and fully equal to the management of his affairs. He died in February 1894 and was succeeded by Muhammad Ali Khan. A history of the Gheba tribe has been given at page 107 and a full account of this family will be found at pages 535—37 of Griffin's *Punjab Chiefs*.

Fatteh Khan enjoyed the following grant from Government, and having no son, his grand nephew, Muhammad Ali Khan, has been declared to be his heir :--

...

Digitized by Google

Rs.

... 5,949

#### CHAP. III.-THE PEOPLE.

He was also owner or part owner of 16 villages in tahsil Fatehjang, and was an Honorary Magistrate with powers in the Kot iláka, and had been complete lord and master of the tract. He kept a large establishment of horses and sowárs, but himself lived a simple life. - He was of strong, determined character, grasping and fond of power. Colonel Cracroft wrote of him in his Settlement Report :--

"The principal man of the Gheba tribe is Sirdár Fatteh Khan, of Kot, a man of remarkable character. He has managed, by rendering service at the right time, when his hatred of the Sikhs prompted him to do so, to gain a great name for loyalty to the British Government, a character which he upheld without much temptation to a contrary course during the mutinies. He is a very strict Muhammadan, and lives a simple unostentatious life. He has no male issue, and has adopted his nephew with the consent of the Government; his perpetual júgírs will descend to him. He exercises a strict control over his establishment. His management of his stable, of his mounted followers, all dressed in scarlet tunics, taught cavalry precision in their movements, and instructed in the use of the lance and sword, his mode of transacting business with his agents and cultivators, his liberality in making advances to the latter, and his stern exaction of re-payment; all these and other traits stamp his character with a force more European than native. His influence in the district is very great, and his name universally respected."

The only other Gheba family of much note in the district is that of Mallál, at present represented by a very good specimen of the tribe, Fatteh Khan, son of Budha Khan of Mallal. Budha Khan endeavoured to rival Sirdár Fatteh Khan, of Kot, but was, however, completely distanced by the Sirdár, although he showed himself loyal in 1857, and received various grants in reward for his conduct on that occasion. An account of the family will be found at page 582 of Griffin's *Punjab Chiefs*. The family enjoys an *inám* of Rs. 500.

Mallik Aulia Khan, son of Mallik Allayár Khan, of Pindigheb, is the head of the Johdrás of the district, an account of which tribe has been given at page 107.

#### Colonel Cracroft writes as follows of this family :---

"Their principal family is that of the Malliks of Pindigheb, formerly one of the greatest importance in the district. The great-grandfather of the Malliks, Mallik Amánat, was a man of great power and influence. He had the lease of the whole of Pindigheb, Hasil, Bhyrowál, Talagang, and other *ilákás* of the Jhelum district; and was an independent chief until the Sikhs subjugated the country, and gave him this lease for the nominal sum of Rs. 6,900. He was succeeded by his son Mallik Nawáb who rebelled against the Sikhs, and died in exile. Mallik Ghulám Muhammad succeeded to his brother, Mallik Nawáb, and

139

#### CHAP. III.- THE PEOPLE.

Chapter III, F. made terms with the Sikhs, who give him the lease of iláka Síl and Bála-gheb, &c., associating with him Rái Muhammad Khan, of Kot. He was allowed a *chaháram* in iláka Síl, and Rái <sup>Notable</sup> men of Muhammad Khan a fourth share of the collections in iláka Gheb. Ghulám Muhammad Khan was killed by Rái Muhammad Khan at Amittan and an angeacadad by bis son Mallik Allorán a man of

Amritsar, and succeeded by his son Mallik Allayár, a man of loose habits, who contented himself with his *chaháram*, and did not interfere with the management of his ancestral estates, comprising the whole of iláka Síl. Mallik Allayár died shortly after annexation in the enjoyment of the *chaháram*, or fourth part of the revenue, refusing to undertake the direct management of the estates. The present Malliks Aulia Khan and Fatteh Khan were left minors. The eldest not long ago married the daughter of Sirdár Fatteh Khan, of Kot, and the heads of the two factions have thus become united."

Mallik Aulia Khan has become a very influential personage in the district, as already noted. Large grants have been made to the Malliks of Pindigheb, Aulia Khan and his younger brother Fatteh Khan, and these grants were all re-considered at the present settlement, and the family has been very liberally treated by Government in the orders which have been passed.

Fatteh Khan is dead, and is represented by his two sons Nawáb Khán, Muhammad Amir Khan and his grandson Muhammad Akbar.

The Malliks were held to have proved themselves loyal in 1857 and 1858, and the following grants have been confirmed to them—

				ns.
Inám in perpetuity	•••	•••		3,445
Do. for life	•••	•••	•••	697
Máfi in perpetuity	•••	•••	•••	103
			Total	4,345
				the state of the s

A full account of the family will be found at pages 538-539 of Griffin's *Punjab Chiefs*.

Ghulám Muhammad Khan, of Makhad, was a Sagri Pathán, who had made himself very prominent and influential in the south-west corner of the tahsíl. His family is, however, not a very old or important one. He was a Sagri Pathán, allied to the Bangásh Khels on the opposite side of the river, with whom the Makhad family, however, are not on good terms. Ghulám Muhammad Khan was entrusted with magisterial powers for some time, but when he became old and feeble in health, the exercise of these powers was discontinued. He died in 1887. Makhad lies in the extreme south-west corner of the district, and is not easily accessible, and the experiment of entrusting magisterial powers to a Pathán chief in such a situation cannot be said to have been successful. His son and heir Fakír Muhammad

140

41

Digitized by Google

#### CHAP. III .- THE PEOPLE.

Khan was a man of much inferior calibre to his father, Chapter III, F. and was most unpopular in the Makhad iláka. He died in 1890 and was succeeded by his son Sher Muhammad Khan.

Leading Families. Notable men of

141

The grants enjoyed by Ghulám Muhammad Khan are as each tribe. follows :-

· Chaháram allowances in seven villages amounting to Rs. 1,570.

A full account of this family is given in the Appendix to the Kohát Final Report.

The Khattar family, of which Fatteh Khan, of Dhrek, was the head, was once important and influential, but his two sons, Khudadad Khan and Kale Khan, completely effaced themselves and absolutely destroyed their patrimony by litigation with each other. Kále Khán was murdered by some of his tenants in November 1893. Khudadád Khan died in September 1894 without male issue. Kále Khan has been succeeded by his sons Dost Muhammad Khan and Jahándád.

The family of Muhammad Hayát Khan of Wáh, near Hasan-Abdál, is now one of the best known Khattar families in the district. An account of these families is given in Griffin's Punjab Ohiefs, pages 561-567.

Other men of notehave been mentioned in the notices of the tribes to which they respectively belong, and no further account of them is necessary.

Mallik Firoz Din, Awan, of Shamshabad, was considered worthy of separate notice in Griffin's Punjab Chiefs. Mallik Firoz Dín was succeeded by Mallik Roshan Dín, a man who had not much personal influence, and whose character was not such as to render it likely for him ever to attain it. This family claims to be of Awan origin, but its enemies class it as Malliár. Mallik Roshan Dín died in March 1893 and was succeeded by his sons Muhammad Amír and Sher Muhammad.

The total amount of jágír grants in the district is Rs. 38,487. The largest amount is held by the family of the late Sirdár Nihál Singh, K.C.S.I. Cháchi, of whom a full account will be found at pages 132-134 of Griffin's Punjab Chiefs. He left several sons, but none of them at all succeeded to the position of their father. Amrik Singh, the eldest son, and his brothers together hold jágírs in seven villages in tahsíls Ráwalpindi and Fatejhang, amounting in annual value to Rs. 5,949. Sirdár Fatteh Khan, Gheba, of Kot, comes next, with jágirs of the total amount of Rs. 4,949. Mallik Aulia Khán and his relatives, the Malliks of Pindigheb, enjoy a jágír of Rs. 844, in addition to large chaháram grants. Mallik Roshan Dín, Awán, of Shamshabad, tahsil Attock, has a jágir of Rs. 2,200. Mansabdár Khan, Dhúnd, of Phulgirán, has júgirs of Rs. 1,080, including the whole of four villages and part of another.

## 142

# CHAP. III.-THE PEOPLE.

Chapter III, F.

No other júgirs exceed Rs. 1,000 in annual value.

Leading Families. Notable men of each tribe.

The júgirs are th	us dist	ribute	d by ta	ahsils :	
Tahsíls.			•		Amount.
					Rs.
Ráwalpindi		•••			12,527
Attock			•••	•••	8,616
Kahuta		•••	•••	•••	3,223
Murree			•••	•••	447
Pindigheb	•••		•••	•••	1,256
Gujar Khan			••••	•••	158
Fatehjang		•••		•••	10,198
• -					

Total ... 36,425

Digitized by Google

ţ

Ł

-

2

# CHAPTER IV.

## PRODUCTION AND DISTRIBUTION.

#### SECTION A.-AGRICULTURE & ARBORICULTURE

Table No. XIV gives general figures for cultivation and irrigation and for Government waste land; while the rainfall is shown in Tables Nos. III and III A and III B. Table No. XVII shows statistics of Government estates, and Table No. XVIII of forests. Table No. XX gives the areas under the principal staples, and Table No. XXI the average yield of each. Statistics of live-stock will be found in Table No. XXII. Further statistics are given under their various headings in the subsequent paragraphs of the chapter. Land tenures, tenants and rent, and the employment of field labour, have already been noticed in Chapter III.

The classification of the soils of the district has been made as simple as it could be at this settlement, terms locally in use being always employed. The first main division of cultivated lands is into irrigated and unirrigated.

The irrigated area in the district is not large, and is to be found chiefly in Chhachh and in the Síl-Soán circle of tahsíl Fatehjang. The irrigated lands are classed as :—

- (1) Cháhi.
- (2) Nahri.

Oháhi lands are those watered from wells, and nahri lands those irrigated in any other manner. The term  $\dot{a}bi$ , now prescribed in the rules for the preparation of settlement papers, has not been employed in this settlement. The only exception to the use of the term nahri, for all land irrigated otherwise than by wells, is the use of the word hotar, to describe rice cultivation in the hills of Murree and Kahuta. Hotar is the term universally employed by the people themselves, and it has accordingly been adopted.

The total irrigated area of the district amounted in 1887 to \$1,979 acres, of which 18,544 acres were irrigated by wells and classed as *chahi*, and 11,902 acres from cuts from the various streams, and classed as *nahri*, and 1,533 acres were classed as *hotar*.

In the Nála circle of tahsil Attock, and in the Kandi Soán circle of tahsil Ráwalpindi only has any subdivision been made in the classification of *nahri* lands; in these tracts a further subdivision has been made into lands bearing usually

Chapter IV, A.

Agriculture and Arboriculture. General statistics of agriculture.

Soils.

# 144

#### CHAP. IV .- PRODUCTION AND DISTRIBUTION.

Chapter IV. A. two crops in the year (nahri dofasli), and those bearing only one Agriculture and Arboriculture. Soils.

(nahri ekfasli). The following table shows the distribution of irrigated lands over the various tahsils of the district and the increase in irrigation since last settlement : --

						4	TD BY						
TANSIL.			Last Settlement.			Present Settlement.			Figur	Figures for 1892-93.			
		Chábi.	Nabri and botar.	Total.	Chábi.	Nahri and hotar.	Total.	Cháhi.	Nahri.	Total.	Increase on Settlement.	Percentage of increase.	
	_		Acres.	Acres.	Acres.	Acres.	Acres.	Acres.	Acres.	Acres	Acres,		
Ráwalpindi .			1,082	2,440	<b>3,52</b> 2	1,523	2,928	4,451	1,823	3,041	4,963	1,341	38
Attock	••	•••	3,732	7,4 \$7	11,179	7,557	8,516	16,073	9,528	8,630	18,158	6,979	62
Kahuta .	•	••	57	133	190	69	328	387	73	403	476	296	151
Murree				770	770		1,448	1,448		1,634	1,634	864	112
Pindigheb .			2,879	21	2,900	3,469	170	3,639	4,009	211	4,220	1,320	48
Guj <b>ar Khan</b>	•	•••	294		204	515		515	670	•••	670	376	128
Fatebjang .	••		3,371	n	3,382	<b>5,42</b> 1	45	5,466	6,277	36	6,313	2,931	87
Total .			11,415	10,822	22,237	18,544	13,435	31,979	22,379	13,955	36,334	14,007	63

It will thus be seen that the irrigated area only amounts to 2.7 per cent. of the cultivated area of the district.

An intermediate class of land between irrigated and unirrigated is that classed as sailab. This land is usually low-lying alluvial land of great fertility, not artificially irrigated, but naturally moist. It is found mostly on the banks of streams, and is soft, moist and easily worked. It is locally known as see and mal. One particular class of sailib lands, how-ever, deserves special mention. These are the water-logged lands on the banks of the Chel stream in tahsil Attock. Mr. Steedman has thus described them in his Assessment Report for tahsil Attock :-

The chel lands.

Sailáb.

" The chel lands are situated along the Chel stream on either side from the village of Khagwáni to that of Shamsabad. The water-logged condition of these lands is due, I fancy, to the following causes. The Chhachh plain is some 300 feet below the water-shed running from Lawrencepur to the Attock hill. Water throughout the plain is near the surface, and is, I believe, supplied by percolation from the Indus. The rain that falls on the high-lying maira above sinks in and finds its way down the Chhachh plain, and there, meeting the subsoil springs of that plain, is forced up to the surface between the plain and the foot of the maira. My answer to the question, why then does not water ooze up all along the base of the aira, is first, that probably the subsoil drainage of the maira

#### CHAP. IV.-PRODUCTION AND DISTRIBUTION.

is directed on to the chel lands by the Kamra hill on one side and spurs from the Gandgarh on the other; and secondly, that from Shamsabad the water-table is further from the surface, and the Chel runs in a deeper channel. The lands between the Chel stream and the maira are consequently much wetter than those on the right bank. The soil itself, apart from the water, is good enough, a light loam without any approach to clay except in a few spots. A good deal of harm has been done by kallar on the right bank near Darya, and also on the left bank near Shamsabad. Judging from the general tenor of Major Cracroft's report, the village assessment and the villages internal rating, there must have been great deterioration in these lands since the first settlement. They are now poor, sour and waterlogged soils, on which only kharif crops can be grown with any chance of success, either kallar or water being fatal to the greater part of rabi crops if sown."

The unirrigated lands of the district have been thus classified.

Lipúra lands are either lands lying around the village site, Lipúra. or separate hamlets, and receiving its drainage and enriched by the habits of the people, or are lands which are artificially manured.

Las lands are lands either lying in a depression, and consequently moist by position, and which receive surface drainage from lands situated higher up, or are lands artificially embanked to retain moisture and soil-washing. These are usually excellent lands.

Maira lands include all lands not irrigated or artificially Maira. manured, and which are not so inferior in fertility as to be classed as rakkar.

Rakkar lands include all the very poorest of the lands of Rakkar. the district.

This classification has been adhered to throughout the district.

It will be readily understood that all classes of soil vary much in fertility in different parts, and that the lands, for instance of Pindigheb and those of Gujar Khan, are very different in quality.

Lipára lands are classed as dofasli, and frequently yield two crops in the year. They do not always do so, but they do in favorable seasons, and, therefore, they rank first among unirrigated lands.

Las lands are never double-cropped, but they yield one crop per annum, which is usually superior to any not grown on irrigated lands. Wheat is the favorite crop for such soils.

145

Chapter IV, A.

Agriculture and Arboriculture. The chel lands.

#### 146 CHAP. IV.—PRODUCTION AND DISTRIBUTION.

Chapter IV, A. Agriculture and Arbericulture. Rakkar.

The maira lands in the eastern part of the district in tabsil Gujar Khan, Ráwalpindi, and the Kallar circle of Kahuta, are a good light colored loam. They are usually levelled by means of the karrah, a kind of rake without teeth, used for dragging the soil down from the higher portions of the fields on to the lower parts. It is worked with bullocks, and is much used in all parts of the district. The fields are then roughly embanked, and they are of excellent quality, yielding wheat of high repute. The maira land of the western tabsils is often open, sandy, unembanked and inferior.

**Bakkar** lands include all the worst lands of the district, they are often stony or sandy, poor and light.

The unirrigated land of the district has thus been distributed among the various classes :--

						Acres.
Sailáb	•••	•••	•••		•••	12,742
Lipára	•••		•••	•••		86,886
Las	•••	•••	•••	•••	•••	58,360
Maira	•••	•••		•••		960,659
Rakkar	•••	•••	•••	•••	•••	75,372
			1	'otal	•••	1,194,019

It will thus be seen that maira lands include 80 per cent. of the unirrigated area. Of the total area of the district 2,917,529 acres, 1,225,998 acres, or 42 per cent. were cultivated at the time of the revised settlement, *i.e.*, in 1885. In 1893 the cultivated area was returned at 1,307,351 acres.

Colonel Cracroft's remarks on the soils of the district are interesting and deserve quotation.

"In unirrigated lands still greater variety exists. Alongside of a rich village in the lowlands of a river bed, would be a village of the poorest description on the high bank. The infinite varieties resulting from the juxtaposition of good and barren land and other circumstances, influence a great number of villages, not only relatively to each other, but in ternally. It must be premised, therefore, that no description of land, although known by the same designation throughout the district, is, either in the whole tract, or in any particular village, of uniform capacity."

The rainfall and seasons have been already noticed at and page——Chapter I A, and statistics of the total fall and its distribution will be found in the table attached to this Report. The following table shows the times of sowing and reaping of the principal crops of the district :—

Rainfall seasons. 4

Ļ

# CHAP. IV .-- PRODUCTION AND DISTRIBUTION.

Statement showing the dates of sowing, harvesting, and storing of crops in the Ráwalpindi district.

Chapter IV, A.

147

 . נו					ING.	HARVES	STORING.		
Harvest.	CROPS.		Fro	m	То	From	То	From	То
Kharíf.		 ng sh.	J		& Jaly. Jaly	3rd ,,	8th Novr. 19th Octr. 3rd Novr. Do. Do.	8th Novr. 23rd ,, 23rd ,,	28th ,, 8th ,, 8th ,, 8th ,, 8th ,,
Rabi.	Gram	 	4th O 29th 8 Do. 15th 8 Do.	Sept. Sept.	Do. 15th Octr.	5th "	2nd July 16th May 20th April Do. Do.	17th "	

The wells used for irrigation in the district are mostly worked by means of Persian wheels. These wells are usually lined with masonry; in Attock they are made with bricks and lime, in other places with stone and lime. The depth of the wells varies much in the different tahsils, the average in each being as follows :--

Ráwalpind	i				•••	18 feet.
Attock				•••		19 "
Kahuta	••		••••	•••		9 "
Murree	•••		•••	•••	••	•••
Pindigheb	•••	•••	•••	•••	•••	15 "
Gujar Kha	n	•••	•••	•••	•••	11 "
Fatehjang	•••	•••		•••	•••	20 "

There are in all 5,302 wells in the district, of which the following is a detail :--

	Tah	síl.			Masonry or pakka wells in 1892-93.	Kachcha mells, dhenk- lís and jhallárs in use during the year 1892-98.	Grand Total,
Ráwalpindi			•••		602	179	781
Attock	•••				1,886	222	2,108
Kahuta					• 36	27	63
Murree							
Pindigheb					1,080	88	1,168
Gujar Khan					337	219	556
Fatehjang	••	•••			1,589	110	1,699
	2	[ota]	•••		5,530	845	6,375

Agriculture and Arboriculture. Bainfall and seasons.

#### 148 CHAP. IV .- PRODUCTION AND DISTRIBUTION.

Chapter IV, A. Agriculture and Arboricalture. Rainfall and seasons.

Wells are commonest in the Chhachh circle of Attock and the Síl-Soán circle of Fatehjang. The average cost of a masonry well is about Rs. 450; of an unbricked well about Rs. 100. A masonry well with two Persian wheels in Chhachh, however, would cost from Rs. 1,000 to 2,000. The average area irrigated from each well is 3.5 acres, but it varies from one acre in Gujar Khan and Kahuta, two acres in Ráwalpindi, up to five acres in Chhachh. Single-wheels are worked by a single bullock or buffalo costing about Rs. 20 to 30. The cost of a pair of bullocks to work a well with two Persian wheels is, on the average, Rs. 50. The cost of the plant of a well is from Rs. 40 to 70 where there is one Persian wheel, and about Rs. 80 to 100 in case there are two.

Canal irrigation.

The nahri irrigated lands amount to 13,435 acres. This is land irrigated from small channels made to draw off the water from the various streams of the district. Most of these cuts are taken from the Haro stream. Two-thirds, or 8,500 acres of the area irrigated in this manner, is to be found in the Attock tahsil. There is little irrigation by cuts from any other streams, except the Haro which crosses the north-west corner of the Ráwalpindi tahsíl, and irrigates some land there also. The other streams of the district are seldom of any value for this purpose. A few villages, however, take water from the Kharang stream in the Ráwalpindi tahsíl.

Agricultural imances.

Name of imple-

ments.

There is nothing very specially worthy of note about . plements and appli- the agricultural implements in use in this district, which are of the usual type. The ploughs are light and similar to those used in other parts of the Punjab, and there is no tendency apparent to replace them with any other. The woodwork of the plough is usually of olive (kao, olea Europea), phulaa (Acacia modesta), khair (Acocia catechu), or shísham (Dalbergia sissoo). The village carpenter makes these implements, receiving the wood and iron from the zamindárs. The component parts of a country plough have been so often described that it would be useless to recount them here.

> The total number of ploughs in the district is shown as 103,976, with 173,793 plough-cattle. Cows and buffaloes are also used to draw ploughs in this district, which accounts for there not being a pair of oxen for every plough. The area per plough cultivated on the average is 9<sup>3</sup>/<sub>4</sub> acres, but it varies much in different circles.

> Other implements used in agricultural pursuits in this district are-

> Panjali or jot (yoke), made usually of light wood, Persian lilac or bamboo, for yoking oxen to the plough or harrow.

> Nári (traces), of leather, for attaching the yoke to the plough, &c.

> (whip), a whip with wooden handle and leather Trat lash for driving oxen. Choka (goad) of wood, with iron

#### CHAP. IV.-PRODUCTION AND DISTRIBUTION.

Chapter IV, A.

149

point. Maira or maj (harrow). This is a flat board, some ten inches broad and eight feet long. A pair of oxen is yoked to this, and the driver stands on the board and drives them over the field to level it before sowing after ploughing; usually made of phulaa, tút or pine wood.

Karrah (earth-board), a large flat board with teeth at the lower end. Drawn by bullocks, and used for levelling fields by dragging earth from higher portions on to the lower, made of various woods, *khair*, *phulaa* or  $t\hat{u}t$ ; much used in this district.

Jandra or jandri (earth-board), similar to the karrah, but smaller and drawn by hand instead of bullocks. Requires two men to work it, one to hold it down, the other to drag it.

Khopa (blinkers), coverings placed over the eyes of bullocks or buffaloes when working Persian wheels.

Chhikka or topa (muzzle), made of string, placed over the noses of cattle to prevent their eating the crops; also used to prevent calves from sucking.

Nali (seed pipe), a pipe, headed by a cup, attached to the back of the plough, through which the seed is allowed to fall.

Trangar, open net for carrying straw or grass.

Ghománi or Ghomat (sling), used for frightening birds, &c., off the crops.

Manna (platform), a high platform, with bed of string, placed in the fields when the crops are ripening for the watchers to sit upon.

*Phála*, a bundle of thorny branches pressed together and loaded with stones, dragged by bullocks over the crops to break the husks and chop up the straw.

Tringli (pitch-fork), used for throwing up the mixed grain and chaff into the air to separate them.

*Phio*, a flat spade, used for throwing the grain into the air after it has been already sifted by the *tringli*, to further divide off the actual grain from chaff and dust. The blade is usually made of *shisham* carefully planed, the handle of bamboo or light wood.

Chhaj (winnowing basket), shovel-shaped basket, the smaller kind is used for winnowing grain, the larger for sifting refuse.

Salanga or satanga (pitch-fork with two prongs), a rough wooden pitch-fork, chiefly used for lifting bundles of thorns in making thorn hedges.

Kandáli or kundala (for digging holes), shaped like a straight narrow spade, made of wood with iron blade.

Kahi (spade), a spade with blade at right angles to the handle.

Kohári, kulhári (axe).

Agriculture and Arboriculture. Name of implements.

## 150 CHAP. IV.-PRODUCTION AND DISTRIBUTION.

Chapter IV, A. Dántri or daráti (sickle), sickle for cutting crops, &c.

Agriculture and Ramba or khurpa (trowei), this is a small trowel or Arborical ture hoe, with a short handle.

Name of imple-

Tokra (basket), a large basket for carrying manure.

Bora, open sack of rough rope for carrying manure, earth, &c., on beasts of burden.

There is little sugar-cane grown in this district, except in Chhachh. The old sugar-mill or *kohlu* is not met with; the Behea sugar-mill being almost universally employed. Those zamindárs who grow sugar-cane, but have no mills of their own, hire those of their neighbours at one rupee per day of 24 hours.

Oil-mills, known as gháni, are used to express oil from sarson, tárámíra and other oil-seeds. These are constructed of wood, usually of shisham, tút or phulaa, and consist of a circular receptacle of wood, made strong and bound at the top with iron, in which the grain to be crushed is placed. At the bottom of this is a small outlet for the oil to escape.

In the centre of the receptacle a heavy wooden crusher revolves, being yoked by a beam at right angles to itself to an ox or buffalo. The horizontal beam is weighted with stones, and as the animal paces slowly round, grain is pressed between the vertical crusher and the sides of the circular receptacle, the oil is squeezed out and escapes below. This is the usual form found throughout the Province, and it is to be met with in nearly every village in the district. It costs about Rs. 35 to make on the average. It is still occasionally but very rarely used for pressing sugar-cane; the *belna* or Behea sugar-mill being now commonly employed.

Agricultural operations.

Breaking up of waste lands.

Ploughings.

Waste lands are usually ploughed up when first brought under cultivation in January, after a portion of the winter rains have fallen, or in July and August after the summer rains have commenced. Unless the lands are particularly suitable for cultivation, those broken up by the plough in January will be sown in autumn with a spring crop, and those broken up for the first time in July and August will be sown for the next autumn crop. Land thus broken up will be ploughed up as frequently as its cultivators can arrange to do it, before being sown with a crop.

Lands already under cultivation will get from ten to twenty ploughings before a wheat or spring crop, and, when lying fallow, five or six before an autumn crop, if possible; but when an autumn crop immediately follows a spring crop, only two or three ploughings can be accomplished; and similarly, when a spring crop is taken on manured lands immediately after an autumn harvest, only two or three ploughings can take place. The value of fallow ploughings is very fully understood in the eastern parts of the district, and, speaking generally, fallow land is turned over with the plough as often as the

#### CHAF. IV .- PRODUCTION AND DISTRIBUTION

cultivators can manage it. Large clods are broken up with spades and similar implements and after the last few ploughings the harrow is also run over the fields. In the western tahsils, where the lands are much in the hands of tenants, the same amount of labour and care is rarely shown.

Considerable care is now exercised in the selection of seed for wheat growing in Gujar Khan, Ráwalpindi and Kahuta. The strong, red bearded wheat, locally known as lohi, is the variety preferred to any other. Maize seeds are also chosen with care, but there is room for improvement in this respect in regard to all crops.

Sowing for the wheat crops is usually done by means of a seed-pipe at the back of the plough, but when the rains have been abundant, it is sometimes done broadcast by hand. Autamn crops are usually sown by hand.

The harrow is not much used after sowing, but is sometimes passed over fields to reduce the furrows to the same level when the rain has been scanty.

Weeding is only done frequently on irrigated lands by hand and occasionally on rain lands.

The plough is run through rain-watered lands bearing maize or bájra crops, when the crops are still young, at intervals of about a foot. This forms drains to let the moisture down to the roots, throws fresh soil on to them, and also turns up the weeds. This is done two or three times, and is an important operation in husbandry, known in this district as sil.

Reaping of grain crops is done with the sickle (dántri). Ratooning cotton is also cut with the sickle, but when it is desired to rotate the crop, the cotton roots are dug out with the spade.

The grain, in the case of spring crops such as wheat and Threshing and barley, is threshed out by means of large bundles of thorns, winnowing. which are weighted with stones (phála) and dragged over the grain by cattle driven round and round as it lies on the threshing floor (khalára). The threshing-floor is a small space in one part of the field carefully levelled and then moistened and pressed down by the feet of flocks of sheep driven over it, after which some crop of little value is first threshed on it, and after it has been thus cleansed, it is ready for more valuable crops.

The autumn crops are trodden out by the feet of cattle driven round and round on the threshing-floor, which is smaller than that used for spring crops. The grain which has been threshed out is next winnowed, as soon as a day occurs with sufficient wind to carry out the operation.

The winnowing is done first with the tringali or pitchtork, and then with the phio, a flat spade-shaped instrument.

Chapter IV, A.

Agriculture and Arboriculture. Ploughings.

Seeds.

151

Reaping.

#### 152 CHAP. IV .- PRODUCTION AND DISTRIBUTION.

Agriculture and Arboriculture. winnowing.

**Chapter IV**,  $\mathbf{A}$ . and consists simply in throwing the grain and chaff straight into the air; the wind blows away the light chaff, the grain falling back on to the heap. The chhaj, or winnowing Threshing and basket, is not used much for sifting grain. Bajra is the crop in connexion with which it is most commonly employed.

> After the winnowing is complete, if the crop has been grown by a tenant, the owner's and tenant's shares are separated off at the threshing-floor, and the dues of the village artizans are paid at the same time. The owners of the crop are usually at this time also much pestered by beggars, to whom it is the practice to give small portions of the grain and straw.

The manure used by the zamindárs of the district consists of house-refuse, cattle-dung, droppings of sheep, goats, &c., and old straw which has mildewed or rotted from keeping, ashes and earth-salts.

The fields lying near the homestead, which is usually raised above the surrounding soil, get manured by natural drainage, and as a result, of the habits of the people. Fields at a distance from the homestead are artificially manured, the manure being carried to the fields, distributed over them, and then ploughed in.

In the hill tracts it used to be a common custom for the villagers to get the Gujar herdsmen to collect their flocks on to the unsown fields at night, in return for which the owners of the fields supplied the herdsmen with food. The droppings of sheep and goats is esteemed the most fertilizing form of manure in this district. Wherever there are irrigated lands, these get the bulk of the available manure. The manure is thrown out on the ground first out of sacks, and then spread over it with the phio or flat wooden spade, and is then ploughed in before the crop is sown. Manure is also put into fields when the crop has come up. In the case of sugar-cane and melons, ashes and kallar or earthy-salt are used in this way.

Much manure is used in the hill tracts of Murree and Kahuta.

In very dry tracts, such as parts of Pindigheb and Attock, manure is of little value and is not much used, except when the rains are unusually favorable. The people say that manure in very dry seasons only burns up the crop.

The best irrigated lands in Chhachh get 300 maunds of manure per acre per annum. On the sugar-cane lands in the immediate neighbourhood of Hazro, however, 600 to 700 maunds of manure per acre is put into the soil. Other irrigated lands get from 150 to 250 maunds.

Unirrigated lipára lands get from 80 to 160 maunds per acre in the year in which they are manured, but no very accurate average can be struck as the amount of manure available for any particular field varies very much according to

Manure.

### CHAP. IV.-PRODUCTION AND DISTRIBUTION.

circumstances, the number of cattle possessed by the owner, the distance of the fields from the homestead, and the nature of the crop intended to be sown, all affecting the question. Manure is much valued in the eastern portions of the district.

The lands in the Murree and Kahuta hills, which are not manured, are of comparatively little value; those that are manured bear excellent maize crops, and some wheat. The irrigated lands may all be classed as manured, and amount to one per cent. of the total area; seven per cent. of the total cultivated area of the district has been classed as *lipára* or manured; of this it may be said that one half, favorably situated, is constantly manured, and that the remaining half is a fluctuating area, constant in quantity with varying units; that is to say, the same area is manured year by year, but the fields chosen to receive the manure vary from time to time.

The husbandry of the district is much better and more careful in the eastern portions of the district, in the Chhachh circle of Attock and in the Síl-Soán circle of Fatehjang than elsewhere. The irrigated land of the Chhachh circle and of the Síl-Soán circle, much of which is cultivated by Malliárs, is extremely well tilled and tended, and the good loams of Ráwalpindi, Kallar and Gujar Khan are also in general well cultivated, albeit by methods usually considered primitive. The larger holdings and poorer lands of Fatehjang and Pindigheb, however, are treated with much less care and attention.

Lands irrigated by wells are always manured, and are constantly under crop. The well lands in Chhachh yield sugarcane, tobacco, vegetables, cotton and ordinary grain crops. There is a little sugarcane in Ráwalpindi tahsil and elsewhere, but the ordinary crops are vegetables, cotton and grain crops, such as maize, barley, and wheat.

Lands irrigated from cuts are manured wherever manure is available. They bear similar crops to those grown on well lands, with a much larger proportion of the ordinary cereals. Much maize is grown on these lands. They vary very much in quality, some receiving full irrigation, while others can only be irrigated when the rainfall has been plentiful.

Unirrigated manured lands bear two crops in favorable years, the area of crops per 100 acres cultivated in the year having been 150 acres. One really good crop, either spring or autumn, is taken off manured lands, and when opportunity offers, a second crop; but even on the best manured lands two crops are not taken yearly for any number of years together. The average number of crops per acre, however, exceed three in two years. The commonest form of rotation observed on such lands is *bajra* (*Penicillaria spicata*) followed by barley. In some cases no attempt is made to take more than one crop per annum, and the usual process is then to take a crop of wheat and

#### 153

Chapter IV, A.

Agriculture and Arboriculture. Manure.

Rotation of crops.

# 154 CHAP. IV.-PRODUCTION AND DISTRIBUTION.

Agriculture and Arboriculture. Rotation of crops.

then of bdjra, and then to allow the land to lie fallow for two harvests. Manured land in the eastern parts of the district, when treated in this way, yields very good crops both of wheat and bulrush-millet (bdjra) and other cereals.

The usual crops grown on manured lands are: in the spring, wheat, which is grown on about two-thirds of the area under crop, barley and sarson; and in the autumn, bajra, maize and cotton. Cotton, however, remains on the land for the whole year, and if then cut down within a few inches of the surface, will again yield a crop in the next harvest.

Sailáb, that is, "seo" and mal lands, bear sometimes vegetables and melons, usually wheat in the spring and chari in the autumn.

The system of cultivation on *las* lands varies very little wheat is the crop *par excellence* grown on such soil. It seldom yields more than one crop in the year, but the wheat crop grown on *las* lands is as good as any in the district.

The maira lands, which form 78 cent. of the cultivated lands, are, as might be expected from the description of such lands given on page 145, very variously treated, but, speaking generally, they are always classed either as Hari, that is, bearing one crop each spring; or Sawni, or bearing one crop each autumn, or what is called ekfasli. The ekfasli system of cultivation which obtains much in the eastern half of the district, is to take first a crop of wheat or barley in the . spring, followed immediately by an autumn crop of bajra, moth, mung or jowár, and then to leave the land fallow for the next two crops, that is, for about ten months. This is usually found to be better husbandry than to take a crop of wheat only year after year, or a crop of bajra in the same way ; but it does not suit all soils alike. A bye-crop of tárámíra sown before the autumn crop has been cut is also often taken from such lands, chiefly in the Gujar Khan tahsil. This crop is also usually grown on the embankments between the fields; first, because all available space is thus utilized, and it involves no labour, and is useful for fodder; and secondly, because stray cattle will always make for this tarámírz when they see it and spare the wheat.

The crops usually grown on maira lands are in the spring harvest, wheat, barley and sarson, except in the Jandal circle of Pindigheb, where gram is much grown; and in the autumn, bájra, moth, mung and chari.

Rakkar lands are merely inferior to maira, and are cultivated according to their capacity. Some of the very worst only yield one crop in two years or even less.

Chief staples: wheat.

The staple product throughout the district in the spring harvest is wheat. About four-fifths of the cultivated area of the district at this harvest is taken up with this cereal

#### CHAP. IV.-PRODUCTION AND DISTRIBUTION.

Other crops grown are barley, gram, and mustard seed Chapter IV, A. for oil.

Throughout the district the wheat grown is of good quality, but it is especially excellent in Gujar Khan, Kallar (tahsíl Kahuta), and in the eastern portion of the Ráwalpindi tahsíl ; and wheat. the wheat of this part of the district, under the name of "Gujar Khan wheat," is now largely exported to other parts of India, and when prices are favorable, to Europe viá Karachi. The variety preferred is the strong bearded red wheat, known locally as lohi, rattar or ratti, which grows particularly well in these parts, owing to the suitability of the soil and the regularity and copiousness of the winter rains. The soft white bearded variety of wheat is also grown in this district, and is of good quality, but the hard red variety is much more common. Beardless wheat is very little sown. The best time for sowing wheat is early in October, but if favorable rains do not fall about that time, it can be sown up to the end of December. When an autumn crop has already been taken off the land, it is usually sown, if possible, in November. In some parts of the district, when the autumn crop has not been favorable, and it has not been possible to sow it before, wheat has been occasionally sown as late as January; but this is only done under pressure of necessity.

The crop requires weeding occasionally about the end of December and beginning of January; the piázi or wild leek being the commonest weed. After this the fields then require little or no attention, until the time comes for cutting the crop.

Heavy rains are desirable in August and September before sowings, and, speaking generally, the zamindárs think they cannot have too much rain while the crop is in the ground. Rains in Chet (March), however, are most prized, the people having a proverb to the effect-

> Wasse Chetar, Na ghar meve na khetar, or Wasse Chet, Na khál mitte na khet.

The meaning being that, there is no room anywhere for the grain when rains fall in March.

Wheat ripens in different parts of the district at various periods. In the western plains it is cut as early as the end of April; in the eastern plains usually in May; in the hills as late as July. Wheat is in this district very rarely sown in conjunction with any other cereal or pulse and different varieties of wheat are not sown in the same field.

Mustard (sarson) and tárámíra is often sown, especially in Gujar Khan, along with wheat. This is never, however, allowed to ripen, but is taken out early in the year for fodder

155

Agriculture and Arboriculture. Chief staples

156

#### CHAP. IV.—PRODUCTION AND DISTRIBUTION.

Chapter IV, A.

Agriculture and Arboriculture. Chief staples: assumption.

A. and other purposes. It was at one time supposed that this practice rendered the wheat more liable to rust (kummi), but and careful enquiries made on this point did not bear out the re. assumption.

Rust, known as *kummi* or *kungi*, is the result of damp cloudy weather. Rain alone does not appear to produce it, unless accompanied and followed by heavy damp close weather. If the weather between the showers of rain is bright and wind springs up, the tendency to rust is dissipated, and it is wonderful to see how much good a few clear fresh days will do even to crops which have already begun to rust, provided the mischief has not gone too far. Rust and hailstones in spring are the greatest dangers to which the wheat crops of the district are exposed.

A large number of experiments were made on the outturn of wheat on the various soils of the district. These experiments were carefully made, the fields being selected early in autumn, so that the results should not be vitiated by choosing fields only after the crops had come to maturity.

In the spring of 1885, 524,426 acres were under wheat crop, of which the average outturn was estimated at 600 lbs. per acre, good and bad lands being alike included in this average. The area under wheat in 1893 was 363,523 acres, and the average outturn was estimated at 507 lbs. per acre.

Barley is grown in this district almost entirely on manured or irrigated lands. It is always grown alone, and, like the wheat, is of good quality. That grown in the Ráwalpindi tahsíl is noted for its excellence, and superior to that grown in most parts of the Province.

Its outturn is larger than that of wheat, and it is never grown on inferior lands.

In the spring of 1885, the total area under barley was 31,764 acres. In 1893 it was 56,678 acres.

Barley is sown at the same time as wheat, but can be sown later than that cereal, and ripens earlier. It is usually reaped in April and May, and is garnered generally by the end of June, or early in July. In years of pressure or distress, barley is sometimes cut in March, and the grain, though not absolutely ripe, can be then eaten.

Gram is only grown to any extent in the Jandal circle of tahsil Pindigheb, and to a small extent in other parts of that tahsil and in Fatehjang. Both red and white varieties, the latter known as *roda*, are grown in Jandal, which is a light sandy tract, and is of good quality. It is sown in October and cut in April. It requires little rain, and is easily blighted by unfavorable winds. It is in this district always grown alone.

Barley.

Gram.

Digitized by Google

4

#### CHAP. IV.-PRODUCTION AND DISTRIBUTION.

The total area under gram in 1885 was 52,196 acres. In 1893 it was 44,308 acres.

Sarson or mustard (Brassica campestris) is grown to a considerable extent in some places, alone for oilseed, or now commonly with wheat for use as sig or vegetables, and for fodder. It is sown in the end of September, and when allowed to ripen for oilseed is cut in the second half of April. Lands sown with wheat and sarson mixed have a very rich and pleasing appearance to the eye. Two varieties of sarson, the white known as gori or chitti, and the black or kali, are in usc.

Thirty-one thousand two hundred and twenty-two acres were under sarson in 1885, in 1893 the area returned under rape and other seeds was 96,594 acres. This includes sarson, tárámíra and other similar crops.

Tárámíra is grown on the embankments and divisions of fields and on much of the poor outlying lands of the villages in the plains of the district. It sows itself when it has once taken possession of the soil. It is often sown in land on which a bájra crop is standing, and forms a bye-crop on such lands, not being counted as a crop in the system of husbandry. It is usually sown in September, and when allowed to ripen as oilseed is cut in April; it is much used as fodder, and is the favorite food of camels.

In the spring of 1885, 63,418 acres were returned as under táramíra.

Tobacco is grown only on irrigated lands, and is most commonly met with in Chhachh, but is grown wherever there are wells for irrigation. It is sown from 15th January to the end of February, and cut in the end of June. The tobacco grown in Chhachh is mostly made into snuff by Kashmírís and Arorás at Hazro; thence it is exported from the Lawrencepur station to other parts of the Punjab, especially Amritsar and Karáchi. Snuff is also manufactured at Makhad. The area under tobacco in 1885 was 1,681 acres. In 1893 it had increased to 3,420 acres.

During the progress of settlement operations experiments were made on 2.9 acres in tahsíl Attock, the result being an average outturn of 1,251 sérs per acre.

No other crops of any importance are grown in the spring harvest.

Some alsi (linseed), masar (ervum lens) and safflower (kasumba) are grown here and there, but the area under these crops is insignificant. Melons are also grown to a considerable extent in the Chhachh circle of Attock in the moist lands below the Gandgarh mountain.

The staple products of the autumn harvest are bajra in the plains, which occupied 20 per cent. of the cultivated area at

157

# In Chapter IV, $\underline{A}$ .

Agriculture and Arboriculture. Sarson.

Naid

Tárámíra.

Tobacco.

158 CHAP. IV.—PRODUCTION AND DISTRIBUTION.

**Agriculture and** Arboriculture.

Bájra.

the harvest of 1886, and maize, which occupied 5 per cent. of the area in the hills. Other autumn crops are chari or jowár, grown thick for fodder, cotton, múng, moth and másh, sugarcane, rice and potatoes.

Bájra is the most common crop grown in the autumn harvest throughout the plains of the district. In the hills maize takes the first place. Bájra (*Penicillaria spicata*) is sown usually in the latter half of May and in June, and is cut in September and the first half of October. The best bájra is grown with the stalks well apart from each other, so that the plough can be run between them as described on page 151.

A common agricultural proverb on the proper method of growing various crops runs as follows :--

> Moth supattal, Til ghane,

Dad trap jowár; Githon utte bájra, Dalanga utte bár

which signifies that moth should be grown with the plants, at a distance from each other; til with them close together; jouár stalks at a frog's leap distance from each other; bújra stalks a span apart, and cotton stalks separate one pace from each other.

 $B\acute{a}jra$  is grown on all classes of unirrigated lands, but it is a very favorite crop for manured lands, on which it thrives best and gives the greatest outturn. The grain forms a great part of the food of the people in the plains. The bájra of the district, especially of the eastern portion, is of excellent quality, the husbandry is good, and the seed chosen usually with some care. The area under bájra throughout the district in autumn of 1886 was 240,098 acres; the estimated outturn per acre being 205 sérs. The area under bájra in 1892 was 286,319 acres.

Maize is grown in this district generally as an autumn crop, but also sometimes as a spring crop in the plains on irrigated lands.

The following account of maize cultivation in the Ráwalpindi district is taken from a special report on the subject furnished by Captain Egerton, Assistant Settlement Officer, in November 1884.

Varieties grown.

The two varieties of maize which are universally cultivated in every tahsil in the district are the white and yellow, called respectively *sufaid* or *chitti* and *pili*. Besides the above, we find in the Murree tahsil varieties called *sattri*, *saithi*, *kári*. The latter, *kari*, is also grown in the Ráwalpindi tahsil.

The Attock tabsil is the only tabsil in which the American variety is grown. It is locally known as garma, but must not be confused with that called harami or mausam garma, grown in Pindigheb.

Maize.

4

#### CHAP. IV.-PRODUCTION AND DISTRIBUTION.

The two first named varieties, namely, chitti or pili, are Chapter IV. A. used for all purposes without much distinction. The only variety which appears to be grown almost entirely for fodder, Arboriculture and is that called kari. It is not very good to eat, and thrives best in a cold climate.

In the Murree tahsil preference is given to one or other of the five varieties there grown according to the more or less elevated position of the fields and consequent alternations of climate. That called saithi only thrives in a cold climate, and has this advantage that it can be cultivated in inferior lands.

In the Ráwalpindi tahsíl, the variety called kari, owing to the superior nature of the soil, can be brought to greater perfection than in Murree, and is in that tahsil preferred to pili. As a matter of fact, all the varieties grown are used for all purposes, and it is not customary to set apart any particular variety for making flour, for roasting, or for use as a vegetable.

Maize (makki) is, in most parts of the district, preceded and succeeded by barley, and except in chahi, or well-watered lands, it is usual only to take one crop off the land in the year. An exception, however, is found in Pindigheb, where two varieties, one in the rabi, and one in the kharif, are sometimes taken off the land in the same year. In some parts of Fatehjang a barley and maize crop are taken off the land in the same year, and in this tahsil tobacco is sometimes alternated with maize, but the custom is not general.

It is generally admitted that wheat does not do well alternated with Indian corn ; and especially in the Murree tahsil, where the soil is poor, if sown after wheat, the maize crop is a failure. Similarly wheat cannot succeed maize, though only one crop be taken in the year.

The system of husbandry differs much in different tahsils. System bandry. In the Ráwalpindi tahsíl maize is sown on the 1st July in manured land and about the 15th July in chahi or wellwatered lands, and nahri or canal-watered lands. The seed germinates in three or four days, and the first godi (hoeing) is effected in about ten days from sowing. At this time water is also turned on in irrigated lands. When the land surface has caked after watering, a second godi or loosening of the surface soil is effected. Before the crop reaches maturity, the land is also furrowed (sil) three times.

Irrigated lands are ploughed three or four times, and  $b\acute{a}r\acute{a}ni$  lands eight times before sowing. This differs directly from the system pursued in the Murree hills, where only two ploughings are effected. Manure is applied before sowing in all lands in this tabsil (Ráwalpindi), and, indeed with very few exceptions, this is the general custom in the district, the outturn depending to a great extent on the richness of the soil.

159

Circumstances under which preferred.

The yearly course.

System of hus-

#### CHAP. IV.-PRODUCTION AND DISTRIBUTION.

Chapter IV, A.

160

Agriculture and Arboriculture. bandry.

The cob or bhutta (chhalli) is fairly matured in sixty days, but is left for ten days more before the stalks are cut down. The cobs and stalks are then collected in heaps, called System of hus. phassa, and exposed to the rays of the sun for fifteen days. andry. The cobs are then separated from the stalks and placed in the threshing-floor, and the seed is either beaten from the core with clubs, or removed by the trampling of cattle.

> In Fatehjang tahsil the wheat or barley (generally barley, but in this tahsil it is sometimes the custom to alternate wheat and maize) being reaped about the last day of April, the land is then left fallow for a month, in June the land is ploughed and manured, and after this, as soon as the rainfall comes three or four times more. Sowing takes place from the 1st to the 15th August. If the rainfall is not opportune and the land irrigable, it is flooded seven days before sowing. In cháhi lands weekly waterings take place till the crop is matured. Godi is effected fortnightly; but if the rainfall is plentiful, ordinary weeding is substituted. The crop matures in about two and half months.

> In the Attock tahsil American corn is cultivated by the Malliárs (Aráins) of Sarwalla, and is sown in May to June and reaped in July to August. At this season the indi-genous varieties cannot be cultivated. The land is ploughed three or four times and manured before sowing. If at the time of ploughing and before sowing-time no manure is procurable, manuring is effected when the crop is about a foot high. If there is not an opportune rainfall, it is usual in irrigated lands to water before sowing. Godi is effected when the crop is half grown, and again when about a yard high, and when the cob is formed in irrigated lands, but in báráni lands furrowing (síl) is substituted for godi when the crop is eighteen inches high. Sowing of the native seed takes place from 23rd July to 2nd August.

> The cobs form about the middle of October, and reach maturity at about the end of October. The stalk (túnda) is then cut and collected in heaps (phassa) and exposed for a fortnight to the sun. The cobs are then separated from the stalk and peeled; the white variety requires plenty of manure. Dhanian, a sort of masála, is occasionally sown after the last godi, but then the crop is not succeeded by barley.

> In Pindigheb tahsíl maize is sown about the 11th of May, and reaches maturity about the 5th of August. Sometimes maize is again sown in the kharif, ripening about the 12th December. When maize is alternated with wheat, the land is left fallow for a crop in between, i.e., ekfasli system. When the wheat has been reaped, the land is watered and ploughed, and the yellow makki called garma, sown. It is cleared about the 6th August. The system of sowing is as follows. The land is watered, and when the surface has caked it is ploughed and hurrowed and the clods are smashed up; the land is then

#### CHAP. IV .- PRODUCTION AND DISTRIBUTION.

furrowed, and holes called choka are made with a ramba. Two or Chapter IV, A. three seeds are dropped into each hole. Godi and the destruction of insects have to be regularly effected. The hot weather Agriculture and Arboriculture. crop is always poor, and, as has been mentioned, good successive crops of wheat and makki are not generally obtained bandry. Very often the hot weather crop of maize is succeeded by bájra in the kharíf; a plough with two cattle is worked by one man. Manuring is generally done before the cold weather crop of maize, and always before planting wheat or barley. This suffices for the whole year's course. Two or three days after the appearance of the crop, it is usual to water it, and godi is effected. Useless or poor plants are removed and given to the The hot weather crop matures about the 28th of August. cattle. The crop is then cut and collected in heaps (phasea). The seeds are allowed to dry in the skin, and the phassa is watched at night. When dry, the cobs are separated from the stalks, and after two or three days more exposure, the seed is beaten from the core with clubs, and the best seed set apart for sowing. The grain is winnowed, the core used for fuel and the stalks given to the cattle.

The Malliárs of Akhlás grow a fine cob. Good land and good husbandry are both required.

In Murree tahsil the land has to be highly manured in the more elevated tracts. Sowing takes place in May and June. Except in the lower lands, where the climate is warm, the crop does not mature for four months in these lands, the variety called *sattri* is grown, which ripens in sixty days. There is no rotation of crops in this tahsil as far as maize goes. It is generally sown once a year in all manured  $(lip\acute{a}ra)$  lands. If the land becomes impoverished, it is allowed to lie fallow for a year, or potatoes are tried. Only two ploughings are effected before sowing. More than two ploughings is deleterious. Manure is put in in July, August and September. The snow then falls and causes the manure to percolate the surface soil. After the snow has disappeared, the land is furrowed for sowing, which is done broadcast, eight sers sufficing for one kanál. Godi is effected soon after the appearance of the crop, and furrowing (sil) when the plants are a foot high. Mothi for cattle is sometimes sown along with the maize, and grows with it, the proportion being 1 to mothi, 2 to maize After exposure in the phassa for 15 days after reaping, the seed is beaten off the core with sticks. Sowing is always effected after a seasonable rain.

The most successful cultivators of maize are the Malliárs or Aráíns, a most industrious class, and the best cultivators in the district. Their success is obtained by constant ploughing before sowing; assiduous attention to the crop by weeding, godi; and sil; and care in the selection of seed. The finest seeds of the finest cobs are most carefully preserved for next year's sowing. In going about the district, I have frequently been struck with admiration of the way in which the

161

System of hus-

General remarks.

162

#### CHAP. IV .- PRODUCTION AND DISTRIBUTION.

Agriculture and Arboriculture. General remarks.

Chapter IV, A.

Cotton.

Aráins cultivate their maize. One of their *khets* of *makki*, about a foot high in appearance, bears about the same comparison to that of an inferior cultivation that a British regiment in column would to a street-rabble.

The Awáns are also successful cultivators of maize, and very nearly rival the Malliárs. Of course in maize cultivation, the amount of manure available, timely rainfall, and a judicious rotation of crops, are all most important factors; but what is required to improve the quality of the maize grown is a careful selection of seed by the cultivators, and the fostering care displayed by the Malliárs in bringing their crop to maturity.

The total area under maize cultivation in 1886 was 59,404 acres, in 1892 it was 61,057 acres.

Cotton is cultivated throughout the district. There will always be some cotton grown in every village, and it is cultivated on every class of soil, irrigated or unirrigated, except the very worst. Cotton is sown in April; the seeds are sown broadcast, but scantily, so that the plants shall not press upon each other. Furrowing (*sil*) is done after it has begun to come up, especially on irrigated lands, and pickings commence in the middle of September, and continue once a week throughout November. This is usually done by women and children; the husks are given to the cattle, after roasting, with their chaff or other fodder. Cotton is a plant which can be ratooned, and if another crop is desired, it is cut down in December. If it is intended to take a different crop off the ground in succession to cotton, it is necessary carefully to dig out the roots. Too much rain is bad for cotton, and it grows best in average land which, while not damp and water-logged, should be fairly moist.

The area under cotton in 1886 was 53,318 acres.

The following experiments were made at the revised settlement :--

Tahsil.				Area experi- mented on.	Total produce in sérs.	Average pro- duce per acre in sérs.	
Ráwalpindi				7.8	36	5	
Attock	•••		•••			1	
Kahuta	•••						
Murreo	•••			0.3	10	33	
Pindigheb				37.6	205	6	
Gujar Khan				2.8	36	13	
Fatehjang	••			13.5	127	9	

Rice.

Rice is little grown in the Ráwalpindi district. What there is, is mostly to be found on the lands known as *hotar* in the Murree tahsil, and it is not usually of the best quality, although there are many different varieties known in the district. Rice in the hills is grown on terraced fields, on the banks of streams and ravines from which it can be flooded. 2

#### CHAP. IV.-PRODUCTION AND DISTRIBUTION.

The ground is first flooded in • March, then ploughed up and Chapter IV, A. levelled with the harrow (maira) and weeded; the seed is then soaked for a week, and when it commences to break it is taken and scwn very thickly in a corner of the field which has been manured with drek or bhaikar leaves. It remains thus in the ground throughout Jeth (May, June), and is kept well flooded. The rice fields are kept flooded, and well ploughed up in Hár (June and July) three times, and the water well mixed into the ground, which is then levelled, and the rice plants are then taken out and planted over the field by hand at a distance of one foot from each other. This goes on until the end of July, the fields being kept continuously under water and carefully weeded. In October the rice ripens, the water is run off, and the crop is cut.

The area under rice cultivation in 1886 was 1,566 acres. Of this area, 1,089 were in the Murree tahsil. The area in 1892 was only 560 acres.

The total area of sugarcane grown in the Ráwalpindi district in the year 1885 was 1,000 acres only, of which over 800 acres are to be found in Attock, almost the whole of this being in the Chhachh. In 1892 the area was 1,559 acres. What is grown, however, is of very good quality; three kinds are cultivatedponda, kúhu, sahúrni.

The ponda and sahárni varieties are sold in the stalk, and eaten as ganderi. All the ponda grown elsewhere than in Attock is so treated, and cane grown near Ráwalpindi yields a large return in this way. The kahu is a slender variety of cane, from which the juice is extracted. Sugarcane is only grown on the best well or canal irrigated lands. Except in Chhachh, its cultivation is not an important item in the husbandry of the district. In Chhachh planting takes place from 20th March to the end of April, and the cane is usually grown in lands from which cotton has been dug out in the preceding December, the ground being constantly ploughed up thereafter to prepare it for sugarcane. The best selected canes are tied into bundles and buried in the ground in the middle of October, and they are left in the ground until the time for planting arrives. They are then taken up and are carefully cut into lengths from six inches to one foot, each containing one or more knots. All inferior, bruised or blemished portions are rejected. These pieces are then planted horizontally in the ground, which has been well ploughed and manured, about six inches under the surface, and the same distance apart. When this has been done over the whole field to be planted, water is at once let on to it, chiefly in order to obviate danger from white ants. The land is then irrigated as frequently as may be, and godi or hoeing is done several times before the cane ripens. Also, if necessary, manure is thrown in in June and July. From 15th October onwards the cane ripens.

The ponda or sahárni varietios attain a height of from four to eight feet, and a diameter of from two and a half to four

163

Agriculture and Arboriculture. Rice.

Sugarcane.

# 164 CHAP. IV.—PRODUCTION AND DISTRIBUTION.

Chapter IV, A. Agriculture and Arboriculture. Sugarcane.

inches.  $K\dot{a}hu$  from three to six feet, with a thickness of from  $1\frac{1}{2}$  to  $2\frac{1}{2}$  inches. Sales of separate canes are made, however, before the crop is ripe, in the neighbouring bazárs by the end of September. Except in Chhachh, the crops are sold standing for sale in the bazárs. In Chhachh, however, the juice is extracted by the cultivators.

The plant necessary to the extraction of the juice consists in hut or shed, a crushing press, an oven built under the shed, four or five feet deep and about three feet wide with a large iron vessel for boiling the sugar in, and sundry vessels for receiving the juice. This oven and press are set up on the borders of the field, the cane is cut and carried direct to it, and in many places in Chhachh, the cutting, pressing and boiling processes go on simultaneously. The press, which in this district is usually the Behea sugar-mill, is worked by one bullock or buffalo; a man is required to feed the press with canes, and the juice runs off into earthenware vessels known as matka. When four matkas are full, they are emptied into the karah or iron caldron, and the furnace is then lighted beneath it; the juice thus extracted is known as ras. One man is required to manage the fire, and another to watch and stir the juice as it is heated up. When the juice becomes red in colour, the fire is allowed to die out ; and the juice now of a much greater consistency is ladled out into open vessels. When it has cooled, such portions of it as are white and pure are taken and rubbed by hand and purified thus into sugar. Those portions which are less clarified are made into gur, and rolled into balls weighing from 10 to 20 tolás.

From  $3\frac{1}{2}$  to 7 maunds of gur can be prepared in this way in the 24 hours. This process is completed in this district by 15th December. A kanál of pona sugarcane in Chhachh, on the average, yields 28 maunds of juice, giving about seven maunds of gur. Káhu yields about 20 maunds per kanál, yielding five maunds of gur. Canes sold standing, to be disposed of piecemeal in the bazirs and not required for immediate sale, are buried in bundles and kept as late as the following June. The juice of the káhu variety is darker in color and inferior to that of the other varieties. When káhu gur sells for Rs. 3 a maund, ponda gur will sell for Rs. 4 or Rs. 5.

The largest area of sugarcane and the best crops are to be found in the villages round Hazro in the Attock tansil, and there is a small area of very good cane much esteemed in the Ráwalpindi basár, grown at the village of Kuri, ten miles east of the city. Sugarcane fields in the immediate neighbourhood of Hazro are very highly manured. Thirty lot ds of about three maunds per load will be thrown on to one kanál; that is, 700 maunds per acre, costing one rupee per ten loads, or Rs. 24 per acre. In outlying villages as much manure as can be gathered is placed on the fields, but it is not usual to purchase it. The canes, after the juice has been extracted, are used as fuel, and the leaves used as fodder for cattlo. -

#### CHAP. IV.-PRODUCTION AND DISTRIBUTION.

As the total area of sugarcane grown in the district is small, and its cultivation presents no very special features, and has been very fully described in the Final Reports of settlements of other districts where it is largely grown, it is unnecessary to enter into further details here.

The cultivation of potatoes is becoming yearly more common and of greater importance. Potatoes were grown in 1886 in ten villages on the banks of the Soán river in the Ráwalpindi tahsíl, in two in Kahuta, and 51 villages in the Murree tahsíl.

The soil and climate of many parts of the Murree tahsil are very well suited to the growth of this vegetable. The seed potatoes are first selected, stored in a corner of the house, covered over with grass and then with a layer of earth to protect them, as far as possible, from the damp. In the hills they are grown on all classes of soil. Before sowing the fields are ploughed up four or five times, and the clods broken up. Sowings take place between the middle of April and middle of June. Eight maunds of the smaller varieties, and ten maunds of the larger, are used as seed per acre. Straight furrows are ploughed previous to sowing, two feet apart and six inches deep, and seed potatoes, if small, or seed cuttings of large potatoes, are put into the furrows by hand at a distance of one foot from each other, and earth is then thrown over them, until the furrows are filled up.

The sprouts appear 15 or 20 days after planting; when they are about four inches long, hoeing is done and the earth loosened and turned over. In July and August, after rain, earth is thrown over the roots again, and this is done three or four times. Pigs and porcupines do much damage to potato fields, which are consequently usually fenced with thorns and watched at night. The root, too, is sometimes attacked by a parasite which destroys the crop. The potatoes are ready to take up from 1st November to the middle of December.

Manured lands yield best, six maunds per kanál being about the average on such soils; four maunds and two maunds being the average for maira and rakkar, respectively.

The cultivation of potatoes in the district is not good, and leaves much room for improvement. The crop is one which gives large and quick returns in the first year or two, after which the outturn falls off and the soil becomes exhausted owing to the absence of careful husbandry, and rotation on the part of the cultivators. This is coming to be better understood every year, and the cultivation of this vegetable, of which a ready sale can at once be effected in Murree and Ráwalpindi, may be expected to undergo great improvement. The best potato growing villages are those lying on each side of the Kashmír road between the Ghariál camp and Dewal.

The price of potatoes varies from Re. 1 to Rs. 2 per maund for good samples in the villages, and from Rs. 2 to Rs. 3

165

Chapter IV, A.

Agriculture and Arboriculture. Sugarcane.

Potatoes.

>

#### 166 CHAP. IV .- PRODUCTION AND DISTRIBUTION.

Chapter IV, A. per maund in Ráwalpindi. Inferior potatoes can be bought Agriculture and Arboriculture Potatoes.

for from 8 annas to Re. 1 per maund.

The total area under potatoes in 1886 was 1,357 acres of which 1,350 acres were in the Murree tahsil.

Experiments were made on 6.3 acres sown with potatoes in tahsil Murree. The average yield on this area was 2,353 sérs per acre.

Mách, múng and moth.

Másh, múng and moth are other autumn crops commonly met with. Moth is most frequently grown, and máng more. commonly than másh. Másh is, in this district, often grown with chari, both being than treated as fodder. These three pulses are sown immediately after rain in April, and are found in all parts of the district; they are easily grown and require little labor, and are grown in lands neither irrigated nor manured.

Moth is valued in this district as food for horses and cattle. The grain is an excellent substitute for gram, and the straw makes good fodder.

Müng and másh are only used as vegetables or dúl. Moth is not grown with mung or mash. Mung and jowar are grown together, másh always by itself.

The area under mung, moth and mush was in-

					1886.	1892.
					Acres.	Acres.
Múng		•••		•••	25,330	47,664
Moth	•••	•••	•••	•••	75,918	33,976
Másh	•••	•••	•••	•••	4,363	7,975

Jowár.

Jowár or great millet is hardly ever grown in this district for grain, but chari is not an uncommon fodder crop, and is much esteemed for this purpose. It is much grown near the Ráwalpindi cantonment, where it commands an immediate sale. It is very easily grown, gives no trouble, and with favorable rains yields a good return. The area under this crop in 1886 was 32,526 acres, in 1892 it was 67,384 acres.

No other crops are of sufficient importance to require special mention.

A table showing the average yield estimate for each crop in each assessment circle is given in the Appendix No. IV (2) of the Assessment Reports.

In the Famine Commission Report, the Ráwalpindi consumption of food district is shown as consuming 237,700 maunds of food grains beyond the amount produced in the district. This calculation was made on a population estimated at 711,256. The population given by the census of 1881 amounted to 820,542 souls, being an increase of 15.4 per cent.; but on the other hand the total area under cultivation of food grains was in that report estimated

Production and grain.

#### CHAP. IV .- PRODUCTION AND DISTRIBUTION.

at 786,672 acres, whereas the cultivated area in 1883 under Chapter IV, A. food grains was 1,063,833, so that, while the population was 15.4 per cent. below the present estimate, the cultivation was 35.3 per cent. below the actual fact. In addition to this the Production and estimated consumption of food grains was certainly too high. consumption of food It was much larger than that estimated in Jhelum and elsewhere. grain.

The estimated consumption per family of agriculturists of five persons given for the Ráwalpindi district was 1,916 sérs, for non-agriculturists 1,670 sérs. In Jhelum the estimated consumption was only 1050 sers for each class. Probably it would be quite safe to reduce the estimated consumption by 20 per cent.

The estimated produce given by the produce estimates made out for assessment purposes give a lower actual total than that given in the Famine Report, but the estimates of yield framed for that purpose, as has been pointed out by the Financial Commissioner, were much below the truth.

Calculations of this kind can never be made with any degree of exactness; but assuming that the newly cultivated lands do not as yet yield as well as lands which have been longer under the plough, it will be still safe to assume an increase in production of at least 20 per cent. giving a total produce of 7,826,000 maunds, and allowing for the increase in population, but deducting 20 per cent. from the assumed rate of con-sumption, the total consumption would be 6,240,000 maunds, leaving a very considerable margin of production in ordinary years over consumption of 1,586,000 maunds. This is of course at the best a rough estimate ; but it is probably not very far from the truth, and is certainly much nearer it than one which results in showing the consumption as larger than the production.

European industry in this district is represented by the Murree Brewery Co., Limited, with Breweries at Gora Galli and tries. Ráwalpindi and a branch brewery at Quetta.

The Company was founded in 1860 with a subscribed capital of Rs. 2, C0,000; this has been increased from time to time and now stands at Rs. 12,00,000, the present actual capital employed is about thirty lakhs.

The Gora Galli Brewery is situated on the road to Murree, 33 miles from Ráwalpindi. Brewing was commenced in 1861 but very little progress was made until 1870, when Government first granted a formal contract to the Company for the supply of beer to the British troops cantoned in the vicinity. The outturn is now about 16,000 hogsheads (24,000 barrels) annually. This brewery ordinarily employs 4 Europeans, 16 office staff and Printing Press, and 260 native workmen.

The Ráwalpindi Brewery is situated at Topi, about one mile from the Rawalpindi civil lines. Brewing was commenced in the spring of 1889 and the outturn is about 6,000 hogsheads (9,000 barrels) annually. This brewery ordinarily employs 2 Europeans, 6 office staff and 180 native workmen.

European indus-

Agriculture and Arboriculture.

# 167

Digitized by Google

### CHAP. 1V .- PRODUCTION AND DISTRIBUTION.

Chapter IV. A. Agriculture and Arboriculture. tries.

168

The Quetta Brewery is situated at Keráni at the foot of the western hills, 3 miles from the city of Quetta. Brewing was commenced in February 1885 and the outturn is now about European indus. 4,000 hogsheads (6,000 barrels) annually. This browery ordinarily employs 2 Europeans, 4 office staff and 80 native workmen.

> The Malt for Gora Galli and Ráwalpindi Breweries is made from barley grown in the Hazára, Pesháwar, and Rewári districts, and for Quetta Brewery from barley grown in the Peshin valley. Hops are imported from England, Bavaria, California, and Australia, and small quantities are purchased from the Kashmir State (where an experimental hop garden was started by this Company) and from the Chamba State. Experiments in hop cultivation are now being made in Quetta and the Kurram.

The head office of the Company is at Gora Galli from April to October and at Ráwalpindi from November to March, in each year.

The Company is under the management of Mr. James Brown.

Arboriculture.

Large groves of mango trees are not met with in the Ráwalpindi district, but isolated trees, or groups of five or six are found in some of the villages of the plain tract of the Kahuta tahsil, and in a few villages in the north of the Gujar Khan and Ráwalpindi tahsils. These trees are cultivated in 91 villages in Kuhuta, 8 in Gujar Khan, and 13 in Ráwalpindi, and are a source of considerable income to their owners.

In Sikh times these were regarded as the property of the State, and their fruit was always taken by the rulers of the tract, and on this ground some of them were sold by auction after annexation. They grow in all soils except clays, and parts of the tracts near the foot of the hills appear well suited to their cultivation. Mango seeds are sown in July in groups about six inches apart, with only one inch of soil above the seed. After two years the sods containing the roots are taken up, and transplanted to some favorable spot. This is done also in July. They then require water, old manure, and earth-salts (kalar), and are protected from the wind by a circular hedge, the southern side being left open. For five years the plants are watered every third or fourth day. Eight years after transplantation the trees begin to give fruit. The trees sprout in March, and the fruit forms in April and ripens in August, and the fruit is over by the end of September.

The weight of the fruit varies from two to six ounces. It sells for preserve, unripe, at from 12 to 20 sers per rupee. Ripe mangoes sell from 12 annas to Rs. 2-8 per hundred. A good tree will yield Rs. 100 per annum; an average one from Rs. 20 to Rs. 40; a very inferior tree from Rs. 2 to Rs. 10. These prices are those obtained by the owners from Khatris who contract for the fruit yearly.

#### CHAP. IV.-PRODUCTION AND DISTRIBUTION.

Mango trees in this district grow to a height of 35 feet. In a few places the better kinds of mangoes have been planted. Those usually met with, however, are country and inferior varieties. The best mangoes in the district are to be found at Saidpur, Mandla, Thoa, and Palákhar. The following different species, as locally known, are to be found in the district—seta, golattha, chanja, ambi, khatta amb (small and large), málpech, sandhúria, Malda, Bombay, makhan, alúwíla, gidmár, a very small variety. Sardár Suján Singh has lately planted some of the superior varieties in his garden at Ráwalpindi ; but none have yet arrived at maturity. Fruit trees of various kinds are found in considerable numbers in the hill tracts of Murree and Kahuta, and their produce is a valuable addition to the resources of the villagers.

Walnuts and the amloks (Diaspyras lotus) ripen in the cold weather; alucha-bohkara plums (Prunus domestica), náspátí, and nák or pears (Pyrus communis), hari or apricot (Armeniaca vulgaris), aru or peach (Amygdalis Persica), which, however, are not very sweet, and plantains are all common. The value of the fruit harvest in the hills was estimated at from Rs. 15,000 to Rs. 20,000 per annum in 1885.

In the Ráwalpindi and Attock tahsíls, in a few favored spots, *lokúts* (*Eriobolrya Japonica*) and *aluchús*, limes and plantains are grown. Melons are grown in large quantities in Chhach; the annual value of this fruit is estimated at upwards of Rs. 20,000.

The forests of Murree and Kahuta, that is to say, the hill forests of the district, have been made the subject of an exhaustive Forest Settlement. The Forest Settlement of the large reserve, known as the Kála Chitta Forest, has also been completed. A general description of this tract has been already given at pages 6 and 7, and of the Murree and Kahuta forests at pages 5 and 6. In addition to these, which are the chief and most important forests in the district, there are a number of Forest rakhs which were demarcated at last settlement or soon after it, and the settlement which was revised by Colone! Wace in 1874. These were brought under the Forest Act, VII of 1878, and gazetted as reserves in Punjab Gazette, pages 73-74, dated 6th March 1879; Notification No. 95 F., dated 1st March 1879. The principal of these are the Márgalla reserves ; the Khairi-Múrat rakh, and the Bagham rakh. The Márgalla rakh is situated on the Márgalla spur, described on page 43. A great. portion of it is given up to form grass preserves for the cavalry and artillery quartered in Ráwalpindi, and a large part of it is burdened with grazing rights, which much reduces its value. The Khairi-Múrat rakhs, are situated on the Khairi-Múrat hill described on page 9. They are not burdened with rights, and although at present they contain, very little forest produce, having been almost completely denuded, they are yearly improving and will one day prove of considerable value.

Chapter IV, A.

169

Agriculture and Arboriculture. Arboriculture.

Forest.

#### 170 CHAP. IV.-PRODUCTION AND DISTRIBUTION.

Chapter IV, A. Agriculture and Arboriculture. Forest.

The Bagham reserve, which is situate in the north-east of Gujar Khan, is the only reserve, and indeed the only piece of forest land in the tahsil. It has considerable capabilities, but its value is destroyed by the unrestrained grazing rights, far in excess of their requirements which have been conceded to the surrounding villages, and as it is impossible to close any portion of it, it is, from a forest point of view, practically useless as a reserve.

Tamair, Maira and Belgalla are three rakhs, situated at the foot of the Murree hills in the Ráwalpindi tahsíl. These, too, are completely overburdened with rights and of little value. The Khairimár and Kawagar rakhs are situated on the hills of which they bear the names, and which have been described on page 8. They are not overburdened with rights, and will one day be useful fuel reserves. Kauliál is a rakh situated south of the Khairi-Múrat range, and is not of great value. A list of reserved forests in the Ráwalpindi district, exclusive of the Kála Chitta and Murree and Kahuta reserves, is given below.

The Kála Chitta reserve, which is formed from three different tahsíls, Pindigheb, Attock and Fatehjang, amounts to 93,361 acres, of which only 39,851 acres are burdened with rights. There are twenty-three reserves in Murree amounting to 30,463 acres, and twenty-four reserves in Kahuta amounting to 35,055 acres. In addition to these there are thirty demarcated protected forests in tahsíl Murree, amounting to 23,232 acres, and twenty-six protected forests in Kahuta aggregating 20,125 acres.

	Name.									
	 						—— -	Acres.		
Márgalla	 				•••			1,930		
Tamair	 							3,36		
Maira	 							1,25		
Banigalla	 							76		
Khairi-Múrat	 		•					13,77		
Kauliál	 							1,207		
Khairim <b>ár</b>	 							2,26		
Kawagar	 							3,159		
Bagham	 							5,91		

List of reserves.

The total reserved area in the district is, therefore, 192,511 acres, of which 130,837 acres are either free of rights or only burdened with rights to way and water; and the total area of demarcated protected forests is 43,357 acres, which are burdened with rights of grazing, grass cutting, fallen dry wood and brushwood, timber for houses on application, and wood for agricultural implements, graves and cremation, free. These protected forests are also studded with cultivated plots included in the lands of their parent villages, but as no increase in cultivation will be permitted, and timber can only be taken on express

#### CHAP. IV .- PRODUCTION AND DISTRIBUTION.

permission, these forests are not without their value, were it only Chapter IV, A. considered as relieving the reserve from pressure.

The forest growth of the district was thus described by Mr. Elliott, for several years Deputy Conservator of Forests Forests. in Ráwalpindi, in 1885 :-

" The hill forests are characterised by pine and oak as the chief products; in the extreme north of Murree, pinus excelsa, quercus dilatata and incana, together with populus alba and cilliata, cedrela toona, var serrata, ulmus wallichiana, celtis Australis, acer villosum and pictum; *wsculus Indica* in the higher forests; while south of Murree grow pinus longifolia and quercus incana with some annulata, pyrus variolosa, cornus macrophylla, acacia catechu; and descending lower, modesta, pistacia integerrima, zizyphus jujuba, eugenia, jambolana, dalbergia sissu, olea cuspidata, &c. The lower Kahuta forests present the curious mixture of pinus longifolia and dodonæa burmanniana with hardly any other tree or bush. The pine forests (longifolia) are very liable to distructive fires, often lit by villagers with the intent of burning off the thick layers of pine needles which destroy the grass. The chief brushwood plants are indigofera heterantha, berberis aristata, carissa diffusa. 'The pine (chil) is largely used for building in Ráwalpindi and throughout the district; while the oak, acacia, olive and other hard woods are used in large quantities for fuel, and conveyed by camels and bullocks to Ráwalpindi. There are no cart roads, except that from Ráwalpindi to Murree.' Hitherto the Government and villagers have had a kind of commonality, the former claiming all trees of spontaneous growth, while the latter have liberty to graze their cattle everywhere they please, and to cut wood for domestic purposes without restriction. Trees for building are granted free on application to Tahsildars. The sale only is prohibited. It will thus be seen how very little control over these forests has been possible by the Forest Department. They are, however, now under demarcation ; reserves are being selected; and the rest of the country will probably be protected under Chapter IV, Act VII of 1878.

"The plain reserves under this Department are as shown in

\_\_\_\_\_

Márgalla 1,930 Tamair 3,368 Ráwalp Maira 1,257 tab Banigalla 765 Khairi-Múrat 12,775 Fatehja Kauliál 1,207 tab Kháirimár 2,261 Att Kawagar 3,159 tabu	
Kawagar 3,159 tah	síl. ng síl. oc <b>k</b> síl.
Bagham 5,910 Gujar K	lhan sil.

the margin. Each of these, except Qauliál, may be described as consisting of a hill standing out from the surrounding plains. Márgalla is the south side of the range where the Hazára hills abruptly come to an end; the upper boundary of the reserve is, generally speaking, on the top of the hill, and forms the boundary of the districts of

171

Agriculture and Arboriculture.

The hill forests.

The plain forests.

#### 172 CHAP. IV .- PRODUCTION AND DISTRIBUTION.

Chapter IV, A. Agriculture and Arboricul ture .

Ráwalpindi and Hazára. The highest point is 5,200; from 3,500 upwards the chil (pine and pistacio) occurs ; below this the vegetation is the same as elsewhere in the plains reserves, viz., The plain forests. acacia modesta and some catechu, olea cuspidata. Peculiar to Márgalla are mallotus phillippinensis which forms occasionally fine and dense thickets, bambusa stricta in patches here and there, also buxus sempervirens. Of brushwood comes first dodonaa, a most useful plant, justicia adhatoda, prinsepia utilis, celastrus spinosa, carissa dijjusa, &c. Dodonara and justicia form the fuel of the poorer inhabitants of Ráwalpindi ; the former burns well when green, and forms a good roofing material, as white ants do not eat it while both are used in immense quantities for limeburning.

> "Tamair, Maira and Banigalla are the last spurs jutting out into the plain from the Murree hills. Khairi-Múrat is an isolated hill about fifteen miles long, running east and west, about twelve miles west of Rawalpindi station; it bears the usual trees, with capparis aphylla, which does not grow elsewhere. Kauliál is a raviny piece of waste ground, south-west of the west end of Khairi-Múrat. Khairimar and Kawagar are isolated hills in Attock tabsil; the latter is almost entirely covered with olive, whence its name (Mount of Olives), and produces a prettily marked marble-like stone; the formation is limestone. The former is close to Hasan Abdál on the Grand Trunk road. It is, as its name implies (Khairi Már, sandal-destroying), a precipitous hill of limestone. In these reserves the Government has entire control, with the exception of a small portion of Márgalla, where grazing rights exist, and in Tamair, Maira and Banigalla, where grazing and cutting dry wood is allowed to the villagers. The great Kála Chitta range runs from near the Grand Trunk road in the Ráwalpindi tahsil due west to the Indus. It bears olive, acacia modesta, dodonwa and justicia, while towards the Indus reputonia burifollia becomes common, and rhazya stricta takes the place of *justicia*.

"The formation of the Murree and Kahuta hills is tertiary sandstone, with the exception of a small limestone spur at Tret and another below the depôt barracks. The Márgalla range is limestone, jurassic and triassic, with the usual tertiary sandstone foundations; the isolated hills Khairi-Múrat, Khairimár, and Kawagar are also jurassic limestone. The Kála Chitta range is jurassic and triassic limestone, except on the Pindigheb side where sandstone appears, thus accounting for the name, as the prevalent huc of the limestone is whitish grey, and that of the sandstone dark grey and red, weathered into black.

"In the plains reserves camel and bullock carriage is everywhere available, and in many places, the railway, both the Pesháwar and Kohát branches, comes into play. The rakhs were selected by District and Settlement Officers, and reported on as demarcated in September 1865 by the Deputy Commissioner. They were made over to the Forest Department in 1869-70.

7

#### CHAP. IV .- PRODUCTION AND DISTRIBUTION. 173

The reserves in the plains were gazetted in Notification 95 F., dated 1st March 1879, Punjab Gazette, pages 73-74, dated 6th March 1879."

In addition to these forests, there are a number of rakhs Grass district marked off at last settlement as belonging to Government, rakhs. which are usually leased out annually to contractors.

The total area of these rakhs is 89,593 acres, distributed as follows in the various tahsils:-

fahsíl.	Name (	of rak	h.		Area in acres.	Tahsíl area.	REMARKS
	Tráp Narián				2,766		-
	Makhad	•••	•••		7,625		
	Nakka Kalán		•••	•••	942		
	Maira Nalhad	•••	•••	•••	4,598		
	Uttrán	•••	•••	•••	2,954		
	Dhok Míla			•••	2,220		
	Gokhi		•••	•••	1,002		
~ 1	Tárabera	•••		•••	2,046		•
PINDIGHEB.	G 111			•••	4,992		
E9	Saulian Chitti	•••	•••	•••	7,725		
a	Guliál	•••	•••	•••	16,998		
N.	AC 1	•••	•••	•••	3,274	· · · · ·	
- A	* * * *	•••			1,240		
	Jabbi Táwín				8,901		
	Kot Chhajji			•••	. 276		
	Do. A.	····	•••	•••	1,057		
	Do. B.			•••	338		
	Aránwáli				960		
	Bhatiot		•••	•••	478	70,392	
	5						
E.	Attock	••	•••		4,721		
Αττος κ.	Lundi	•••	•••	•••		1.001	
۲V	Kandháripur	•••			171	4,981	
•							
LEH NG	Bagra	•••	•••	•••	1,295	0.075	
FATEH- JANG.	Dúngi	•••	•••	•••	5,080	6,375	
	Pind Ránja	•••			251		
	Adiála	•••	•••		2,892		
. I	Dhamiál	•••	•••		973		
Ę I	Takhtpari	•••	•••		2,178		
12	Lohi-bhír	•••	•••		931		
E	Topi	•••	•••		377	<b>F</b> 0 ( <b>F</b>	
RAWALPINDI.	Banda	•••	•••		243	7,845	
	Total a					89,593	

. .

174

#### CHAP. IV .- PRODUCTION AND DISTRIBUTION.

Chapter IV, B. Domestic Ani-

mals. Grass district

rakhs.

These rakhs contain no timber, and some of them nothing but grass; others have a fair supply of firewood, and many of them are well suited for treatment as fuel and fodder reserves.

It is difficult to get trees to grow in many parts of the western tahsils, but in the eastern portions of the plains of the district, drek, shisham, sarin and acacias, such as khair and phulaa, usually grow freely and well, and most of the roads in these parts are shaded by rows of such trees. This is especially the case with the road from Ráwalpindi to Bhárakao, and the Núrpur, Saidpur, Kuri and Cherah roads.

# SECTION B.-DOMESTIC ANIMALS.

Live-stock.

Statistics of cattle according to the census taken at the first regular settlement and at the revised settlement are given here in a tabular form :---

	AGR	ICULI	UBAL.			No	n-Agr	ICULTU	BAL.			
Last and present statistics compared.	Buffaloes.	Bullocks.	Total.	Cows.	Milch buffaloes.	Camels.	Donkeya.	Horses.	Mules.	Goats and sheep.	Total.	Grand Total.
First Regular Settlement.	4,200	1 15,061	149,291	107,570	30,157	5,402	14,003	10,295	4,350	177,0771	348,963	498,244
Revised Settle- ment, 1893.	4,805	162,565	167,370	138,306	41,598	21,1 10	33,258	9,296	1,911	417,144	065,666	833,085

Too much reliance is not to be placed on these figures especially those for the first regular settlement; the enumeration of cattle in the plains is always a matter of difficulty, and in the hills entirely correct results are not to be hoped for. The process was carried out at the revised settlement with much care, and the results may be taken as fairly approximate. It is clear that the number of cattle of all kinds now in the district is considerably greater than it was at the time of the first regular settlement, though the figures may not show the increase with any great degree of exactness.

The number of cattle cannot, however, be expected to go on increasing in the same degree; cultivation has been enormously extended, and the tendency already is in many places, and will shortly be throughout the plains of the district, only to keep such cattle as may be necessary for agricultural purposes, and to diminish the number of all superfluous beasts. The action of Government in reserving and protecting large areas of forest, however, although at first it may appear to the people themselves likely to have a different effect, will do much

#### CHAP. IV.-PRODUCTION AND DISTRIBUTION.

to prevent any decrease in the number of cattle in the future, by preserving them in times of distress and scarcity of fodder, and by providing large areas secure from denudation.

The breeds of horned cattle of the district are not good; the cattle found in the hills are hardy but small; those of the plains are of an inferior breed to those of many other parts of the Province. Bullocks used in ploughing are worked from their fourth year, and generally last till they are from 10 to 16 years old. In April, May and June, plough bullocks get *bhúsa*, or chopped straw, and while in work half a sér of *khal*, or oilcake. Bullocks used as beasts of burden usually get a small feed of grain daily as well.

In July and August they are fed on green grass, and from September to March on the straw of autumn crops, known as tánda jowár, bájra, missa (the straw of moth). Favorite and valuable animals are also occasionally allowed to graze in jowár and moth fields when the crops are still young. Sarson, and occasionally young wheat, are also used as fodder for bullocks. In the hills more grass is used and less of other kinds of fodder. The price of plough cattle varies very greatly. A plough bullock may cost from Rs. 25 up to Rs. 100. Their price has risen much of late years. Cattle used for carts rarely cost less than Rs. 40 each, or Rs. 80 per pair.

The number of carts in the district has also much increased owing to improvement in the roads, but carriage throughout the district, immediately that the main roads are abandoned, is entirely conducted by means of beasts of burden, camels, mules, donkeys and bullocks; the unmetalled roads of the district are usually unfit for wheeled traffic.

The cows of the district are not good milk givers. Attempts have been made to improve the breed of horned cattle by the introduction of well-bred bulls from Hissár, but not with much success, these animals being too big for the indigenous breed; the importation of some small, strong, well-bred bulls, however, would probably do much good. Cows for milk are freely imported from other districts; those belonging to the tract give from half a sér of milk up to five sérs per diem. The hill cattle give very little milk. A cow in the Murree hills, of indigenous breed, giving as much as one sér of milk a day is a rarity.

Cows drop from 4 to 7 calves, before going barren, and cost very various sums from Rs. 5 to Rs. 40. Cows, when not in milk, are frequently used for ploughing as well as bullocks in the Ráwalpindi district. Fourteen Hissár bulls are kept in the district, three in the Ráwalpindi tahsíl, two in Gujar Khan, three in Pindigheb, five in Fatehjaug, and one in Kahuta. These cost Government nothing to keep, as they are entrusted to the care of landowners of position, and are allowed to roam at large.

Chapter IV, B. Domestic Animals. Live-stock.

#### 176 CHAP. IV.—PRODUCTION AND DISTRIBUTION.

Chapter IV, B. Domestic Animals. Cattle diseases. Cattle diseases are at times very prevalent in this district, and are often very fatal. Eleven different diseases are reported to be known. The most fatal are :---

Gari or ghotu, a swelling of the glands; animals thus affected rarely survive. The only attempt made to cure it is by pronouncing spells over the animal. It is infectious.

Tak or taku, which comes at all seasons; the animal ceases to eat, the body swells, and the skin becomes limp, and the temperature falls.

Bari zahmat, or wah, a kind of dysentery. Wah also is now used for rinderpest.

Mokhur, the foot and mouth disease. Animals affected are carefully separated from the others.

Pharún, accompanied by cough.

Dhakh, a disease of the mouth.

Ching, pilchi, tah and tili, the last disease of the spleen, are vernacular names for less common affections. When kine are affected with mokhur, it is considered very beneficial to hunt down a jackal with dogs, and then to drag his dead body round the affected animals.

The buffaloes of the district, like other horned cattle, are of inferior breed. Male buffaloes are used for ploughing, and more commonly in the working of wells.

Cow buffaloes give more milk than cows, from two seers up to as much as twelve seers per diem, and drop from five to eight calves. They are fed much as other cattle; milk buffaloes are more carefully looked after when in milk than other kinds. Milk buffaloes cost from Rs. 15 upwards; even Rs. 100 will be given for a very good one. The male costs much less, from Rs. 12 to Rs. 40.

Camels are bred in many parts of the district, which is very well suited to their production and maintenance. They are, however, most destructive of forest growth, and as the waste area for their maintenance has diminished, and is likely to still further diminish, there is danger of a decrease in their number occurring in the future. This is a question which requires the attention of the District and Forest Officers, as such a result would be much to be regretted.

The camels of this district are a fine breed, and situated as the district is with a large cantonment in its centre, the encouragement rather than the discouragement of their production is a matter of public importance. Camels bring in large profits to their owners, and are not animals used in agriculture; consequently, it is fair and right that their owners should not be allowed to graze freely over neighbouring forest which are the property of Government, but should be called upon to pay reasonable fees for the privilege. The number of camels in the district appear to have decreased from 24,149 in 1885 to 9,334 in 1893.

Camels.

#### CHAP. IV .- PRODUCTION AND DISTRIBUTION.

Camels are made to carry light loads when two years old, Chapter IV, B. and are considered full grown at seven years. While still at the mother's foot, the young camel is known as toda or  $lih_{\dot{\alpha}k}$ . From this period up to two years as chhattar; when three years old as  $tirh_{\dot{\alpha}n}$ ; four years dok; five years as chocka; six years as chhigga; seven years and upwards as They usually work until twelve years old. They jawún. browse on trees and shrubs, such as jand and phulaa, and occasionally get túrámíra and green moth, of both of which they are very fond. The absence of carts, except on the metalled roads, makes camels peculiarly valuable in this district. The price varies from Rs. 30 to Rs. 120; a fair average beast can be purchased for Rs. 70 to Rs. 80. The camels of this district are rarely ridden and do not make good sawári camels, but they are strong and enduring, and excellent beasts of burden.

The diseases from which camels suffer much in this district are-Múwára, malli, from cold or wind stroke.

Akar, under which the animal becomes almost rigid.

Joga, a very fatal disease, considered very infectious, in which the whole body swells, and the animal cannot eat.

Pira, accompanied by eruption on the skin.

Donkeys are numerous in the district, are employed in all Donkeys. kinds of carriage, especially that of stone, and are strong, hardy and useful animals. A native proverb ascribes to the district a capacity for producing only donkeys and stones. This is not fair to the district at large, which, however, undoubtedly produces a fair share of both. The best donkeys are owned by the Bhábrás, a trading class of Ráwalpindi. They are also much employed by Odhs, a hard working class who quarry stone and carry it on donkeys. The price of donkeys varies from as little as Rs. 5 for the miserable little animals, occasionally seen staggering under a load, to Rs. 100 for the best, which will carry an enormous load of grass which almost hides it from view, with a lazy grass-cut perched on the top of the whole.

Mule-breeding has taken a strong hold upon the district, and many fine mules are produced. The high prices recently obtainable for these animals has given their breeding a still further impetus, and has acted injuriously upon the horse-breeding of the district. During the year 1886, mule purchasing operations were going on ; the limit of average price laid down was Rs. 350, whereas the average price laid down for remount purchasing committees for Bengal Cavalry regiments was only Rs. 200, or little in excess of that sum. Seeing that a mule commences work much earlier than a horse, that he requires much less care, and is much more hardy, and is readily sold, it is not surprising that mule-breeding should be frequently preferred to the more precarious horse-breeding. In 1893 the average price paid for mules was Rs. 197, that for Bengal

177

Domestic Animals. Camels.

Mules.

#### 178 CHAP. IV.—PRODUCTION AND DISTRIBUTION.

Domestic Ani-

mals. Mules. Cavalry remounts was Rs. 323. High prices are however given for horses purchased for the British Cavalry and Artillery.

Mules when two years old are known as deohri; when three years old as dowák; and from five years old as jawán, being full grown. They are, however, worked after their third year to their eighteenth. The best mules are to be found in the Naráli iláka of Gujar Khan, in the group of villages round Basáli in the Ráwalpindi tahsíl, and in the villages on the Soán banks in the Fatehjang tahsíl. Many mules are kept by the Khatrís of the district. Their price varies very much, from Rs. 50 to Rs. 500 for the female, which is considered much superior to the male, and from Rs. 20 to Rs. 200 for the male. Many are sold annually at the Ráwalpindi horse fair, and at all times of the year for employment in mountain batteries, transport and elsewhere.

Sheep and goats.

Large flocks of sheep and goats are kept in certain tracts of the district, in the Murree and Kahuta hills on the east, and on the borders of the Kála Chitta tract in the extreme west. They are of inferior breed. The goats are chiefly kept for their hair, and because they breed rapidly, and their young furnish meat for their owners, and the female goats continue to give milk after their young have been taken from them. Chhats, boris, or large packing bags much used in the district, are made of goat's hair. Sheep are kept for wool and for their produce. Blankets are made from their fleeces. A goat fetches from Re. 1 to Rs. 8 for a very good one giving a large amount of milk. A sheep from As. 8 to Rs. 3.

Milk goats give from half a sér up to two sérs of milk per diem.

The fat tailed sheep, or *dumba*, is the breed met with in the western tahsils, but is never seen in the eastern portion of the district; the breed there met with being the short tailed Hazára sheep. The *dumba* does not thrive in Murree hills, it requires a good deal of grazing with a warm climate. The *dumbas* of Makhad are the best breed of sheep in this district. Only one ram is kept in the district by Government, it is in charge of Malik Hayát at Bhallar-jogi, but the people do not make much use of it for their sheep in that part of the country, preferring rams of the *dumba* species, which this is not.

A disease known as *phrikki* or *tainki* is often very fatal to both sheep and goats; the zamíndárs know no remedy for it, and it comes on and proves fatal in a very short space of time, the animal often succumbing as if shot.

Paun or khárish is a sort of mange.

Zahmat or wáli, is a kind of dysentery.

Thandi is a disease of mouth accompanied with cough.

Fhrikki or thandi is considered very infectious.

Another affection, of which the symptoms are great debility, inability to eat, and general collapse, is known as budhi.

#### CHAP. 1V.-PRODUCTION AND DISTRIBUTION.

Fowls of good breed are kept in every village in the district in large numbers, chiefly for sale, but also for use by their owners as food. They are a source of considerable income. In the hills especially, very large numbers are kept, commanding as they do a ready sale in Murree during the summer. In some places ducks are also kept, being valued chiefly for their eggs.

There is a small piggery kept by a pensioner in the neighbourhood of the Murree Sanitarium.

#### Colonel Cracroft says in his report-

"There are some fine breeds of dogs in the district. One is similar to a pointer in shape, has a good nose, and is used as a retriever, and also hunts up the game. The other is like a grey hound, probably imported from Persia, the breed of which it resembles, it is a very savage animal; there is also in some parts of the district a shepherd dog, with curly hair very like the Scotch breed. The common pariah is a much better bred looking animal than I recollect seeing in the Lower Provinces. All these facts appear to indicate a favorable climate."

The dogs of the district must have degenerated since Colonel Cracroft's time, the curly-haired shepherd dog, very like the Scotch breed, is not now to be seen; but in all other respects the description still holds good. The *pariah* is indeed a very different beast here from that of districts further south.

Horse-breeding is much practised in the district, many parts of which are well suited for the purpose, and many good animals are annually produced. Colonel Cracroft says in his report on this subject—

"The best horses are to be found in the tahsils of Pindigheb and Fatebjang, where the tenures being zamindári and the estates large, the landholders have better means for breading. Captain Cooper of the Stud Department greatly approved of the breed of horses he saw in these subdivisions. They are generally fiery and well bred, though sometimes slight and small There are at present five Government stallions in the district.

"This is the best tract for breeding horses in the district; and were reservoirs of water or lakes formed in the Chitta Pahár, it is believed that large areas might be turned into excellent pasture ranges, and the tract might become a fit one for breeding horses on an extensive scale. The great obstacle to free breeding is the scarcity of water and the consequent absence of fodder. The horses are in good years allowed to roam at large. The breed of Jandal horses used to be noted for its blood and wiry strength. The village of Mithiál has a great reputation for its horses. But the colts are seldem kept beyond one year, and are then sold to Khattaks and Patháns, Trans-Indus. It is found that the cost of stable feeding necessary in dry years, which unfortunately almost forms the rule, not the exception, is far too expensive."

Chapter IV, B. Domestic Animals, Fowls.

179

Dogs.

Horse-breeding.

Horses and mules.

Horses of Jandal.

#### CHAP. IV .- PRODUCTION AND DISTRIBUTION.

Chapter IV, B. Domestic Ani-

These observations do not apply altogether to the present state of affairs. The best horses are bred in the tahsils of **Domestic Ani-Fatebjang and Pindigheb**, but few horses are bred in Horses of Jandal. Jandál; the best known horse-breeding tracts are in the southern portion (or Síl iláka) of Pindigheb and in the Gheb iláka in the west of tahsíl Fatehjang, in the Khattar tract north of the Kála Chitta range in tahsils Fatehjang and Attock, and in a few villages as Sapiála and Ariála in the western portion of the Ráwalpindi tahsíl; horsebreeding is however by no means confined to these tracts.

> In the Narrar hills, a breed of small, hardy, wiry horses is found, which are much prized, but there are not many of them. The fodder usually given to horses in this district is grass from April to August; from September to January they get chari and the straw of moth; in February and March they are fed on young wheat; and in winter are usually given various masálás or spices, as gur, oil, majith, turmeric, and so on.

> The grain given to horses varies according to the taste of the owner,  $b\dot{a}jra$ , barley, moth and gram being all in common use. Moth is an excellent grain for horses.

Foals intended for exhibition at the horse fair get balls of butter and turmeric, and butter and pepper, to put them into "dealer's condition" as well as cow's and goat's milk. Colts and fillies are, too, often ridden in this district when only two years old, and are often put into regular work at three. Several of the large landowners have formed runs for young stock, with very good results, but horse-breeders, who are unable to do this, continue to spoil the produce by tying them up, as soon as they cease to follow their dams, in dark and close quarters.

The number of horses available for remounts in the Bengal Cavalry must always be a point of great importance and interest connected with horse-breeding, and in regard to this it may not be out of place to glance at certain difficulties under which zamíndárs labor in regard to meeting this demand.

In the first place horses are useless to the ordinary zamindár for any purpose except show. He does not require them to ride, and they are not employed in any way in the husbandry of his fields. He can, therefore, only keep them to sell at a profit. Now, the officers buying for their regiments will take nothing under a certain age, or a certain height, four years being the limit of the one, except in very special cases, and 14.2 hands the limit of the other; and they will only buy horses which they believe to be sound. They are also tied down to a certain average price. The appointment of a committee and then of one remount agent to buy horses for the Bengal Cavalry also had a deterrent effect, and though this plan has since been abandoned and a return made to regimental purchasing, the mischief done has not yet disappeared.



#### CHAP. IV .-- PRODUCTION AND DISTRIBUTION.

The natural effect of all these considerations is that the average zamindár prefers to breed mules which require less care, which he can sell without difficulty at an early age, and which are better beasts of burden than horses or ponies, and which give him far less trouble and anxiety, and for which he can actually get a higher average price than he can for his horses.

If he does decide to breed horses rather than mules, he is still strongly tempted to part with his animal as a yearling or two-year old, as soon as he can get a remunerative price, before it has become unsound through being too early worked and other injudicious treatment.

Thus the source of supply of horses of mature age is still further diminished, and the only zamindárs who are likely to continue the practice of horse-breeding are large landowners who desire to do so only in part for profit, and in great measure for show, and who, not being pressed by necessity to sell, may be expected to hold out for their own prices.

A good supply of animals, of a class not useful in agricultural pursuits, can only be expected, however suitable the tract may be for their production and maintenance, when the price to be obtained for them is sufficiently attractive to render them obviously a good investment for the horse-breeder; and it cannot be expected that animals which are useless to him, except for sale, and which he knows likely rather to deteriorate than improve in his keeping, will be kept by the average breeder one day longer than he can help. Consequently, many of the animals bred in this district are sold very young indeed, across the Indus or wherever there is a demand for them. Government now buys young animals for the purpose of mounting British Cavalry and Artillery and thus secures some of the best young stock.

To improve the breed of horses and mules in the district, Government stallions and stallion donkeys are kept in Ráwalpindi itself, at each tahsíl head-quarters, and in selected villages, for the service of zamíndárs' mares.

Branded mares are served free of charge, unbranded mares have to pay a heavy fee. This arrangement is probably advantageous on the whole as preventing the sale of brood mares, but it is not always liked by the breeders. And it is very doubtful whether some of the restrictions on the transfer of branded mares ought not to be withdrawn.

There are in all 22 stallion horses; 12 in the Ráwalpindi tahsíl, 2 in Attock, 4 in Gujar Khan, 3 in Pindigheb, and 1 in Fatehjang, their keep costing in 1892-93 Rs. 4,195.

The number of donkey stallions is 67; in Ráwalpindi 39, in Attock 3, in Gujar Khan 7, in Pindigheb 5, Fatehjang 7, Kahuta 5, and Murree 1, their keep costing in 1892-93 Rs. 6,706.

Chapter IV, B. Domestic Animals. Horses of Jandal.

#### 182

Chapter IV, B. Domestic AniCHAP. IV.-PRODUCTION AND DISTRIBUTION.

mals. Horses of Jandal. The following table shows the distribution of these animals throughout the district :--

					P HO			Dı	ITAIL	07	DOXI	IT B	TALL	1031		DET	,
Tamsil.	Name of stud.	rotter.			bred Eng-	ė						d.				BOAL HOI	
		Norfolk Trotter.	Arab.	Half-bred.	Thorough-bred lish.	Australian.	Total.	Italian.	Panjábi.	Persian.	Arab.	Home-bred.	Bokhára.	French.	Total.	Arab.	Total.
Ráwalpindi	<b>Ráwa</b> lpindi	3	1	1	3	1	9	12	8	6	3	1	1		26	1	1
,,	Sangjáni	2					2	2		,	1				3	•••	•••
,,	<b>A</b> dyála	1					1	1	1		1				3		
	Riwát							3		1					4		
.,	Saidpur								1	2					3	1	1
Gojar Khan	Gujar Khan	1		1			2	1	1	•••	1				3		•••
,,	Jatli		2				2		1	1					2	•••	
••	Mandra									1				1	3		
Attock	Hasanabdál	1					1	1							1		
,,	Hazro	1					1	1		1				i	2		***
Pindigheb	Pindigheb	1					1	2							2		
,,	Khunda		2				2	8							3	1	1
Fatehjang	Fatehjang	1					1	1	1	1					3		
,,	Dhrek	İ						2							3		
	Jungle							1						]	1		
••	Chahan								1	İ	1			[	1		
Kabuta	Kahuta	۱						1		1	1				3		
,,	Kallar		ļ					1					1		2		•••
Murree	Tret							1							1		
	Total	11	5	2	3	1	22	33	8	14	8	1	2	1	67		-
	L	!	<u> </u>				<u>!</u>			L	_	<u>.</u>	•	<u> </u>	L		<u></u>

Statement showing the distribution of stallions throughout the district on 1st April 1887.

The presence of these animals has undoubtedly dono much to improve the breed of horses to be found in the district, and still more to improve the breed of mules. Vernacular treatises on horse-breeding have been distributed to breeders, with some good effect. Young stock are now better managed than formerly by those who have it in their power, but the conditions under which they live do not admit, in all cases, of any very great improvement in this respect on the part of the small owners of stock.

The richer zamindárs who have taken up horse-breeding have, many of them, established runs and paddocks for their

#### CHAP. IV .- PRODUCTION AND DISTRIBUTION.

young stock, with excellent results. Among the best of these are those of Sirdár Fateh Khan in tahsíl Fatehjang aggregating 1,000 acres; of Jahán Khan at Sahwál; Itabár Khan at Khunda; Sirdár Fakír Muhammad Khan at Makhad; Nawab Khan, Malik of Pindigheb, at Thatti-kalri ; Amír Haidar Sháh, son of Mahdi Sháh of Sangjáni.

There are in all 57 of these : 7 in Pindigheb, 19 in Fatehjang, 14 in Gujar Khan, one in Attock and 16 in Ráwalpindi, in all aggregating 1,723 acres.

The last day of the annual Horse Fair is now regarded as a gala day by the whole district. It is concluded Horse Fair. by the distribution of prizes by some high official in presence of a large company of Europeans, and all classes of natives; those of high rank being accommodated with seats in the wooden building which has been erected on the ground, followed by an axhibition of lime-cutting and tent-pegging.

The Ráwalpindi Horse Fair was instituted some years after Ráwalpindi Metroannexation, and was called the Núrpur Fair, from a place of politan Horse Fair. that name situated at the foot of Hazára Mountain, where there is a tomb of great celebrity visited by thousands of pilgrims, and a fair is held in honor of the Muhammadan Saint Sháh Latif Bari. It was originally proposed that the Ráwalpindi Horse Fair should be held at the same time and place, but it was found impossible to carry out this plan after the first few years. The Horse Fair was, therefore, held at Ráwalpindi in 1859, and has since continued to be held there at the end of the month of March each year, on an open space on the west of the city of Ráwalpindi. At the fair horses and mules are exhibited. When the fair was first established, the number of animals exhibited seldom exceeded 50 or 60.

In 1856 the amount of prizes awarded was increased to Rs. 1,000, and owing to the subsequent increase in the value of prizes, and the good prices realized from purchasers, the number of animals exhibited has largely increased. The conditions then laid down were, that the young stock must be the produce of some Government stallion, born in the Punjab, and under three years old. That the prize-winners should become the property of Government, and be sold on the spot to the highest bidder. In the event of a larger sum than the prize being obtained by sale, the difference was to be given to the owner ; but if less, the loss to fall upon Government. Proclamations in Panjábi and Hindi to the above effect were issued throughout this and the neighbouring districts, but the results were not great. In the following year, 1857, about 50 colts and fillies, born and bred in the Punjab, competed for 13 prizes aggregating nearly Rs. 1,000; 25 full grown horses also appeared from Lahore and the more southerly districts, and 23 Kabul horses. The Rawalpindi and Gujrat districts each won four prizes, Jhelum carried off two, while Lahore, Siálkot and Gujránwála each took one.

Chapter IV, B.

183

Domestic Animals, Horses of Jandal.

The Ráwalpindi

#### 184

### CHAP. IV .- PRODUCTION AND DISTRIBUTION.

#### Chapter IV, B.

During the next year (1858), there was a great improvement

Domestic Animals. Ráwalpindi Metropolitan Horse Fair.

Do	for 3-year old fillies.
----	-------------------------

both in quality and quantity, the number of animals of all ages being 554; and it was found advisable to submit a new scale of prizes on a more liberal scale as

indicated in the margin, making altogether 16 prizes and 40 gratuities aggregating Rs. 1,480. It was at the same time proposed to exclude yearlings from competition. These measures were sanctioned by Government, and as it had been found very inconvenient to award the prizes at Núrpur, they were given at Ráwalpindi for the first time. In the course of this year (1858), the Deputy Commissioner strongly recommended the removal of the horse fair altogether from Núrpur. Being held at such a distance from the cantonments, military officers could not always go out there, and other reasons being urged, Government approved of the recommendation. Accordingly the fair was held next year (1859) at Ráwalpindi, but it was not well attended, owing partly no doubt to the change of site and also to the early date upon which the Ramzán fell. From the records of this period it appears that the horsebreeders were somewhat disappointed in the prices realized for their good Dhanni breed, and that several of them had turned their attention more to mule-breeding. The persever-ance, however, of the local authorities, and their successful efforts in obtaining some good Government stallions, once again led the people to devote themselves to horses rather than mules.

The next horse fair of 1860, which was held early in May, showed good results, when, out of 300 exhibited, 39 colts and fillies of Arab stock obtained prizes and gratuities to the amount of Rs. 1,230. Thirty-four horses were sold at an average of Rs. 202. Of these six were by Arab sires, the rest by country ; fifteen of the thirty-four were bought for the Irregular Cavalry. The committee of judges declared that they had never seen such an improvement within so short a time, and were of opinion that a finer lot of colts and fillies than the prize-winners could not be found out of the studs. Twenty-two of the successful exhibitors belonged to the Ráwalpindi district, 17 to Jhelum, and a few to other districts. The improvement thus clearly seen in 1860 was continued in 1861 and subsequent years. In 1861, 400 colts and fillies attended the fair, all of good quality. The best fillies came that year from Jhelum. With the concurrence of the Commissioner and Committee, the number of prizes was this year increased, while their value was reduced, the highest being Rs. 75, the next Rs. 50, acd the third Rs. 25. The distribution of several gratuities (or consolations), especially during this year of great scarcity, gave great satisfaction to the exhibitors. From the returns it appears that

#### CHAP. IV .- PRODUCTION AND DISTRIBUTION.

the Jhelum district horse-breeders were most successful in 1860-61, but that the Ráwalpindi district then took the lead and has retained it ever since. The largest number of mules ever brought to one of these fairs was 183 in the year 1871, when an average price of Rs. 161 per mule was realized. The politan Horse Fair. district of Ráwalpindi contributed 153 of the whole number. In the first years of the fair the encouragement given to mulebreeders was almost nil. Subsequently a demand sprang up, and the Abyssinian campaign gave a marked impetus to mulebreeding. The fair now attracts a large number, and good prices are obtained.

The fair is usually held during the last week in March, when there is an abundance of khasil or green corn available for fodder. It is held in a large open space beyond the Leh river on the west of the city. Within this square, temporary railings of bamboo and rope are erected, which mark off the lines for each class of animal. A circular enclosure is formed in which the young horses are taken in turn by classes for the judges to examine. The examination generally lasts for four days, the Committee, consisting of selected Cavalry and Artil-lery officers, giving up their entire attention to this duty from 7 A. M. till noon. A native officer of the Police, who is experienced in horses, assists the Committee by classifying the young stock the day before according to age, so that much time and trouble is saved. The relative merits of each animal are ascertained by a system of marks prescribed by Government. The fair has become a very popular institution, and attracts not only horse-breeders from the surrounding districts, but numerous officers from Cavalry Corps to purchase remounts. The prize day is made a gala day, and is brought to a close with tent-pegging. The amount and value of prizes given, which has risen from Rs. 1,000 in 1856 to nearly Rs. 1,750 in 1882, and Rs. 2,055 in 1886, has no doubt contributed not a little to the

Years.	Number of	Number of	Amount prizes
1 041 8.	exhibited.	sold.	given.
			Rs.
1882	2,421	1,002	1,750
1883	1,394	819	2,000
1881	1,375	846	2,000
1885	1,582	1,089	2,000
1886	2,674	1,003	2,055
1887	2,947	1,244	2,000
1888	3,072	2,082	1,500
1889	3,055	1,820	1,800
1890	3,011	1,896	1,665
1891	3,544	1,720	1,775
1892	2,302	1,850	1,700
1893	1,898	1,853	1,800
1894	2,278	1,872	1,800

animals sold, and the amount of prizes given, up to 1894.

success of this fair; and with the increased attention which is now being paid to horse-b reeding, the larger number and better class of stallions, and the growing demand for good serviceable horses, it is likely to improve both in quality and quantity year by year. The marginal table gives the number of animals exhibited, the number of

Chapter IV, B. Domestic Animals.

185

Ráwalpindi Metro-

#### 186 CHAP. IV. - PRODUCTION AND DISTRIBUTION.

The number of animals exhibited fell off very much after 1884 until the fair of 1886, when it suddenly rose again to the largest total yet known of 2,674 animals. Three mules only were purchased by the Transport Officers at this fair. The highest price given was Rs. 250, the lowest Rs. 200, and the average Rs. 225. Prizes to the amount of Rs. 2,000, were sanctioned by Government to be given at this fair, but owing to a grant made from Local Funds, the sum of Rs. 2,055 was actually distributed among the classes. The home district was well to the fore, obtaining the greatest number of prizes both for horses, mules and donkeys.

Besides the Rs. 2,055 above mentioned, Rs. 400 were distributed (partly in cash and partly in the shape of *lungis*), along with bridles and honorary certificates to those native gentlemen who had, by maintaining runs and paddocks, or by other means, done most to promote the interest of horse-breeding in the district. Eight honorary certificates were distributed and fifteen bridles.

The total number of horses sold at the fair this year was 707, fetching Rs. 75,336, or upon an average Rs. 106. The number of mules sold were 226 for Rs. 22,493, with an average of Rs. 99 per mule.

After the judging of the various classes was finished, a ploughing match was held for the first time at this fair; 18 competitors entered and Rs. 95 were distributed in prizes. This sum was contributed from the Local Funds.

The prizes were distributed on the afternoon of April 1st by H. E. Perkins, Esquire, Commissioner of the Division, and the fair was brought to a close by the usual display of tentpegging by one of the Native Cavalry Regiments in the station, and by an exhibition of all the Government stallions which could be collected within an area of 40 miles.

The following table gives interesting statistics of the sales at each fair from 1832 to 1894 :-

Chapter IV, B. Domestic Animals. Mules.

Prizes.

Horses sold.

Mules.

Ploughing match.

Prizo given.

CHAP. IV .- PRODUCTION AND DISTRIBUTION.

187

Chapter IV, B. Domestic Animals. Prize giving.

	Yı	Z A B.		Number of horses purcheased for remounts.	Average price.	Number of horses of all kinds sold at the fair.	Total price of horses sold.	Number of mules sold.	Total price of mulcs sold.	
					Rs.		Rs.		Rs.	
1882				111	248	669	69,122	333	18,626	
1883	•••	•••	•••	136	249	632	76,874	280	22,243	
1884		•••		- 98	247	499	61,437	347	23,230	
1885			•••	38	250	480	53,701	669	75,062	
1886			•••	65	240	707	75,336	226	22,493	
1887		• • •		41	247	570	46,170	674	31,374	
1888	•••	•••		37	228	725	50,750	1,149	87,324	-
1889				51	146	728	63,802	865	64,200	
1890			•••	82	250	773		846	78,853	
1891				60	250			613		
1892				59	290	552	62,694	1,010	70,722	
1893		•••		62	323	555	60,159	929	80,068	
1894		••• •	•••	47	387	646	63,035	757	67,000	

The Judging Committee awards the prizes according to rules prescribed by Government, the relative merits of each animal being ascertained by a system of marks. This Committee consists of the two or three officers of the mounted branches of the Army at Ráwalpindi and an officer of the Civil Veterinary Department. The Deputy Commissioner is President and the Assistant Commissioner is Secretary.

The Committee for 1886 consisted of Colonel R. Parry Nisbet, C. I. E., Deputy Commissioner, as President, and an officer from each of the following corps—R. H. A.; K. D. Gs., 15th B. C., with two Veterinary Officers of the Horse-breeding Department : -

"Of the various different classes the Committee found but little to say which was not good. To this general statement, however, there is one important exception, viz., class III geldings, which was at once small in numbers and bad in quality. This appears to have been the case in all previous years at this fair, but now that a regular *saletri* has been attached to the district to travel through it for purposes of castrating horses, it is to be hoped that some improvement may take place both in the number and quality of this class.

"Classes II and V, fillies and yearlings, were particularly good all round, especially the latter class. It is a very unfortunate thing that, owing to the absurd system of 'tying up' which is prevalent, these young animals have no fair chance of a healthy development. Thus, in the classes devoted to older animals, it is found that in the great majority of animals the action is cramped; while in some cases the fetlocks are so swollen from the effects of the ropes as to amount to a deformity. The most certain way to discourage this absurd system of

188 CHAP. IV.—PRODUCTION AND DISTRIBUTION.

Chapter IV, B. Domestic Animals. Prize giving.

tying up, is for Government to encourage by every means in its power the making and maintaining of runs and paddocks.

"At the fair of 1884, 98 remounts were purchased by Government; 38 at the fair of 1885 and 30 at the fair of 1886, and 3 mules only were purchased by the Transport Officers at this fair.

"Of the animals exhibited at the fair of 1886, 1,756 came from Ráwalpindi district, 600 from Jhelum, 10 from Shahpur, 51 from Hazára, 150 from Pesháwar, 8 from Gujrát, 8 from Bannu, 9 from other districts, and 82 from foreign countries."

Domesticated bees are found in the Murree hills only. Wild bees are found in other parts of the district.

The bees found in the Murree hills are of much larger size, and are quite different in their habits from those of the plain tabsils of the Ráwalpindi district. The following descriptions of their habits have been gathered from the beekeeping zamindárs of Murree and from personal observation :--

The hives, or houses occupied by the bees, are constructed of baked mud in a cylindrical shape, on the average about 8 inches in diameter at one end, and 16 to 20 inches in diameter at the other, and some 15 to 20 inches in length. A hole to fit the smaller end is then made by the intending bee-keeper in the wall of his house, and in this he inserts the hive. He then closes up the large end which projects towards the inside of the house with a sort of basket, generally made of grass and mud, and closes up the smaller end with kachcha mud, leaving only a small hole, about 1 inch in diameter, for the bees to come in and out at. Having prepared their house for them some time in April (Baisákh), the bee-keeper proceeds to smear a mixture of rough gur and milk over the mouth of the hive. Some ten or a dozen bees first alight upon this, and, if it suits them, remain a few days. These bees are known as lihári; they then fly off again, following one of their number, it is said, as a leader, and presently return with a swarm of bees known as ghim, and these gradually enter the hive and make their home there. After a few days they begin to fly about and suck sap from trees and flowers, and construct their combs (pukha). These are completed in about fifteen days, and then the young are deposited and fed with extracts from the trees, flowers, and so on.

The young become full grown in May, and then all swarm off elsewhere, leaving the old bees in possession, and these then begin to glean honey from various fruit trees and shrubs, and fill their combs. This process is completed by from the 15th October to the 15th November. The original comb is first filled, and then the honey runs down and fills a sort of second comb, known as the *chala*.

The honey is taken out by first making a small opening in the back of the  $t \dot{a} r i$ , as the hive is called, and burning some old cloth beneath it. Some bees are killed in the process, but the majority fly out of the orifice and cluster against the wall just outside; the honey-comb is then removed from the

Bees of the Murree hills.

£.

Ē

3.

1

i.

X

i,

#### CHAP. IV.-PRODUCTION AND DISTRIBUTION.

back, and then it is again closed up. In places where the winter is not too cold for the bees to remain, only two-thirds of the honey is taken out, one-third being left to keep the bees during the winter. In other cases it is all taken. The hives generally contain from 4 to 8 pounds of honey each, with from 1 to 1½ pounds of wax. These are separated off from each other after extraction, ree hills. and the honey is sold at from 4 to 6 pounds a rupee, the wax at from 4 to 5 pounds, uncleaned, and when cleaned at a rupee a pound.

Except in portions of the Ráwalpindi tahsíl, where bees Bees of the plain are occasionally kept in the same manner as in the Murree tahsíls, i.e., Pinditahsíl, the bees of the plain portion of the district are wild, Ráwalpindi. and do not make their homes in hives of any kind.

In March or April these bees, which are not much bigger than a common fly, begin to build their combs round the branches of trees or on projecting rocks. First, the comb is built round the branch and then a portion is built pendent below it. This latter portion is known as the *pukha*, the former is the chala. The young are deposited in the pukha. The old bees live over all parts of the comb. The young swarm off in May-June, and the old bees then go off to seek a cooler place, but continue to draw honey from the original They do not make any honey during the hot season. comb. Then, in the end of August-September, they again commence building a new comb, have young, and store honey up to about 15th November, about which time the young swarm off. Then the bees go off again to seek a warmer clime, eating the honey from their old comb for the next four months which brings them round to April again and completes the year. Immediately after the 15th November is the time when the honey is mostly collected and sold. This honey is considered of good quality, and fetches a higher price than that made in the hills. It is sold at about 1 to 4 pounds a rupee, and the uncleaned wax is sold at about 10 pounds the rupee.

# SECTION C.-OCCUPATIONS, INDUSTRIES AND COMMERCE.

Table No. XXIII shows the principal occupations followed Occupations of the by the people as returned at the census of 1891. But the figures <sup>people.</sup> are not very satisfactory for reasons explained in the Census Report, and they must be taken subject to limitations which are given in some detail in Chapter XII, of the same report.

The figures in Table No. XXIII refer to the total population

Population.	Town s.	Villages.
Agricultural Non-agricultural	6,665 78,662	437,855 297,330
Total	85,327	735,185

of the district. The figures in the margin show the distribation of the whole population into agricultural and non-agricultural, calculated on the assumption that the number of women and children dependent upon cach male of over

Chapter IV. C.

189

Occupations Industries and Commerce. Bees of the Mur-

#### CHAP. IV .- PRODUCTION AND DISTRIBUTION.

Occupations, Industries and Commerce. people.

190

Chapter IV, C. 15 years of age is the same whatever his occupation. These figures, however, include as agricultural only such part of the population as are agriculturists pure and simple; and exclude not only the considerable number who combine agri-Occupations of the culture with other occupations, but also the much larger number who depend in great measure for their livelihood upon the yield of agricultural operations. More detailed figures for the occupations of both males and females will be found at pages 124 to 132 of Table No. XIIA, and in Table No. XIIB of the Census Report of 1881 and Table No. XVII, page 408, of the Census Report of 1891. The figures for female occupations, however, are exceedingly incomplete.

> The rural population is essentially agricultural or dependent upon the results of agriculture ; and a return which shows the rural population as a little less than three-sevenths nonagricultural, and a little more than four-sevenths agricultural, is misleading.

> A great many persons eke out their incomes which they derive from land usually in kind by daily labor of various kinds. The zamíndárs in the villages near Murree will in a few days carn enough as coolies on the road to pay their land revenue for the year, the rates of daily labour in that tahsil being always artificially kept far above the natural wages of labor, very much no doubt to the advantage of the neighbouring villages.

> Wherever remunerative labor is to be obtained not far from their own homes, those of the families of zamindárs in all parts of the district whose assistance is not required in cultivating the family lands, will go to obtain it; but they usually prefer daily labor or labor which is of a temporary nature to regular and prolonged service. They do not like to go far from their homes for such work, but will flock to it if it be available within a moderate distance.

> There are very few tribes which do not till their own lands nowadays; in fact there are no tribes which can be so described. The chief families of Gakhars, Janjuás, Johdrás and Ghebás do not do so, and Sayads never cultivate themselves if they can avoid it, but the humbler members of all tribes till their own fields. Sayad women never work in the fields and Gakhar or Janjua women rarely. The women of other tribes help in most agricultural operations, except ploughing. Like the mon of the tribe, the Malliár women are the most industrious and do most field-work.

> The ordinary non-agricultural inhabitants of the villages of the district are-

Joliha-(weaver), Teli-(oil-man), Kashmiri-(usually spinners),

#### CHAP. IV.-PRODUCTION AND DISTRIBUTION.

Mochis-(leather workers).

Lohar-(blacksmith),

Tarkhán-(carpenter),

Mirási--(musician),

Musalli-(sweeper),

Sunár-(goldsmith),

with Khatris, Brahmans, Kohlis, and a few others.

These only form a small percentage of the total population, and are most of them more or less dependent on the outturn from agricultural operations.

The trading classes who are almost entirely confined to the city of Ráwalpindi, and the so-called, by courtesy, towns of the district, do not require detailed notice. The Paráchás of Malah-Tola and Makhad have already been noticed on page 104. These are very enterprising traders, going to Kábul and Bokhára for their commodities, chiefly silk goods, gold threads, gold seals and such like, and taking them again even as far as to Bombay and Calcutta. They also deal largely in hides.

A large number of lacquered legs for bed-steads (chárpáis) are made by the tarkhans of Akhias and Kamlial in tahsil manufactures. Pindigheb, Kúri Dolál, tahsíl Ráwalpindi, and Salgrãon, tahsíl Kahuta. These fetch from annas 12 to Rs. 10 for the set of 4; and are made of shisham, phulan, or khair wood. Pihrás, or low chairs, and spinning-wheels are also made by the same class in considerable quantities. The chairs cost from Re. 1 to Rs. 8; the spinning-wheels, from Re. 1 to Rs. v. Other wooden articles are also constructed for sale in many of the villages, especially in tahsil Kahuta, where wood is plentiful.

The lohurs of Manianda, tahsil Pindigheb, make padlocks of iron, and stirrups are made at this village and in several places in Fatehjang and at Hasan Abdál.

Iron vessels of large size (karah) are made at Makhad, costing from Re. 1 to Rs. 40, according to size. Baking-plates are also made here.

Reed matting, known as phúr, is made in some villages in Attock tahsil, embroidered shoes, chappris, and sandals (kheri) are made at Kot, Chauntra, Pindigheb, and Hazro.

Country cloth of various kinds is made throughout the district; blankets are manufactured in considerable quantities in tahsil Kahuta, and in parts of Pindigheb and Fatehjang, also chhats and boris, or packing bags. The barbers of Fatehjang and Pindigheb engage in the manufacture of these articles, which are sold in Ráwalpindi, Pesháwar, and elsewhere in considerable numbers.

191

Chapter IV. C.

Occupations, Industries and Commerce. Occupations of the people.

Trading classes.

Industries and

#### 192 CHAP. IV.—PRODUCTION AND DISTRIBUTION.

Chapter IV, C. Occupations, Industries and Commerce. Industries and manufactures.

C. Saddles are made in Ráwalpindi and also in Bisandot (tahsíl Kahuta), Pindigheb and Fatehjang, costing from Rs. 5 to Rs. 20. Silk-work of various kinds is done by the women of the Attock tahsíl especially. Phúlkúrís are made in many places, and those of Hazro and Ráwalpindi being the best. The stone of the Khairimár hills, known as abri, is worked into cups and other shapes in Pind Trer and Kawa, neighbouring villages. Suuff is manufactured in Hazro to a cousiderable extent, and in smaller quantities in Makhad. Soap of a common country kind is made at Ráwalpindi, Fatehjang, and at Makhad. Leather manufactures have diminished; saddles and shoes are the principal articles made.

There is now no considerable manufacture of *kuzis*, or earthen-jars, at Fatehjang, as there is said to have once been. Oil is manufactured in many of the villages of the district, especially in Fatehjang, and a good deal of it is exported across the Indus.

None of the above manufactures are of great importance, most of them are not known beyond the limits of the district.

Mr. Lockwood Kipling, Principal of the Lahore School of Art, has kindly furnished the following note on some of the industries of the district :--

"There seems to be no special manufacture of any kind in this district. Boats are built for use on the Indus at Attock and Pindigheb. Richly carved *chaukáts* for doors and windows are occasionally made as in other parts of the Punjab. From a village near Hasan Abdál some good cotton prints (*arbás*), rough in execution but fairly good in color, have been procured. But while the district cannot be said to do a regular export trade in any special branch, it must not be imagined there is a total absence of industries. Here, as elsewhere, the cotton weavers complain that their trade suffers from European competition; and it is said they are turning to wool weaving."

Boats are occasionally built at Attock and Makhad; both lie on the Indus bank. The *phúlkárís* of the Hazro and Ráwalpindi towns deserved notice in the productions of the district. It is very doubtful if the weavers have as yet to any extent given up their old trade in favor of wool weaving.

Petroleum oil wells Borings for petroleum were first made in 1870, when a at Sadkal, tahsil well was sunk at Sádkal at the foot of the southern slope of Fatehjang. the Kála Chitta hills, three miles from Fatehjang.

> The area taken up for the works is 4 acres 2 roods 4 poles. Five borings have been made,  $4\frac{1}{2}$  inches in diameter each; No. 1 is 100 feet deep; No. 2, 50 feet; No. 3, 80 feet; No. 4, 60

#### 193 CHAP. IV.-PRODUCTION AND DISTRIBUTION.

feet; No. 5, 100 feet. The borings are 35 feet from each other, and the oil is drawn out in small dipping tubes with ropes Occupational, Inand brings up about 2 pints of mixed oil and water.

This is thrown into a cistorn, from the bottom of which the heavier water is drawn off, leaving the oil above.

For the first eight years the average outturn of oil was about 30 maunds per diem, but since 1878 the quantity of oil obtained from the wells has gradually decreased, and the outturn from the wells is now about 1,000 gallons per year.

The petroleum now costs Rs. 20 per one hundred gallons delivered at the Ráwalpindi gas-works. This includes the cost of maintaining the borings in working order.

In the rains the oil which comes up in the borings is very much mixed with water.

In 1887-89, an attempt to increase the output of oil was made by deepening boring No. 3 and by making another boring 800 feet deep, but the operations did not lead to any appreciable difference in the quantity of oil obtained annually.

The Ráwalpindi gas-works were erected by Govern-Ráwalpindi gasment in 1868. The gas is used for lighting all the European works. barracks, the churches, &c. It is made from mustard oil, petroleum and wood. The petroleum is procured from two localities, Fatehjang, 30 miles from Ráwalpindi, and Kálabágh on the Indus, in the Bannu district.

The total outturn of petroleum from Fatchjang was about 1,200 gallons last year.

There are now no borings at Kalabágh. The oil is collected as it trickles with water from fissures of rocks in a deep ravine. The total oil collected is about 1,600 gallons per annum.

The petroleum costs, delivered at Ráwalpindi :--

Rs. 16 per hundred gallons. Fatehjang oil . . . . . . Kálabágh oil  $\mathbf{28}$ ditto. ... • • •

The oil is used in its raw state, and is not distilled nor purified in any way. Its color is dark green by reflected light and a bright golden yellow by transmitted light. One gallon yields 260 cubic feet of gas, sufficient to light one jet for 90 hours.

The trade of the district used to centre in Ráwalpindi, Hazro and Makhad, but Gujar Khan now absorbs a very large part of it. The ordinary manufactures of the district, described above, are exported to some small extent; and a good deal of snuff is sent away from Hazro via the Lawrencepur station on the North-Western Railway; but the great exports of the district are food grains and oilseeds, and in years

Chapter IV, C.

dustries and Commerce.

Petroleum oil wells Sadkal, tahsil at Fatebjang.

Trade.

## 194 CHAP. IV.—PRODUCTION AND DISTRIBUTION.

Chapter IV, C.

Occupations, Industries and Commerce. Trade. of good harvests and favorable prices, the exports of wheat from Gujar Khan are very considerable.

Women's *pyjumas*, made at Hazro and elsewhere, are exported in considerable quantities to Pesháwar and across the frontier. Wool blankets and hides are also exported to some extent.

Among the imports are piece-goods from Calcutta and Amritsar, rice from neighbouring districts, Siálkot, Wazírabad, Pesháwar, Kashmír and Sawat; rice being little grown, and that of inferior quality in this district. Ghi is brought in from Punch, Kashmír and Hazára and other districts of the Punjab. Salt comes from Jhelum and Kálabágh; refined sugar from Bombay, Shahjahánpur, Hoshiárpur and Jullundur; gur from Siálkot, Pesháwar, Jullundur and Mcerut; fruit and vege-tables from Lahoro and Gujránwála; fruits from Kashmír, Kábul and Pesháwar; tea from Kángra and the sea-ports; country cloths from Amritsar and Ludhiána; raw cotton and indigo from Mooltan; hardware from Amritsar, Dclhi and Gujránwála; silk from Amritsar, Jullundur, and Pesháwar; leather from Kashmír, Pesháwar, and Gujrát; thick cloths, pattús, &c., from Kashmír; timber, chiefly deodár, from Kashmír. Fire-wood is also brought in from Khairabad. The Kashmír trade is registered at Murree and at Lachman ferry on the Jbelum river. In 1892-93 the value of the registered trade was as shown below :--

			Imports.	Exports.
By Murree " Lachman ferry	····	•••	Rs. 14,95,244 3,13,480	Rs. 13,60,976 2,62,496
Total	•••	•••	18,08,724	16,23,472

The trade of the Ráwalpindi district with Kashmír, however, does not as a rule go beyond Srínagar, Yárkand and Ladákh. Traders seem to prefer the Kulu route, which is probably shorter than the route through the Kashmír valley. *Ghi*, timber, *charas*, dyes, fruits, drugs and medicines and rice deserve mention among the imports; and cotton piece-goods and Lahori salt, metals, and unrefined sugar are noticeable among the exports. In 1886 also a considerable quantity of wheat, chiefly, it is believed, for seed, was exported to Kashmír.

Trade with all districts on the line of railway is carried on by that means. With Kashmir the trade used to be carried on by mules, donkeys and bullocks, but during the past years è

#### CHAP. IV.-PRODUCTION AND DISTRIBUTION.

enormous strings of camels were employed to carry salt and wheat into the valley. There is also a certain amount of trade carried on by the boats on the Indus river; this is chiefly a trade in food grains. Trade across the frontier is carried on by beasts of burden; with Kábul mostly by means of camels. Except on the railway, the external trade with this district is nowhere carried on by means of wheeled traffic.

Chapter IV, D.

195

Prices. Weights and Measures. Trade.

#### SECTION D\_PRICES, WEIGHTS AND MEASURES.

The price of grain has varied greatly in this district, as in other parts of the Punjab, during the last twenty years.

Table No. XXVI gives the retail bazir prices of commodities for the last twenty years, and the table below gives the rates approved of by the Financial Commissioner on the Settlement Officer's detailed report on prices forwarded in March 1885, as the average prices of the district grain crops to be taken for assessment purposes :—

	Tahsil	<b></b> -		Ráwalpindi.	Jhelum.	Hazára.	Pesháwar.
Wheat				35*	35*	42*	30
Gram				40	34	••,	•••
Oilseed (tár	- ámíra)	•••		50	39		•••
Barley	•••			50		68	40
Maize	•••	•••		45	•••	53	<b>4</b> 0
Bájra	•••	•••		45	44	50	40
Moth	•••		•	45	41	41	30
Cotton	•••	•••		10	10	15	15

\* (Sérs per rupee).

Digitized by Google

#### 196 CHAP. IV .- PRODUCTION AND DISTRIBUTION.

Chapter IV, D.

Prices, Weights and Measures. Prices.

These average prices assumed are below the actual averages given by the figures, and it is desirable that they should be so, for the high prices of famine years which raise the average represent no advantage to the zamindárs, who in such years have usually nothing to sell, and are lucky if they do not themselves have to buy at these excessive prices. The principle that these years of famine prices should be excluded from calculation has since been generally accepted.

In his Attock Assessment Report, written in 1884, Mr. Steedman made the following remarks on the prices obtaining and likely to obtain in future in the district :-

Difficulties in current.

"The price current statements will show how greatly framing a price prices have varied from year to year in this district. Three years ago grain was almost dearer in the Ráwalpindi district than anywhere else in the Punjab. Now grain has been for some months cheaper here than in any other district. I know that barley, moth, and bajra were almost unsaleable last year; and for Indian corn there was very little demand. There was a brisk demand for wheat and oilseeds, principally sarshaf, for exportation to Europe. But even then prices were by no means high, and according to the latest news from England, wheat is unprecedentedly cheap, and some two millions of money have been lost on the importations of Indian wheat. I believe that it is far too often assumed that prices must rise. A comparison between prices at the regular settlement, or for a short immediately preceding period, and the average annual price that has since prevailed as a guide to the enhancement that can be taken seems to me fallacious. Prices obtaining during Sikh rule cannot fairly be compared with prices that have prevailed since annexation, nor prices in a district before the opening of a Railway, with those that obtain subsequently. Railways, it is generally said, tend to raise prices. I do not believe this will hold good of the Ráwalpindi district, and certainly not of the Attock tahsil. Hitherto the Chhachh plain has been a tract in which harvests have hardly ever failed; the crops of the adjacent country depending entirely upon rain and being very liable to failure, while the nearest tract that could be counted upon to supply grain in bad years, was Gujrát some 100 miles Before the railway was opened, the Chhachh awav. zámindárs obtained, in years of scarcity, high prices, and in years of plenty were no worse off than their neighbours, the cultivation of whose lands was dependent on rain. Now, in a year of scarcity, grain is poured in from the districts round Lahore; while in years of plenty, the export to Europe seems unable to raise the price of wheat to any considerable extent. As a matter of fact, very little grain was exported even last year from the Attock tahsil. The effect of exportation to Europe on prices is often somewhat sudden; and the profit on these sudden rises does not go into the zamindár's pocket. I particularly remember in 1875 that wheat sold on the threshing

#### CHAP. IV .- PRODUCTION AND DISTRIBUTION.

floor in the Indus Kachi at a rate of from 40 sers to 50 sérs per rupee. Then some Karáchi merchants came up to buy for export, and wheat rose in two months to 25 sors per rupee. The difference went entirely into the pockets of the middlemen. If a zamindár could hold his grain back, he framing a price would share in these profits, but he hardly ever can. First current. there is the revenue which must be paid; next there are his debts to be satisfied; and the result is that the grain is sold immediately it is winnowed to the Khatri with whom he deals, while prices are at their lowest and the demand for exportation has hardly had any effect.

"The two events of the last few years which have had the The Kábul war greatest effect on the prices of the district have been, first, and scarcity and the advent of the rail. the Kabul war and the scarcity which prevailed at that time, way. and secondly, the advent of the railway.

"It seems undeniable that prices are both higher and better established than they were before the year 1860, and agriculturists have now far greater facilities for converting their produce into money than existed thirty years ago."

The red wheat of the district, known locally as lohi, and to the trade under the name of Gujar Khan wheat, has a well established reputation in the Karáchi market, and is largely exported, and in some years there is also a considerable export trade in oilseeds. Both the cantonment and city of Ráwalpindi have undergone large development in late years. For these reasons it does not appear likely that there is a very great fall in prices to be anticipated.

What appears to be most probable, is that in future prices will vary within much more restricted limits than in former times, and that their oscillations will be much less violent, that the very abnormally high prices of previous famine years will very seldom, if ever, be reached again ; but that, on the other hand, the very low prices, resulting from a surfeit of grain in the local market, will never recur, as exports will in such circumstances largely increase, and the price will be to some extent enhanced. In fact, while it is possible that another war might, like the late Kabul war, drive prices up very much again, it is extremely unlikely that any contingency will arise which will very materially depress them. The result of the enormous improvement in communication must be to steady prices, and it is to this steadying process, rather than to sudden rises which usually benefit the middleman or trader rather than the zamindár, that the cultivators must look for their advantage in the future.

The following table gives figures for the sales and Value of land for mortgages of land in each tahsil of the district during the sale and mortgage. past thirty years :---

Chapter IV, D.

197

Prices, Weights and Measures. Difficulties in

# 198

# I.-ABSTRACT OF LAND

Chapter IV, D. Prices, Weights and Measures. Value of land for sale and mortgage.

,

	SALES F	XAM	INED	BY P	ERIODS.			WITH D BY		SESSION
		.8.	Ave pri	rage ce.			tgages.	mort	rage gage bt.	iges con- without
TAHSIL WITH AVER- AGE ASSESSMENT PER ACRE CULTIVATED.	Period.	Per cent. of total sales.	Per acre.	Per rupee of revenue.	Total value of sales.	Period.	Per cent. of total mortgages.	Per acre.	Per rupee of revenue.	Total value of mortgages con- tracted with and without possession.
Rs. a. p. Attock 0 13 10	1853-67 1868-77 1878-82	18 17 65	Rs. 2 43 31	Rs.  	Rs. 2,248 51,556 1,39,379	1853-67 1868-77 1878-82	:: 55 45	Rs. 47 12 18	Rs.  	Rs. 6,40) 1,56,61 1,80,683
		100	28	45	1,93,183		100	15	28	3,43,70
Pindigheb, 068{	1868-77 1878-82	43 57	18 22	 	1,09,797 1,82,547	1868-77 1878-82	50 50	4	 	2,01,49 2,71,89
		100	20	75	2,92,314		100	7	35	4,73,38
Fatehjang, 0 10 8	1858-67 1868-78 1879-83	$12 \\ 54 \\ 34$	$13 \\ 31 \\ 52$	 	5,270 57,119 59,563		55 30 15	2 11 27	 	21,610 78,16 92,12
		100	36	62	1,21,952		100	- 8	53	1,91,90
Gujar Khan, 113{	1868-77 1878-82	63 37	37 63	 	1,16,180 1,12,701	1868-77 1878-82	47 53	27 47	 4	77,310 1,13,48
مجبوعيها التكورين ومحمد فالك		100	46	55	2,28,881		100	38	43	1,90,80
Ráwalpindi, 0 14 9	1853-67 1868-77 1878-82	13 52 85	22 37 58	••• ···	40,001 2,84,060 2,97,372	1853-67 1868-77 1878-82	5 49 46	25 28 35	 	20,68 3,08,17 2,81,03
		100	$\frac{-}{42}$	58	6,21,433	 	100		 	6,09,89
Kahuta 1 0 10 {	1868-77 1878-82	59 41	35 53	 	$\begin{array}{c} 66,170 \\ 70,038 \end{array}$	1868-77 1878-82	62 38	28 44	 	58,59 55,55
		100	43	49	1,36,208		100	34	41	1,14,15
Murree 081{	1858-68 1869-73 1874-83	7 79 14	48 15 124	 	$5,614 \\ 19,369 \\ 28,440$	$1858-68 \\ 1869-73 \\ 1874-83$	9 52 39	54 67 85	 	1,768 14,72 13,673
		. <u></u> 100		165	53,453		100	73	1.10	30,160

CHAP. IV .- PRODUCTION AND DISTRIBUTION.

ł

CHAP. IV.—PRODUCTION AND DISTRIBUTION. 199

•

·

TRANSFERS TO 1882-83.

,

TOTAL OF PERCEN- PAGE OF CULTIVATED AREA.		mort-		GAGES DSSESSI		OUT	Average assessment per			
		anding n.	Total outstanding.		Average mortgage debt.		ACRE OF LAND.			
Sold.	Mortgaged.	Transferred in both ways.	Total value of outstanding gages with possession.	Acres charged.	Amount of mortgage debt.	Per acre.	Per rupee of revenue.	Sold.	Mortenged with pos- session.	Mortgrged without possession.
			Rs.	Rs.	Rs.	Rs.	Rs.	Rs. a. p.	Rs. a. p.	Rs. a. p.
  	 	  	 	···· ···	··· ···	  	 	 	  	•••
2.3	4.8	7.1	1,49,265	1,117	22,629	20	23	0 6 5	0 11 2	0 14 2
	 	 	•••		 	 	 	 	 	···· ···
3.4	15.9	19.3	2,86,993	2,208	11,459	5	36	035	0 3 3	023
	···		 				···			•••
										•••
1.2	4.1	5.9	2,19,001					0 10 10	065	
3.0	2.0	5.0	2,18,440	71	1,868	26	37	0 14 1	0 15 3	0 11 8
									•••	•••
 	•••							· ···	•••	•••
6.1	5.3	11.7	4,93,409	48	2,899	60	76	0 13 1	0 13 4	0 12 8
4.8	4.0	9.7	1,73,665		 			0 14 3	0 15 8	····
	 		 				 	 		•••
				,					•••	•••
7.2	3.3	10.2	43,605					0 3 11	0 4 11	

Chapter IV, D. Prices, Weights and Measures. Value of land for sale and mortgage.

۲

۵

## 200

# CHAP. IV.-PRODUCTION AND DISTRIBUTION.

					8	SALES EXAMINED BY PERIOD.						
							Averag					
	Т	AH51L.			Period.	Per cent. of total sales.	Per acre.	Per rupee of revenue.	Total value of sales.			
							Rs.	Rs.	Rs.			
<b>Ráwa</b> lpindi				{	1885-87 1888-90 1891-93	32 32 36	57 67 69	51 82 85	4,55,446 5,26,293 6,16,814			
						100	63	72	15,98,553			
Attock				{	1885-87 1888-90 1891-93	22 46 32	34 45 47	28 35 50	88,099 2,18,160 1,61,963			
						100	43	38	4,68,222			
Kahuta				{	1885-87 1888-90 1891-93	35 32 33	39 47 54	47 44 64	1,21,750 1,38,019 1,57,972			
						100	47	51	4,17,741			
Murree	•			{	1885-87 1888-90 1891-93	23 29 48	42 45 51	131 146 59	27,949 37,810 69,614			
						100	47	82	1,35,403			
Pindigheb				{	1885-87 1888-90 1891-93	29 33 38	13 20 20	49 48 41	87,549 1,47,971 1,64,466			
						100	18	46	3,99,986			
dujar Khan			•••	{	1885-87 1888-90 1891-93	$21 \\ 36 \\ 40$	58 73 72	59 83 79	2,05,762 3,87,405 4,31,784			
					-  	100	69	75	10,24,951			
'atchjang				{	1885-87 1888-90 1891-93	42 43	56 38 43	71 65 64	91,503 1,67,436 1,99,563			
					-	100	43	65	4,58,502			

## Chapter IV, D. Prices, Weights and Measures. Value of land for sale and mortgage.

•

.

2

۶

CHAP. IV,-PRODUCTION AND DISTRIBUTION. 201

TRANSFERS FROM 1884-85 TO 1892-93.

Prices, Weights and Measures. the ownership y usufructuary MORTGACES WITH POSSESSION EXAMINED BY PERIOD. AVERAGE ASSESSMENT Value of land for PER ACRE OF LAND. sale and mortgage. discharged Average mort-gage debt. mortgages. Mortgaged with possession. Total area of which th is encumbered by u mortgages. Per rupee of revenue. money of total Mortgage me in rupees. cent. acre. Period. Sold. Per Por Rs. Rs. Rs. Acres. Rs. a. p. Rs. a. p. 1885-87 1888-90 36 57 44 2,92,725 4,03,830 3,46,729 1 1 0 0 13 0 0 13 0 1 1 6 0 15 7 0 15 2 35 30 35 33 19,579 50 47 35,153 47,349 1891-93 100 10,43,284 45 45 102,081 0 14 3 101 ••• 1885-87 1888-90 1891-93 1,71,949 8,04,730 2,14,543 1 2 8 1 2 11 1 8 4 23 61 16 15 18 29 8,306 42,180 46,741 18 12 35 100 17 19 6,91,222 97,227 1 2 2 1 8 0 ... 1885-87 1888-90 1891-93 32 35 44 0 13 1 1 0 4 0 13 6  $\begin{array}{ccccccc} 1 & 1 & 10 \\ 0 & 9 & 8 \\ 1 & 3 & 8 \end{array}$ 23 57 20 80,921 35 21 54 9,701 1,18,518 1,10,403 14,523 16,**6**06 37 3,09,842 100 31 0 14 5 0 18 7 40,830 ••• 1885-87 1888-90 1891-93 18 42 40 44 35 48 54 103 128 8,381 15,714 20,694 1,785 3,475 4,014 0 5 1 0 5 0 0 13 8  $\begin{array}{ccccc} 0 & 12 & 10 \\ 0 & 5 & 5 \\ 0 & 5 & 11 \end{array}$ , 0 9 2 100 41 95 44,789 9,274 070 ••• 1885-87 1888-90 1891-93 36 41 23 6 7 10 27 29 1,72,2442,31,67985,681 190,091 227,886 0 4 5 0 6 10 0 7 1 0 3 9 0 4 1 0 5 0 31 1,62,937 29 100 8 5,66,860 503,658 **6** 6 2 042 ••• 1,26,989 2,55,599 2,84,352 1885-87 1888-90 1891-93 21 41 38 43 45 55 42 43 53 49,365 80,768 89,064 0 15 6 0 14 0 0 14 9 1 0 6 1 0 7 1 0 6 6,66,940 106 48 46 219,197 0 14 8 100 ••• 1885-87 1888-90 1891-93 25 40 35 23 26 29 44 39 45 1,02,583 1,80,235 1,71,468 21,000 178,161 190,273  $\begin{array}{cccc} 0 & 12 & 8 \\ 0 & 9 & 3 \\ 0 & 10 & 9 \end{array}$ 0 8 7 0 10 6 9 10 2 42 0 9 10 4,54,286 0 10 5 26 389,434 100 •••

.

4

# Chapter IV, D.

.

#### 202 CHAP. IV .- PRODUCTION AND DISTRIBUTION.

Chapter IV, D.

Prices, Weights and Measures. Value of land for sale and mortgage.

The total area of land sold during the 30 years ending 1893 amounted to 143,989 acres; the purchase money to Rs. 61,50,812. The total area mortgaged amounts to 336,086 acres; the mortgage money to Rs. 57,31,232.

The total alienations, therefore, amounted to 480,075 acres value Rs. 1,18,82,044, or 12 times the annual land revenue of the district.

The results are very encouraging in Gujar Khan, Fatehjang, Attock and Kahuta, where the total area alienated is small, and a larger proportion of the alienations have been made to zamindárs of the same village as the alienor or of other villages.

In Ráwalpindi and Murree the alienations are large and the proportion of these alienations made in favor of other zamindárs smaller, but in Pindigheb the amount of land shown in the statement as mortgaged is considerable, and in that tahsil it is chiefly mortgaged to outsiders.

The statistics available on the subject, although not reliable in every particular, show very clearly that the price of land has risen very considerably throughout the district during the last thirty years.

Wages of labor.

SULTOS.

Wages of labor have also steadily increased, and are now much higher than they were thirty years ago.

They are lower now than they were during the Kábul war. when all kinds of daily labor were at "famine" rates, but the general result throughout the period has been a steady rise in all wages paid in cash. Agricultural laborers are still paid sometimes entirely in kind, but whenever they are paid partly in cash and partly in kind, the cash portions of their wages has shared in the general rise.

The rate of coolie labor is high, but has fallen much since the Kábul war; but the fixed district rates have not yet followed the natural fall, and tend to keep them artificially high. True rent rates are not yet common in the district ; but whenever land is let at competition rents, the rates have lately gone up considerably, especially in the neighbourhood of Ráwalpindi itself, Hazro and other towns and tahsil head-quarters.

Rents in kind paid by hereditary tenants remain as before, but cash rents throughout the district have shown a strong tendency to rise in the case of both hereditary tenants and tenants-at-will, and in the case of tenants-at-will the kind rents paid have practically reached their limit throughout the district, having risen in almost everycase to one-half of the produce.

Weights and mea-The standard measures of length in the Ráwalpindi district are as follows :----

> Gira = three fingers breadth.Pao = 4 giras.Foot = 12 inches. Gaz = 16 girás = 4 páo = 36 inches.

The "gaz" varies; in some places 15 "girás" make a Chapter IV, D. "gaz," this is known as the Labori gaz. The country darzis use a "gaz" of 17 "girás" in buying cloth. and Measures.

The "foot" = 12 inches, is of course the English measure  $\frac{Wei}{sures}$ . Weights and meawhich has become fully adopted into the country measures, especially in the building of houses.

The rough country method of estimating a foot is to place the points of each extended thumb together, the distance from the right hand side of the right closed fist to the left hand side of the left fist is then one foot.

The land measures of length in common use are :--

Gith or Páo = span from the point of the little finger to the point of the thumb extended of an average hand.

 $Háth = \frac{1}{4} a yard$ 

from the point of the elbow to the tip of the long finger.

Kadam or karu  $= 7\frac{1}{2}$  gith

or Páo or 66 inches.

This is the full step from the back of the heel of the right foot at its rest behind the other, to the point of the toe of the same foot when it comes forward.

Kán = 3 karú.

The square measures in use are-

Tassu or sarsái-is a square of one karu.

Marla =9 sarsái-a square of 301 yards.

In some villages of the Chhachh iláka, tahsíl Attock, where the custom of khangi paimáaish obtains, the marla consists of a square of 36 yards.

Kanál = 20 marlás.

Bigha = 4 kanáls.

The bigha is, however, a measure hardly ever used in this district and rarely mentioned.

Ghomáon = 8 kanáls and, very fortunately, is precisely the equal of the English acre.

In the Narrara tract held by the Sagri Patháns, these measures are not in common use. They estimate the size of a plot of land by the amount of seed which has to be sown in it. A piece of land requiring two and a half sers of seed, Makhad measure == three sérs two chhitáks of ordinary measure is a kanál; 20 sérs go to a ghomáon.

In the other Pathán villages of Makhad iláka, a nal usually means a plough of land.

The standard of weight varies from place to place.

Joogle Digitized by

Prices. Weights

#### 204 CHAP. IV.—PRODUCTION AND DISTRIBUTION.

Chapter IV, D.

Prices. Weights and Measures. Weights and measures.

Kán kola = one grain of rice.

Ra	tti	•••		•••	=	8	Kán kolás.
Má	sha			•••	=	8	Rattís.
To	la	•••	•••	•••	=	12	Máshás.

The weights used for jewellery and precious metals are :-

Ordinary weights-

Sarsái	•••			=	18	Máshás.
Chhiták	•••	•••	•••	=	3	Sarsái.
<b>∆dh-pá</b> o	•••	•••		=	2	Chhitáks.
Páo	•••	•••	•••	=	4	"
Adh-sér		•••		=	8	"
Sér	•••	•••	•••	=	16	**

The "sér," however, varies in actual weight. It weighs sometimes 75 rupees weight, and is known as the "kachcha sér." This is used in Gujar Khan. The English sér weighs 80 rupees or tolás. The Bahádur Sháhi sér varies from 85 rupees up to one hundred rupees in weight. In Makhad the sér weighs 106 rupees. This is the heaviest known sér in the district. The divisions of the sér are always the same down to the sarsái.

All shop-keepers throughout the district now use Government standard measures, but the zamindárs among themselves trade by the local weight—

The Doserí	•••	•••	•••	$\dots = 2$ Sérs.
Dháia	•••	•••	•••	$ = 2\frac{1}{2}$ "
Dhari	•••	•••	•••	= 5 ,
Maund	•••	•••	•••	=40 ,,
				or 8 Dharís.

Measures of capacity used for measuring grain are :-

"Kachchi," "paropi" and "chauthái." These vary in the weight of grain they contain from place to place; they all stand for one-fourth of "choha."

Triba	•••	•••	$\dots = \frac{1}{3}$ Choha.
Atha or adh-chohái		•••	$ = \frac{1}{2}$ ,,
Choha	•••	•••	=4 Paropís.

The "choha" varies in actual capacity from 13 sérs to 43 sérs of grain, and the larger and smaller measures vary in terms of the "choha."

The Khattars do not use the choha, which everywhere else is the basis of all grain measurements, but always employ Government standard measures of weight instead.

### CHAP. JV.-PRODUCTION AND DISTRIBUTION.

The "dhari," "odhi," or "atári" = two chohás. The term "odhi" is only in use among the Patháns of Attock-

Topa ... ... ... ... ... ... = 4 Chohás. Nalla ... ... ... ... ... ... = 8 "

The "pátar" is a measure used in some of the hill villages ; it varies in capacity up to 20 sórs—

Pái	•••	•••	•••	=16 Chobás or 4 topás.
Cháli toj	p <b>a</b>	•••	•••	=24 Choha.
Chhatt	•••	•••		$\dots = 6$ Maunds.
				7,
				11 "

and is only in use in tahsil Pindigheb.

The "wára" is a measure used for measuring oil. It varies in capacity from one holding "adh-páo weight of oil to one holding a páo."

#### TABLE OF WEIGHTS AND MEASURES.

#### MEASURES OF LENGTH.

#### Cloth Measures.

1 Gira	•••	•••	$\dots = 3$ Finger breadths.
1 Páo	•••	•••	= 4 Girás.
'l Gaz	•••	•••	=16 Girás=four páos=36 inches.

#### Land Measures.

1 Gith or páo	•••	$\dots = 1$ Span.
1 Háth	•••	$\dots = \frac{1}{2}$ Of a gaz.
1 Kadam or karu	•••	$\dots = 7\frac{1}{2}$ Gith a páo.
1 Kán	•••	$\dots = 3$ Kadams.

### Square Measures.

1	Tassu or	sarsái	•••	$\dots = 1$ Square kadam.	
1	Marla	•••	•••	$\dots = 9$ Sarsái $= 30\frac{1}{4}$ square yards.	
l	Kanál	•••	•••	==20 Marlás.	
1	Bigha	***	•••	$\dots = 4$ Kanáls.	
1	Ghomáo	a	•••	$\dots = 8$ Kanáls = 1 acre.	

### Measures of weight used for jewellery.

l Kán kola	•••	$\dots = 1$ Grain of rice.
1 Ratti	•••	= 8 Kán kola.
l Másha	•••	= 8 Ratti.
1 Tola		=12 Máshás

Chapter IV. D.

205

Prices, Weights and Measures. Weights and measures.

Digitized by Google

#### 206

## CHAP. IV.-PRODUCTION AND DISTRIBUTION.

Ordinary weights.

Chpater IV, E.

Communications. Weights and measures.

		01 4114	g worginter	
Sarsái		•••	=18 Máshás.	
Chhiták		•••	= 3 Sarsái.	
Adh-páo	•••	•••	= 2 Chbitáks	3.
Páo		•••	= 4 ,,	
Adh-sór	•••	•••	= 8 ,,	
Sér	•••	•••	=16 "	
Doseri	.44	•••	= 2 Sérs.	
Dháia	•••	•••	$ = 2\frac{1}{2}$ "	
Dhari	•••	•••	= 5 "	
Maund	•••	•••	=40 "	
	Adh-páo Páo Adh-sór Sér Doseri Dháia Dhari	Chhiták Adh-páo Páo Adh-sór Sér Doseri Dháia Dhari	Sarsái          Chhiták          Adh-páo          Páo          Adh-sér          Sér          Doseri          Dháia          Dhari	Chhiták         = 3 Sarsái.         Adh-páo         = 2 Chhitáka         Páo         = 2 Chhitáka         Páo         = 4       ,,         Adh-sór         = 8       ,,         Sér         = 16       ,,         Doseri         = 2 Sórs.       Dháia         Dháia         = 5       ,,

#### Measures of capacity used for grain, &c.

Kachchi, par	ropi <b>, c</b> h	authái	$i \dots = \frac{1}{4}$ of a chohá.
Triha	•••	•••	== 1 ,,
Atha or adh-	choba	•••	= 🛔 a choha or 2 paropi.
Choha	•••	•••	= 4 Paropi, kachchi or chauthái.
Atára, dhari	or odh	i	$\dots = 2$ Chohás.
Topa	•••	•••	= 4 ,,
Nalla	•••	•••	= 8 ,,
Pái	•••	•••	= 16 ,, or 4 topás.
Cháli topa	•••	•••	=24 "

### SECTION E.-COMMUNICATIONS.

Navigable rivers.

The Indus river, which forms the western boundary of the district for 96 miles, is navigable for large boats of small draught as far as Makhad, which is in the south-west corner of the district, and to which point the steamers of the Indus Valley Flotilla used to ply. Country boats engaged in carrying grain, oilseeds and other merchandise go up as far as Attock, but the navigation of the river between Makhad and Attock is difficult and dangerous. Above Attock the river, as above described on page 1, is shallow and spreads over a wide surface. The boats built at Attock and elsewhere on the Indus are of considerable size, and they carry on an extensive trade from Pesháwar viâ Attock and Makhad to Sukkar and other southern ports on the river. Boats of average size are built to carry 600 maunds, but larger ones carrying 800 maunds and 1,000 maunds are not uncommon. The boats of the district are all flat bottomed with high stems and sterns, both usually covered over to provide shelter and steerage room. They are generally constructed of deodár wood and siseu strongly clamped together with iron. They are not provided with rudders, but are steered with huge bladed oars, and worked by means of a pair of large cars near the bow, each handled by from three to five men.

#### CHAP. IV .- FRODUCTION AND DISTRIBUTION.

207

There are two colonies of boatmen and their families on the river bank; one at Mallah-Tola, a suburb of Attock, and one at Makhad. A revenue assignment which was made to Communications. them under a former Government was continued to the Attock boatmen by the British Government, amounting to Rs. 1,095 per annum.

There can be no doubt that the maintenance of this jagir was a wise policy on the part of Government; as it was very necessary to maintain a strong hold over the boatmen, who managed the ferry-boats, which during the flood season, when the bridge-of-boats had to be broken up, was a matter of difficulty and danger, and the only means of crossing the river. As regards Attock itself, the railway bridge, with its sub-way, has superseded the bridge-of-boats, and the occupation of many of the mallahs has thus gone. Some of them have migrated to Khushálgarh, where there is a bridge-of-boats on the road from Rawalpindi to Kohat, and a ferry has to be worked in time of flood. Eight boats are now kept at Khushálgarh, 32 at Makhad, and 6 at Attock.

There is no bridge of boats now at Makhad, the only one maintained in the district being that at Khushálgarh.

The following is a list of the ferries and mooring places on the Indus, with the distances between them :---

Name	of Riv	ær.	Station.		Distance in miles.	Remarks.	
Indus			Attock	•••		Railway bridge with sub way for travellers.	
			Haro	•••	10	Mooring place and ferry. Mooring place for country boats.	
			Bágh Niláb		7	Ditto and ferry.	
			Sujanda	•••	5	Mooring place for country boats.	
		1	Báta		5	Ditto.	
			Pári		4	Ditto and ferry.	
			Nára		5	Ditto.	
			Dandi		5	Ditto.	
			Mahri Japwál		5	Ditto.	
			Khushálgarh	•••	5	A' boat bridge and moon ing place for countr boats.	
			Ziárat Bela	•••	8	Mooring place for country boats and ferry.	
			Makhad		32	Ferry and mooring place	
			Rakbwán	•••	4	Ferry by country boat and mooring place.	
			Káni	•••	3	Ditto.	

Sarnás, or inflated goat skins, are also used for cross-ing the Indus at the following places :— Sujanda-Báta, Khára Khel, Garhi Matanni, Waiss, Painda, Kámilpur Alam, Damán,

Chapter IV, E. Navigable rivers.

,

208

### CHAP. IV .- PRODUCTION AND DISTRIBUTION

Communications. Yas Navigable rivers.

Malláh, Aba Bakr, Adalzai, Tatari, Salem Khan, Asghar, Yásín, Momanpur, Jalália, Abdul Rahmán, and Shinka, all with the exceptions of Sujanda-Báta above the Attock railway bridge, are in the Chhachh iláka. These sarnás simply consist of a large inflated goat skin with a strap to go across the neck, and one for each of the rider's legs to be thrust through. The skin can be inflated at pleasure, and their owners will cross even rapid and dangerous rivers on them with great skill.

The Jhelum, which forms the eastern boundary of the district for 72 miles, is not navigable throughout any part of that distance. The bed is rocky and the stream very rapid, and of very variable depth. Much timber is floated down the river in rafts and logs from the forests of Kashmír, but this is the only traffic on its waters. The only boats in use on its surface are those at the ferries, a list of which, with the distances between them, is given here. There is a good deal of traffic at some of these ferries between British and Kashmír territory.

Name of river.	Station.	Distance in miles.	Remarks.
Jhelum	Khodar            Serri            Malot            Rám Patan            Lachbman            Oan            Sálgráon            Dángalli            Hill	16 miles from Marree. 8 12 12 12 12 12 12 12 12 12 12 12 12	Ferry only. Ditto. Ditto. Ditto. Ditto. Ditto. Ditto. Ditto. Ditto. Ditto. Ditto.

There are four ferry boats kept on the Jhelum in the Murree tahsil, four in the Kahuta tahsil, and five in the Gujar Khan tahsil.

In addition to these ferries, sarnás or inflated goat skins are kept at the following places, by aid of which natives of these tracts make a practice of crossing the river :--

Hil near Anwáli, Piota of Kuranna Kalán, Kullari, Barimár Bariáka in Malot Sattián, all in tahsíl Murree; and at Kanand, Karot, Sang (of Janhatal), Soa, Banáhil, and Balimah in tahsíl Kahuta.

Reilway and railway stations.

The North-Western Railway runs through the district from Missa to Attock, and a branch line runs from Golra Junction to Khushálgarh. The total mileage of railway in the district is 164, of which 96 miles are on the main line and 68 miles on the Kohát-Khushálgarh branch.

CHAP. IV .- PRODUCTION AND DISTRIBUTION.

209

NORTH-WESTERN RAILWAY.

Length of main line and branches of North-Western Railway, Ráwalpindi District.

MAIN 1	LINE.		KHUSHALGARH BRANCH.			
Name of station.	Mileago from Kiámari.	Distance be- tween stations.	Name of station.	Mileage from Kiámari.	Distance be- tween stations.	Remarks.
Beginning of Rá- walpindi District Missa Keswál Gujar Khan Mandra Riwát Hoomack * Sohan Ráwalpindi Katch- eri ‡ Ráwalpindi Bokra * Golra Junction Sangi Jáni † Serai Kála Hasan-Abdál Burhán	959\$ 960 9651 974 <u>4</u> 983 <u>\$</u> 987 <u>4</u> 990 <u>3</u> 990 <u>3</u> 1,001 <u>4</u> 1,001 <u>4</u> 1,012 1,016 <u>8</u> 1,026 1,032 <u>\$</u>	Mile. 03 19 1 38 94 8 24 4 44 4 44 4 44 4 44 4 6 8 6 8 6 8	Lawrencepur Campbellpur Attock bridge station End of Ráwal- pindi district. Golra Junction Kutbal ‡ Fatehjang Chautra ‡ Káhal § Pind Sultáni } Langár Khushálgarh	$1,037\frac{1}{5}$ $1,046\frac{1}{5}$ $1,055\frac{1}{5}$ $1,055\frac{1}{5}$ $1,019\frac{1}{5}$ $1,026\frac{1}{5}$ $1,024\frac{1}{5}$ $1,046\frac{1}{5}$ $1,054\frac{1}{5}$ $1,054\frac{1}{5}$ $1,054\frac{1}{5}$ $1,054\frac{1}{5}$ $1,066$ $1,075\frac{1}{5}$	535 86 85 0 133 7 7 85 4 4 4 3 7 11 4 9 3	

Norg.-Longth of North-Western Railway, Ráwalpindi District-

Total		166.245
Main Line from Missa to Attock Khushálgarh Branch from Golra to Khushálgarh	<b>.</b>	95.875 70.37

٠..

Crossing stations yet opened for the traffic. Sangi Jani crossing station made over to the Traffic Department on 30th June 1894. Flag stations. Crossing station closed. ł

Those marked (‡) are only "flag-stations," at which no buildings have been built, and at which the Mail trains do not stop. Platforms and buildings were erected at Kutbál, Gaggan and Káhal on the branch line, but owing to the small amount of traffic no establishment is maintained at these places which are now treated as flag-stations only.

It is expected that the new alignments in connection with the improvements of the gradient between Jhelum and Ráwal-pindi will be opened in 1895, stations Riwát, Hoomack and Sohan would then disappear, and would be replaced by new stations near Ladhra Siála and Khana: The new line between Jhelum and Ráwalpindi will be four miles longer than the old line, and the mileage of Ráwalpindi and all stations north of it

Chapter IV, E.

# Communications

Railway and rail-way stations.

### 210 CHAP. IV.—PRODUCTION AND DISTRIBUTION.

Chapter IV, E. Communications. Railway and railway station.

would be increased accordingly. New railway sidings have recently been completed to the arsenal and to the Brewery. A new line of railway is in progress of construction to connect up Mári, on the Sind-Ságar Railway, with Attock; this new line would be 96 miles long. At present, owing to financial difficulties, construction is being proceeded with only on the northern section near Campbellpore. The line passes through a difficult country, necessitating some  $2\frac{1}{2}$  miles of tunnelling and many large bridges, running up to 150 feet high.

Metalled and unmetalled reads.

The metalled roads of the district are the Grand Trunk road, which traverses the district from Missa to Attock, the Ráwalpindi-Kohát road, and the Ráwalpindi-Kashmír road.

The Grand Trunk road is kept in excellent repair, and is still much used notwithstanding the existence of the railway, though there is nothing like the traffic on it that there once was.

The Ráwalpindi-Kohát road is now of comparatively little consequence since the construction of the Khushálgarh line of railway, and is not thoroughly metalled throughout, but is fit for wheeled traffic.

The road to Murree for the first 22 miles out of Ráwalpindi is fairly level and easily maintained, but for the last 5 miles it is very steep, and as it runs through much sandstone formation it is not easy to keep it in good order. Ten miles from Ráwalpindi the road crosses a water-course, usually dry, which in heavy rains becomes a foaming torrent, and stops all traffic, rarely, however, for more than a few hours. Several fatal accidents have occurred at this spot, owing to the attempt to cross while the torrent was in flood.

The old road beyond Murree towards Kashmír only runs for 12 miles in the Ráwalpindi district, and is not metalled or fit for wheeled traffic.

The new Kashmír road, which has been lately opened is metalled and suitable for traffic of all kinds. A considerable detour had to be taken to make it so. There are 30 miles of this road in the Ráwalpindi district. The construction of this road has required much labor, and has been a matter of considerable difficulty owing to the tendency to landslips during the rainy season.

A mail tonga runs throughout the year from Ráwalpindi to Murree, and there are two Companies which run tongas during the season, accomplishing the journey from Ráwalpindi to Murree in about six hours, and from Murree to Ráwalpindi in about four hours; and maintain bullock trains. There is a toll on this road, at which high rates are charged on all kinds of traffic. Tongas now run through from Ráwalpindi to Báramulla in Kashmír.

A mail cart runs daily from Hasan Abdál to Abbottabad and vice versá.

Digitized by Google

#### CHAP. IV .- PRODUCTION AND DISTRIBUTION. 211

A list of camping-grounds and halting-places on these roads Chapter IV, E.

is giv	en here :				Communicati
Route.	Halting plac	es.	Distance in miles.	Kemarks.	Metalled and metalled roads.
RAWALPINPI TO Murree road.	Bhárakao Tret Murreo		131 121 131 131	Encamping-ground, dâk bungalow. Encamping-ground, dâk bungalow, sarái. Hotels ; sarái and encamping- ground at Sanny bank.	
	Gujar Khan		15 (from Soháwa, Jhelum district.)	Encamping-ground, sarái, District bungalow.	
K ROAD.	Mandra Riwát Ráwalpindi	•••	9 11 12	Encamping-ground and sarái. Encamping-ground and sarái. Encamping-ground, sarái, dâk bun- galow, and hotels.	
GRAND TRUNK ROAD.	Sangjáni Sarái Kála	•••• •••	$14 \\ 6$	Sarái and encamping-ground. Encamping-ground, D. P. W. bun- galow ; unmetalled road towards Hazára runs from this place.	
(JRA)	Hasan Abdúl		9	Encamping-ground, sardi, dåk bun- galow; metalled road to Abbot- tabad branches off.	
	Hutti		15	Encumping-ground and private sarái (an unmetalled road runs to- wards Hazro), D. P. W. bungalow-	
	Attock	•••	12	Encamping-ground, dâk bungalow.	
•	Naugázi		14	Encamping-ground.	
KOHAT ROAD.	Fatehjing		15	Encamping-ground, sarái, District bungalow.	
BC BC	Gaggan		10	Encamping-ground.	
IAT	Kamilpur		10	Ditto.	
RAWALPINDI TO Kohat Road.	Pind Sultáni Jand	·•• ···	12 11	Sarái, and District bungalow. District bungalow, sarái, encamp- ing-ground.	
NIR	Murree			Camping ground-hotels.	
Kashmir foad.	Dewal		11	Encamping-ground, sardi, and dak bungalow.	

The most important unmetalled roads of the district are The most important unmetalled roads of the district are from Ráwalpindi to Kahuta (23 miles), whence several branch roads, fit for camel traffic, proceed to the different ferries on the Jhelum, Oan, Salgráon, Lachhman, and from which a mountain road runs across the hills, viâ Karor and Parhana, to Murree (24 miles), meeting the Ráwalpindi-Kotli road in the Narai valley. From Ráwalpindi to Murree, through Karor direct (46 miles). Ráwalpindi through Kúri and on to Murree through Angúri. Ráwalpindi to Chauntra (22 miles) and on to Chakwál, and Ráwalpindi to Talagang.

Roads also run from the Grand Trunk road at Riwát to Kalar and to Kahuta (12 miles) and branches to the various

ommunications. Metalled and un-

.

Digitized by Google

#### 212 CHAP. IV .- PRODUCTION AND DISTRIBUTION.

Chapter IV, E.

Communications. metalled roads.

grounds.

From Riwát to Banda (14 miles) and Riwát to Basali ferries. (18 miles). Ráwalpindi to Kotli up the Narai valley (32 miles), Metalled and un and thence to Murree (14 miles) from Kotli. From Ráwalpindi direct to Hazára across the Márgalla range, and from the Grand Trunk road at Kála-ka-sarai and again from Hasan Abdál to Abbottabad, and from Sangjáni to Fatehjang (15 miles), and from Kála-ka-Sarai to Fatehjang (13 miles).

> A military road runs from Attock to Makhad (74 miles), viâ Chhoi and Pind Sultáni. A metalled road has been constructed between the Lawrencepur station and Hazro viâ Hatti. Other roads run from Hazro to Hatti and Campbellpur and thence to join the Attock-Makhad road at Chhoi; from Hazro to Kolián; from Hasan Abdál to Fatehjang (16 miles); from Hazro to Gondal (9 miles). Campbellpur to Akhori and on to Fatehjang (20 miles); from Pind Sultáni to Pindigheb (18 miles) and Pindigheb to Makhad (31 miles). From Fatehjang to Dandi Dhok Rahmat and on to Kálabágh and Talagang. Jand to Maira and on to Talagang. Jand to Pindigheb (18 miles). From Pindigheb to Pari and out into the Jhelum district, and Pindigheb to Kot Maliarán and on to Chakwál.

> A broad unmetalled road runs from the Grand Trunk road at Mandra through Játli (34 miles) to Chakwal, and from Gujar Khan to join this road at Játli. From Gujar Khan to Baghám (16 miles); from Mandra to Kallar (10 miles), whence roads run to each of the ferries at Dangalli, Salgráon, Oan and to Bewal, to Kahuta (14 miles) and to Riwát (14 miles). A great many cross roads meet at Kallar. A road runs from Fatehjang to Talagang, and one from Fatehjang to Chauntra (26 miles).

> There are no roads properly so called at all in the hills. The road from Ráwalpindi to Murree viá Bhárakao and Tret and on to Dewal is the only one fit throughout for camels, but bridle-paths in addition to those mentioned above run from the various ferries to Murree, from Murree to Karor through Chaka, and from Tánda to Kotli, and Tánda to Murree. There are other village paths but none requiring mention. Six miles of the Murree-Abbottabad road through Chhanglagalli lie in this district.

Encamping-There are in all 31 recognized camping-grounds in the district :---

> Seven in tahsíl Ráwalpindi-at Ráwalpindi, Riwát, Sangjáni, Kála-ka-sarai, Usmán Khattar, on the road from Kála-ka-sarái to Hazára, and Naugázi.

> Six in tahsíl Attock-Hasan Abdál, Saidan Baoli or Hatti, Attock, Hazro, Campbellpur, Chhoi, on the road from Attock to Makhad.

Two in Fatehjang—Fatehjang and Gaggan.

Eight in tahsil Pindigheb-Kámilpur, Pind Sultáni, Jand Lambidhan in the Kála Chitta hills, on the road from Makhad

### CHAP. IV .- PRODUCTION AND DISTRIBUTION.

213

to Attock; Jába between Jand and Makhad, Lakarmár, on the same road, Makhad, Thátti Núr Ahmad Shah, on the road from Fatehjang to Pindigheb.

One in Kahuta at the head-quarters of the tahsil.

Four in tahsil Murree-at Tret, Sunnybank, Dewal and Karor, on the road from Ráwalpindi to Murree, viâ Karor.

Three in Gujar Khan-Gujar Khan, Mandra, and Játli on the road from Mandra to Chakwál.

Dâk Bungalows provided with servants and furniture are only to be found at Ráwalpindi, Bhárakao, Tret, Dewal, Hasan Abdál and Attock.

District or Police bungalows are to be found at Fatehjang, District o at Jand, Dandi, near Pindigheb, Thatti Núr Ahmad Shah, and <sup>bungalows.</sup> Pind Sultáni, in Pindigheb; and at Parhana, Karor and Kotli, in the Murree tahsil and at Kahuta. These are provided with furniture but no servants, and are reserved for the use of Police and District Officers, except under special permission.

There are 36 saráis in the district, 18 belonging to Government and 18 to private individuals, on the various roads of the district. Of the 18 private saráis, 11 are in Ráwalpindi itself. There is very fine private sarái with a handsome frontage at Sangjáni, built by Sirdár Soján Singh, but owing to the opening of the Railway it is now almost deserted.

Communications have vastly improved since Colonel Suitability of roads Cracroft wrote his report, but owing to the rough and uneven for wheeled traffic. surface of the district, they still leave much to be desired. Carts are much more common than they used to be, but can still only be used on the main lines of communication. The country roads are never fit for wheels.

The following is a list of the post offices in the district :-

Names of P	ost Offic	268.	Description of Offices.	Remarks.		
Murree Clifden Ghariál Goragalli Kuldána Thoba Topa Dewal Karor Kohála Kotli			Disbursing Sub-Office Do. Do. Do. Do. Branch Office Do. Do. Do.		M. O. S. B. & C. M. O. & S. B. C. M. O. & S. B. Do. Do. M. O. & S. B. Do. Do. C. M. O. & S. B. M. O. & S. B.	

Communications. En camping-grounds.

Chapter IV, E.

Dåk Bungalows.

District or Police

Saráis.

Post offices and telegraphs.

١.

1

, 1

214 CHAP IV.-PRODUCTION AND DISTRIBUTION.

.

.

•

Chapter IV, E.							
Communications. Post offices and telegraphs.		Names of Pos	ot Offic	e <b>s</b> .	Description of Offices.	Post	Remarks.
	No.						
	12	Ráwalpindi			Disbursing		С. М. О. & S. B.
	13	Attock	•••	···	Sub-Office	•••	M. O. & S. B.
	14	Campbellpur	• • •	•••	Do.		Do.
	$\frac{15}{16}$	Fatehjang Gujar Khan	•••	•••	Do. Do.	•••	Do. Do.
	17	Hasan Abdál	•••	•••	Do.	•••	Do.
	18	Hazro		•••	Do.		C. M. O. & S. B.
	19 20	Kahuta Lálkurti Bázár	•••	•••	Do.	•••	M. O. & S. B.
	20 21	Mandra		•••	Do. Do.		Do. Do.
	22	Ráwalpindi cit	у		Do.		C. M. O. & S. B.
	$\frac{23}{24}$	Ráwalpindi Ku West Ridge	•		Do. Do.		Do.
	25	Bahtar	···• ···	•••	Do.	•••	Do. M. O. & S. B.
	26	Basel	•••		Do.		Do.
	27	Domel		•••	Do.	•••	Do.
	28 29	Landabázár Mohulla jbangi	•••	•••	Do. Do.	.•.	Do. Do.
	30	Chakri-Dhairi			Do.		Do,
	31	Dera Khálsa		•••	Do.		Do.
	32 33	Golra Kála-ka-sarái	•••	•••	До. До.		Do. Do.
	34	Kirpa	••	•••	D0. D0.	•••	Do. Do.
	35	Kúri		•••	Do.		Do.
	86 37	Riwát		•••	Do. Do.	•••	Do.
	38	Sangri Sayadpur	•••	••••	Do.	•••	Do. Do.
	<b>3</b> 9	Shahála Ditta			Do,		Do.
	40	Siála	•••	•••	Do.	•••	Do.
	41 42	Sohan Takhtpari		···	Do. Do.	•••	Do. Do.
	43	Tret			Do	•••	C. M. O. & S. B.
	44	Udhowál	•••		Do.		M. O. & S. B.
	45 46	Jallur Jand	 	•••	Branch Office	•••	M. O. & S. B. Do.
	47	Khunda	•••	•••	Do.	•••	Do.
	48	Kot Fateh Kha	an	•••	Do.		Do.
	49   50	Langar Makhad	•••	•••	Do. Do.	•••	Do. Do.
	51	Nára		••••	Do.	•••	Do.
	52	Pindigheb	•••		Do.		Do.
	53 54	Thatta Bewal	•••	•••	Do. Do.		Do. Do
	55	Dára Bhoda	<b>.</b>		Do. Do.		Dо. Do,
	56	Derabakshián			Do.		Do.
	57 58	Dhangdeo Dowlatalla		·••	Do. Do		Do. Do
	<b>5</b> 9	Guliána	 		Do. Do.		Do. Do.
	60	Kázián			Do.		Do.
	61 62	Kuntriála Sukho	••		Do. Do		Do.
	63	Sayad Kasrawi	ín.		Do. Do.		Do. Do.
	64	Burhán			Do.	•••	Do.
	65 66	Harro Bridge	•••	••	Do.		Do.
	67	Wah Gorgushti	····	•••	Do. Do.	•••	Do. Do.
	- •			•••	20.		<b>2</b> 0,

.

CHAP. IV.-PRODUCTION AND DISTRIBUTION.

215

Chapter IV, E. Communications. Description of Post Offices. Post offices and telegraphs. Names of Post Offices. Remarks. No. Lawrencepur Choa Bhagtán Kallar Matore Nára Thoya Basali Banda Chak Beli Chauntra Gungrila Harnaul Kulián 68 69 70 71 72 73 74 75 76 77 78 79 80 Branch Office ···· ··· ··· ··· ··· ••• •••

Norg.-"C." = Combined Post and Telegraph Office; "M. O." = Money Order Office "S. B." = Saving Bank.

A telegraph line runs along the whole length of the main line of the railway, and along the branch line to Khushálgarh and thence to Kohát; and another line runs to Murree, whence it is continued to the various military stations in the Gallies.

Digitized by Google

# CHAPTER V.

### SECTION A.-ADMINISTRATION AND FINANCE.

Chapter V, A. Administration and Finance. Executive and

Execut i v e Judicial. The Administration of the Ráwalpindi district consist of a Deputy Commissioner with usually five Assistants or Extra Assistants, and a District Judge.

One of these Assistants has his head-quarters at Attock, and is in charge of what is known as the Attock Subdivision, comprising the two tahsils of Attock and Pindigheb.

During the hot weather months there is always a European Assistant Commissioner posted at Murree in charge of that subdivision, but he does not usually remain in the district in the cold weather.

The district forms part of the division of the same name which has its head-quarters also at Ráwalpindi, and the Deputy Commissioner is subordinate to the Commissioner of the Ráwalpindi Division. A Divisional Judge is also posted at Ráwalpindi to whom the District Judge is subordinate.

Each tahsil is in charge of a Tahsildár assisted by a Náib, except in Murree where the work is not heavy enough to require a Náib-Tahsildár. It is also very doubtful whether there is any necessity for a Náib-Tahsildár at Kahuta.

The subordinate Revenue staff consists of one district kánúngo, 23 kánúngos, and 327 patwárís and 22 náib-patwárís thus distributed by tahsíls :--

		KA	NUNGO	8.	PATWARIS.			
Таныг.		Office.	Field.	Total.	Patwárís.	Náibs.	Total.	
Attock Kahuta Murree Pindigheb Gujar Khan Fatehjang Deputy Commissioner's Office	· · · · · · · · · · · · · · · · · · ·	1 1 1 1 1 1 1 8	3 2 1 2 3 2  15	4 3 2 3 4 3 1 23	64 60 35 20 40 64 44  327	4 3 2 3 4 3  22	68 63 38 22 43 68 47  349	

#### CHAP. V.-ADMINISTRATION AND FINANCE.

There are usually three Munsiffs attached to the district who sit two at head-quarters, one at Gujar Khan. A Munsiff is also posted at Murree during the hot weather. All the Munsiffs of the district have jurisdiction over the whole district, but the Munsiff at Gujar Khan hears cases from tahsils Gujar Khan and Kahuta.

There is a Cantonment Magistrate in the Ráwalpindi cantonment, and a Bench of Honorary Magistrates in the Ráwalpindi city. There are seven of these Honorary Magistrates. The Bench in 1893 consisting of the following gentlemen :--

- Pir Sadr Din, of Ratta Hotar. 1.
- 2. Sayad Amír Haidar Shah.
- Sirdar Tára Singh. 3.
- 4. Malik Khazán Singh, Kalál.
- 5. Lála Seva Rám.
- 6. Rája Karmdád Khan.
- 7. Nabi Bakhsh, Khoja.

In addition to the Bench of Honorary Magistrates for the town of Ráwalpindi there are the following Honorary Magistrates in the district :---

- 1. Mr. Dhanjibhoy F. Commodore, Khan Bahádur, 1st class-Jurisdiction, Ráwalpindi district.
- 2. Malik Aulia Khan, of Pindigheb, 3rd class-Jurisdiction, 36 villages in the Pind Sultáni Police station circle.
- 3. Sirdár Suján Singh, Rái Bahádur, 2nd class-Jurisdiction, tahsíl Ráwalpindi.
- 4. Bedi Gurbakhsh Singh, of Kallar, 3rd class-Jurisdiction, tahsíls Kahuta and Gujar Khan, except the village Daulatalla in tahsil Gujar Khan.
- 5. Sirdár Muhammad Ali Khan, of Kot, 3rd class-Jurisdiction, 18 villages in tahsil Fatehjang.

Hindu and a Muhammadan always sit together to try А The Bench has the powers of a second class Magistrate. cases.

Muhammad Husain Khan, son of Fateh Khan, of Kot, is invested with the powers of a Magistrate of the 3rd class, within his jágír, and Gholám Muhammad Khan, always known as the Khan of Makhad, was invested with Magisterial powers within the Makhad iláka, but this latter is now dead.

There is a large jail at the head-quarters of the district with accommodation for 915 prisoners, 60 female and 855 male. It is fine stone building, on the radiating system, and is now and has been for the last five years extremely healthy, though it has not always been so. Convicts are sent to it from the neighbouring districts of Pesháwar, Kohát and Jhelum for want of room in the jails of those districts. Escapes from this

Jails.

Chapter V, A.

217

Administration and Finance. Munsiffs.

Magistrates.

218

#### CHAP. V.-ADMINISTRATION AND FINANCE.

Administration and Finance Jails.

Chapter V, A.

Police force.

jail are not frequent, only 13 having occurred within the last five years. The accommodation in the jail is ample. The manufacture of rugs, *darries*, blankets, sacking cloth, *munj* matting, paper and the practice of lithography are the principal remunerative occupations of the prisoners in the jail. There is also a large jail garden.

Statistics of criminal trials, of police enquiries, and convicts in jail for the last five years will be found in Tables Nos. XL, XLI and XLII.

The police force of the district is controlled by a District. Superintendent of Police with one or more Assistants. There are also five Inspectors of Police, of whom two are usually Europeans; 26 Deputy Inspectors; 135 Sergeants divided into three grades; 31 Mounted Policemen; and 832 Constables divided into two grades.

The strength of the police force as given in the Report for 1893 is given here—

			DISTRIBUTION.			
Class of Police.		Total strength.	Standing Guards.	Protection and detection.		
District (Imperial) Cantonment Municipal	 	  729 125 166	149 	580 125 166		
Total	•••	 1,020	149	871		

In addition to this police force there are in the district 1,032 village watchmen. These are paid at the rate of from Rs. 5 to 4 per mensem, except in the mountainous tahsils of Murree and Kahuta, where they are paid chiefly in grain, being given only Rs. 4 per annum in cash.

There are 21 police stations (thánás), and 16 small ones (chaukís) and 27 cattle-pounds.

These are distributed over the district as follows :---

Tahsíl Ráwalpindi.— Thánús—Ráwalpindi city, Ráwalpindi cantonments, Ráwalpindi, Riwát Bhárakao and Sangjáni. Cattle-pounds—Ráwalpindi city, Ráwalpindi cantonments, Ráwalpindi, Sangjáni, Riwát, Bhárakao.

Tahsíl Attock.—Thánás—Hassan Abdál, Hazro, Attock. Chaukís—Harun, Hazro, Jadíd, Saidan Báoli, Attock, Chohi, Maláhi-Tola. Cattle-pounds—Hasan Abdál, Hazro, Attock, Choi.

### CHAP, V.-ADMINISTRATION AND FINANCE.

Tahsíl Pindigheb.—Thúnús—Pindigheb, Pind Sultáni, Makhad. Chaukis—Jand, Khewra, Lambidhan, Nára. Cattlepounds—Pind Sultáni, Makhad, Pindigheb, Narara, Jand.

Tahsíl Fatehjang. - Thánás - Fatehjang, Chauntra. Cattlepounds - Fatehjang, Chauntra.

Tahsíl Gujar Khan. – Thúnús–Játli, Gujar Khan, Mandra. Cattle-pounds–Játli, Gujar Khan, Mandra.

Tahsíl Kahuta.—Ihánás—Kallar, Kahuta. Cattle-pounds —Kallar, Kahuta.

Tahsíl Murree. — Thánás — Murree, Kotli. Chaukis — Karor, Dewal, Tret, Sila, Gorógalli. Cattle-pounds – Kotli, Karor, Murree, Dewal, Tret.

The district is within the Ráwalpindi Police circle under the control of a Deputy Inspector-General of Police, who has his head-quarters in Ráwalpindi.

There are no criminal tribes in the district proclaimed under the Act.

The gross revenue collections of the district for Gross re the last 25 years, so far as they are made by the Financial collections. Commissioner, are shown in Table No. XXVIII; while Tables Nos. XXIX, XXXIII, XXXIV and XXXV give further details for Land Revenue, Excise, License Tax and Stamps, respectively.

There is only one distillery for the manufacture of native spirits in the district situated at Ráwalpindi. Fifteen thousand seven hundred and fourteen gallons of European liquors, 6,057 gallons of rum, and 9,992 gallons of country spirits are returned as having been consumed in 1892-93.

The consumption of European liquors by the inhabitants of the city and district is yearly increasing in preference to country spirit, but the consumption of both has greatly increased of late years with the increase of population. Cultivation of the poppy is carried on to a very limited extent, the opium produced being used only by the cultivators themselves, and not for purposes of trade. In 1885-86, 19 acres were grown, in 1893, 15 acres were grown.

There is now no establishment connected with the Salt Department in the district.

The Punjab District Board Act, XX of 1883, was District Boards and extended to the Ráwalpindi district by *Punjab Government* Municipalities. *Gazette* Notification No. 2473, of the 8th November 1883, and a District Board of the 2nd class was established and came into existence on the 7th July 1886, in accordance with Government Punjab Notification Nos. 129, 130 and 132, dated 7th July 1886.

Chapter V, A.

219

Administration and Finance. Police force.

Gross revenue



220

### CHAP. V.-ADMINISTRATION AND FINANCE.

Chapter V, A. Administration and Finance. District Boards ex-officio. The Board is constituted under Section 11 of the Act by Government Notification No. 131, dated 7th July 1886, wholly of appointed members, of whom 77 are non-official, and 11 pointed members, of whom 77 are non-official, and 11

and Municipalities. The ex-officio members are :-

The Deputy Commissioner, Chairman.

The Civil Surgeon, Ráwalpindi.

Inspector of Schools, Ráwalpindi circle.

Executive Engineer, Ráwalpindi Provincial Division.

Tahsíldár of Ráwalpindi.

Ditto	Attock.
Ditto	Kahuta.
Ditto	Murree.
Ditto	Pindigheb.
Ditto	Gujar Khan.
Ditto	Fatchjang.

No local or tahsíl Boards have been established.

The Board meets at Ráwalpindi for the disposal of business, generally once a quarter, or oftener if the state of the business requires meetings to be assembled more frequently.

In the last official year of 1892-93 the income of the Board was Rs. 89,015, and the expenditure Rs. 90,786, the details of which are exhibited in the subjoined table :--

	INCOME.				Expenditues.																		
Balance at end of March of 1892.	f cess under Section 9 of Act.	Miscellaneous receipts.	Total.	Office establishment and contingencies.	Education.	Medical.	Fairs.	Veterinary charges, åc.	Public gardens.	Printing and stationery.	Charitable donations.	Sarai establishment and staging bungalows.	Rewards for destruction of snakes, dogs, and wild animals.	Contribution to Provincial Bervices.	Mincellaneous.	Total Civil Charges.	Public Works.	Total expenditure.	Balance at close of 1602-03.				
Rs.	Rs.	Rs.	Rs.	Rs.	Rs.	Rs.	Rs.	Rs.	Rs.	IRs.	Rs.	Rs.	Rs.	Rs.	Rs.	Rs.	Rs.	Rs.	Rs				
42,475	81,397	7,618	1,31,420	6,423	22,757	15,193	Ħ	1,258	1,333	692	110	237	3	15,277	1,437	65,508	26,278	90,798	169,04				

CHAP. V .-- ADMINISTRATION AND FINANCE.

There are a few municipalities :---

Murree,
 Ráwalpindi,
 Attock,
 Attock,
 Attock,

4.

} of the 2nd class. Hazro,

5. Pindigheb,

The Municipal Committees are composed of ex-officio, nominated and elected members.

The following table shows how each Committee is constituted :-

					NUMBER OF MEMBERS.							
	Committee.				Ez-officio.	Nominated.	Elected.	Total.				
Murree Ráwalpind Attock Hazro Pindigheb	•••	 	···· ··· ···	···· ·	4 3 3 4	 3  1 8	8 12 6 8 	12 18 9 12 12				

Of the 12 members of the Murree Municipal Committee, the four ex-officio members consist of Deputy Commissioner, President, Assistant Commissioner, Vice-President, Civil Surgeon and Executive Engineer, Ráwalpindi Provincial Division, and the eight elected members are elected by qualified European and native house proprietors.

The three ex-officio members of the Ráwalpindi Committee are the Deputy Commissioner, the Civil Surgeon, and the Tahsildár. The four nominated members are appointed by Government, and the 12 elected members represent the 12 wards into which the city has been divided for election purposes.

Of the Attock Committee, the three ex-officio members are the Assistant Commissioner, Attock, the Tahsíldár of Attock, and Native Medical Officer, Attock, and the six elected members represent the six wards of the city.

Of the Hazro Committee, the three ex-officio members are the Assistant Commissioner or Extra Assistant Commissioner, Attock, and the Tahsildár, Attock, Assistant Surgeon, Huzro, and eight elected members represent the wards of the town.

The four *ex-officio* members of the Pindigheb Municipality are the Deputy Commissioner, President, the Assistant Com-missioner or Extra Assistant Commissioner, Attock, the Tahsildár, Pindigheb, and Assistant Surgeon in charge of the dispensary. The 12 nominated members are appointed by Government, and represent the interest of the different classes of the inhabitants of the city.

221

Chapter V, A.

Administration and Finance. Municipalities.

#### CHAP. V.-ADMINISTRATION AND FINANCE.

Chapter V, A. Administration and Finance. Municipalities. 222

The Committees, as existing, are constituted under the rules framed by Government under Act IV of 1873, but the new Punjab Municipal Act XIII of 1884 has been extended to the several municipalities, and the election rules framed under that Act will be shortly brought into force in all except Pindigheb, into which it is not proposed to introduce the elective system. The committee of this municipality will consequently consist wholly of nominated members as at present.

The chief source of income in the Murree Municipality is derived from taxes on houses and lands, and in the other municipalities from the octroi duty.

Table No. XXXVI gives the income and expenditure from district funds which are controlled by a committee consisting of 77 members selected by the Deputy Commissioner from among the leading men of the various tahsils, and the eleven usual *ex-afficio* members, and the Deputy Commissioner as President.

Table No. XLV gives statistics for municipal taxation, while the municipalities themselves are noticed in Chapter VI. The income from provincial properties for the last five years is shown below :--

Source of income.		1889-90.	1890-91.	1891-92.	1892-93.	1893-94.
Ferries with boat bridges Ferries without do. Staging bungalows, &c Encamping-grounds Cattle-pounds Nazúl properties	····	Rs. 3,613 2,356 2,230 3,610 124	Rs.  3,229 2,664 2,881 3,536 251	Rs. 3,204 2,990 2,440 3,640 241	Rs. 3,125 2,318 2,236 3,564 297	Rs.  3.070 2,417 2,118 4,428 110
Total		11,933	12,561	12,515	3,540	12,133

The ferries, bungalows, and encamping-grounds have already been noticed on pages 212 and 213 and the cattle-pounds on page 218. Of the  $naz \acute{u}l$  properties, the most valuable, pecuniarily, are the gardens at various takisil head-quarters and the park at Ráwalpindi, while those of antiquarian interest are the old Buddhist Tope and other ruins at Manikiála, the old saráis at Riwát and Sarai-Kála, and the tomb of Núr Mahal, one of Jahángír's Queens, and the adjacent tank at Hasan Abdál. Near the last named place is the picturesque garden of Wáh and the ruins of a pleasure palace, once a favorite summer resort of the emperors, which were formerly  $naz \acute{u}l$ property, but have been made over to Muhammad Hayát Khan, Assistant Commissioner, on condition of his not allowing them to fall into further decay. Figures for other Government estates are given in Table No. XVII, and they and their

#### CHAP. V.-ADMINISTRATION AND FINANCE.

proceeds are noticed in the succeeding section of this chapter, in which the land revenue administration of the district is treated of.

There were at the close of 1893-94, 435 indigenous schools of all kinds in the district, for boys, and 228 for girls. The indigenous schools for boys have, since the date of the last Settlement Report, fallen to about a third of their former number, due chiefly to the fact that schools with 6 pupils or less are no longer registered, but it is partly also due to carelessness in the compilation of the returns by the patwárís, whose figures there are no means of checking. The number of girls' schools has been more than trebled, and there is no way of accounting for this large increase, except by supposing that there was some error in the previous report. In 1887-88, the earliest year for which figures are available, the number of indigenous girls' schools was 376. Judged from this fact, these schools also appear to have been decreasing instead of increasing.

Of the boys' schools, 35 taught Arabic with translation, 21 Persian with translation, and 3 Sanskrit with translation; 32 were Urdu schools, 60 Gurmukhi, 1 Hindi and 2 Mahájani; 268 taught the Qurán by rote and one Sanskrit by rote, and 12 were other elementary schools not preparing for the Entrance, Middle School or Primary Examinations. Of the girls' schools, 220 were Qurán schools, 7 Gurmukhi and one Hindi.

The number of scholars under instruction in the 435 boys' schools was 6,910, and that of girls' 2,779. Of the former, 529 learned Arabic with translation, 261 Persian, and 75 Sanskrit; 905 belonged to the Urdu schools, 817 to the Gurmukhi, and 121 to the Mahájani; 15 learned Hindi. The Qurán schools had an aggregate roll of 3,519, the solitary school teaching Sanskrit by rote had 12, and the other elementary schools 656. Of the girls, 2,661 belonged to the Qurán and only 118 to the other schools.

By creed, 5,536 boys and 2,661 girls were Muhammadans, 310 boys and 17 girls were Sikhs, and 1,060 boys and 101 girls were Hindús. There appear to be no girls now taught with boys anywhere.

No information is available as to the number of teachers employed in indigenous schools, but one teacher to each is a fair estimate.

Twenty-two indigenous schools have been brought under departmental influence and are in receipt of grants-in-aid. The Inspecting Officer does not inquire into the religious instruction given in these schools, but confines his examination to the three Rs. and to Geography where it is taught. The standards laid down for these schools are five, the highest coming up very nearly to the course prescribed for the 4th class in Vernacular Primary

Chapter V, A.

223

Administration and Finance. Schools.

### 224 CHAP. V.—ADMINISTRATION AND FINANCE.

Chapter V, A. Administration and Finance. Schools. Schools, the chief difference being that in the latter some Persian is taught, while this subject finds no place in the course prescribed for the 5th standard in indigenous schools. The conditions of grants are very simple and liberal, and as a consequence, the number of applicants for aid has been steadily increasing from one in 1887 to twenty-two now. The most flourishing of these aided indigenous schools are the following:-

(1) Nala, (2) Adhi, (3) Jairo Ratiál, (4) Jajja, (5) Dhumáli and Ahmadji's school at Hazro.

Table No. XXXVII gives figures for the Government, Board, Aided, and Unaided Public Schools for general education as they stood at the close of 1893-94.

Besides these, there is one Government Normal school in the city of Ráwalpindi under the direct control of the Inspector of Schools, and one College Department teaching up to the Intermediate Standard, in connection with the Mission High School.

The Government School for general education is the Model School attached to the Ráwalpindi Normal School. It is an Anglo-Vernacular Primary School, and serves as a practising school for the young men under training in the Normal School.

The Board Schools consist of 8 Middle and 68 Primary Schools for boys with one school for girls. Of the former, 3 teach English, viz., the Ráwalpindi and Hazro Municipal, and the Sagri District Board School, the rest being Vernacular schools, viz., those at Gujar Khan, Sukhu, Guliána, Kallar, and Pindigheb. These are all District Board Schools, except the last, which is under the control of the Pindigheb Municipality, and receives a grant of Rs. 372 per annum from the district funds.

The 63 Primary Schools for boys are thus distributed by tahsils:-

Ráwalpindi	tahsil	•••	•••	•••	•••	•••	16
Attock	**		•••	•••			5
Fatebjang	27		•••	•••			9
Pindigheb	,,		•••	•••	•••	••••	5
Kahuta	**	•••	•••	•••	•••		8
Murree	"		•••				5
Guj <b>ar K</b> han	,,		•••	•••	•••	•••	20

All of them, save that at Attock, which is maintained by the municipality of that town, are supported from the District Fund.

CHAP. V.-ADMINISTRATION AND FINANCE.

225

Chapter V, A. Administration and Finance. Schools.

The location of these schools is as follows :----

RAWALPINDI TANSII
-------------------

- 1. Dheri Shahán.
- 2. Golra.
- 3. Shah Allah Ditta.
- 4. Saidpur.
- 5. Kurree.
- 6. Kirpa.
- 7. Sihála.
- 8. Takhalpari.
- 9. Lodhra.
- 10. Malikpur.
- 11. Basáli.
- 12. Nakra.
- 13. Dhalla.
- 14. Banda. 15. Dhamiál
- 16. Tamer (Zamíndári School).

### ATTOCK TAHSIL.

- 1. Ghurghasti.
- 2. Rangu.
- 3. Attock.
- 4. Mirza.
- 5. Hasan Abdál.

#### FATEHJANG TAHSIL.

- 1. Bahtar.
- 2. Qutbál.
- 3. Fatehjang.
- 4. Chakri.
- 5. Adhwál.
- 6. Chauntra.
- 7. Chak Beli.
- 8. Miál (Zamíndári).

#### 9. Sihál (Do).

### PINDIGHEB TAHSIL.

- 1. Thatta.
- 2. Basál.
- 3. Domel.
- 4. Makhad.
- 5. Khunda (Zamíndári).

		DOLO MINION
	2.	Kahuta.
	3.	Thoa.
	4.	Naráli.
	5.	Mator.
	6.	Choha.
	7.	Dobherán.
	8.	Latrar (Zamíndári).
		MURREE TANSIL.
	-	<b></b>
ľ		Kotli.
		Guliára Galli.
		Karor.
		Tret (Zamíndári).
	5.	Osia (Do.)
		GUJAR KHAN TAHSIL.
	1.	Dehryála.
	2.	Qazián.
	3.	Bewal.
	4.	Dhang Deh.
		Bhágpur.
í	6.	••

KAHUTA TAHSIL.

1. Dera Khálsa.

- 6. Kauntrila.
- 7. Dora Budhal.
- 8. Kanyát Khalíl.
- 9. Kahli Bhakrál.
- 10. Harnál.
- 11. Ghungrila.
- 12. Mandra.
- 13. Kalián. 14. Daulatalla.
- 15. Devi.
- 16. Sayad.
- 17. Turkwál.
- 18. Naráli.
- 19. Mankiála.

.

20. Darkála (Zamíndári).

- - Digitized by Google

### 226 CHAP. V.—ADMINISTRATION AND FINANCE.

Chapter V, A.

Administration and Finance. Schools. Of the above, 7 are zamindári schools, which pursue a special course of study, the chief feature of which is that arithmetic is taught strictly on native methods, to enable the scholars, when grown up, to understand the accounts of the village money-lender.

The aided schools consist of one Anglo-Vernacular High, one Anglo-Vernacular Primary at Murree, one Anglo-Vernacular Primary in the Sadr Bázár at Ráwalpindi and two Vernacular Primary Schools, all for boys; and 23 Primary Schools for girls. Of the 5 boys' Schools, 3 belong to the American United Presbyterian Mission, and have been already noticed on page 71. The Murree School was, until October last, a Municipal Board School; but since then it has been transferred to the management of a body of private gentlemen, on the grant-inaid footing. It has recently been raised to the Middle grade. The fifth school is no longer in existence. It was maintained by the Cantonment authorities at Campbellpur, but has been closed, as it was found that it could not be made self-supporting. The girls' schools are under the management of Bedi Khem Singh, who originally established them. They are supported almost entirely by District Funds, and have consequently been recently brought into relationship with the district authorities, but they are still under the direction of the Bedi, who appoints a girdáwar to superintend them. The salary of this officer is chargeable to the District Funds of Ráwalpindi and Jhelum in the proportion of two-thirds and one-third, respectively, as these schools are spread over both districts.

The unaided schools are one Anglo-Vernacular Middle and one Anglo-Vernacular Primary School. The former is maintained by Bhái Buta Singh, a wealthy gentleman of Ráwalpindi, and is situated in the city, the latter by the Arya Samáj of Ráwalpindi in the cantonment bázár.

The number of teachers employed in Boys' Board Schools, in the district was, at the close of the last year, 203, of whom 77 were Muhammadans, 77 Hindús and 49 Sikhs. The majority of them are certificated, but a considerable number of uncertificated men is also employed, due to the fact that the supply of certificated teachers is short of the demand.

The total number of scholars under instruction in boys' schools was 7,751, of whom 4,187 were agriculturists. By creed 2,395 were Hindús, 3,930 Mahammadans, and 1,417 Sikhs. Eight hundred and one learned English. The other languages taught in schools are Urdu, Panjábi, Hindi, Arabic, Persian. Panjábi and Hindi is taught chiefly in girls' schools, and Arabic and Sanskrit in the Secondary Departments of Middle and High Schools. Urdu and Persian are the languages universally taught.

#### CHAP. V.-ADMINISTRATION AND FINANCE.

During the last five years 1,003 boys went up for the Middle School Examination from all classes of schools, and 684 passed. Ninety-seven passed the Entrance Examination out of 173.

Tuition fees are levied in Anglo-Vernacular Schools in strict accordance with the rules laid down in the Punjab Education Code, but in Vernacular Schools a concession of 25 per cent. is allowed on the sanctioned rates. The amount realized during the school year ending on the 30th November 1893 was from Vernacular Schools Rs. 3,158 and from Anglo-Vernacular Schools Rs. 11,515, agriculturists pay no fees in Vernacular Primary Schools, in the Primary Departments of Vernacular Secondary Schools, and in the Lower Primary Departments of Anglo-Vernacular Schools. In the Upper Primary Departments of the latter they pay at half rates, and in the Secondary Departments of schools no concession is shown to them.

The physical instruction of the boys has begun to receive attention of late, but the fact that there is only one itinerant gymnastic instructor for the whole district, does not permit that amount of attention being given to it, which its importance requires.

The school buildings are generally in fair order, but they are ill-supplied with furniture.

All the Secondary Schools maintain boarding-houses in connection with them for the convenience of out-station boys; but the numbers have in many places outgrown the accommodation, and the establishment of servants is also in some instances insufficient. As in other districts, there is a Government Inspecting Officer called the District Inspector appointed to visit the Board Schools quarterly, and to report upon them to the District authorities by whom the matters reported on are laid before the District Board. Matters relating to Municipal Board Schools are referred to the controlling municipalities.

#### The following schools are aided from Provincial revenues :--

At Ráwalpindi the European schools for girls and boys, founded in 1882, with an average attendance of 35 girls and 32 boys, and the Mission School in the city; and at Murree, the Sir Henry Lawrence Memorial Asylum; St. Thomas' College for boys, a Roman Catholic Institution, now affiliated with the Calcutta University; the Convent School for girls; and St. Deny's (Church of England) School, also for girls, which is managed by three of the sisters from St. Deny's, Warminster. The district lies within the Ráwalpindi circle, which forms the charge of the Inspector of Schools at Ráwalpindi. The more important schools of the district are separately noticed below. Table No. XIII gives statistics of education collected at the census of 1831, and the general state of education has already

Chapter V, A. Administration and Finance. Schools.

227

European Schools.

#### 228CHAP. V.-ADMINISTBATION AND FINANCE.

Chapter V, A.

and Finance. Lawrence Memo-

ial Asylum.

been described on pages 97 to 99. In addition to the Government Aided Schools described above, there are three small private Administration schools in Murree for girls and boys.

> The Lawrence Memorial Asylum at Murree is situated about two and a half miles from the Murree station, at an elevation of 6,398 feet above sea-level in north latitude 33° 53", and east longitude 73° 24<sup>1</sup>/<sub>2</sub>". It was founded in 1860 by public subscriptions to perpetuate the memory of Sir Henry Lawrence. The object is to provide for the orphans and other children of soldiers, serving or having served in India, a refuge from the debilitating effects of a tropical climate, and to furnish an asylum wherein a plain, practical education, adapted to the condition of its inmates, may be obtained, and where, by Divine blessing, soldiers' children may be trained to become useful and intelligent members of society, and, above all, consistent Christians. The present accommodation is for 96 boys and 84 girls.

> An essential principle of the Institution is to make children do as much as they can for themselves, believing that, only in this way can a number of children be trained up as useful and intelligent and, to a proper estent, independent members of society. The objection raised, that in India it is impossible for Europeans to compete with natives in manual labour, does not in any way militate against the principle on which the Asylum is worked; children being taught to act for themselves, trains their minds to habits of independence, better prepares them to explain to natives what they require done, and, when returning to Europe, which many of them do, they would be familiar with the necessity of doing many things for themselves. The girls do all the needle-work, cut out and make the new clothes for the boys and themselves, and receive instruction (practical and theoretical) in cooking. Boys do carpentering, household work, &c.

> The sources of income are interest on endowment, amounting to Rs. 4,585 grant-in-aid from Government, subscriptions and donations from private sources, profit from bakery, &c.

> Girls are provided for on completing their education with places as mistresses, &c.

> Boys have joined the Revenue Survey, Public Works Department, Accounts Department offices as clerks, Sub-Medical Department, and the Army, &c.

> The standard of education in both departments is based on the scheme drawn up by the Government Educational Department, rising through the different grades, till reached to one from whence they are provided for in Government or other Departments suitable for the children, and desired by their parents or guardians.

> An account of the Mission Schools has already been given on pages 70 to 72.

### CHAP. V.-ADMINISTRATION AND FINANCE.

The Ráwalpindi Normal School, established in 1857, and situated in the city of Rawalpindi, is, as above stated, under the immediate control of the Inspector of Schools, Ráwalpindi circle. Its object is to prepare young men for employment as teachers in vernacular schools. The students are all stipendiaries, and the total number of stipends sanctioned is 62, which are thus distributed over seven of the eight districts comprised in the Ráwalpindi circle :-

Pesháwar 6, Kohát 1, Hazára 4, Ráwalpindi 15, Jhelum 11, Shahpur 8, Gujrát 12, and Inspector's 5.

The 8th district, Siálkot, sends its candidates for teacherships to the Lahore Normal School for training.

The number admitted to the Ráwalpindi Normal School on Normal School the 1st of May 1894, the beginning of the present session, was Memorial. 62, of whom 24 were Hindús, 31 Muhammadans and 7 Sikhs. The young men all live in a boarding-house which is built on the school premises, and is in charge of a Superintendent who also lives in the building. The boarding-house is further provided with medical attendance.

The teaching staff consists of a Headmaster, a Mathe-matical Master, a Maulvi, and a teacher of native accounts. The course of training extends over one year, and the students are prepared either for teacherships in ordinary Primary Schools, or for teacherships in Zamíndári Schools. The scholars of the Zamíndári class have to pass in Pashtu. As stated in speaking of schools for general education, a practising school is attached to the Normal School, where, under the eye of trained teachers, the students belonging to the latter institution practise themselves in methods of teaching. The following tabular statement shows the number on the rolls, results of examinations and expenditure for five years, including stipends paid to students :-

			scholars at the school year.	attendance.	 Junior (	AT: Certificate		IXAMIN- iri Corti- mination,
Y	EAB.	 Expenditure.	Number of sch close of the sch	Average daily at	Number of can- didates.	Number of passes.	Number of can- didates.	Number of passes.
1889-90 1890-91 1891-92 1892-93 1893-94	•••• ••• •••	   7,500 7,474 7,127 6,874 7,385	57 62 49 45 38	59 53 53 44 51	42 57 41 36 25	17 22 29 13 20	10 19 11 7 15	8 10 9 6 9

Chapter V, A. Administration and Finance.

Normal School.

229

### 230 CHAP. V.—ADMINISTRATION AND FINANCE.

Chapter V, A. Administration and Finance-European dayschools.

A. The Ráwalpindi European day-schools were established on ion 1st March 1883, and are managed by a committee consisting partly of *ex-officio* members elected by the Punjab Government, day. and partly of elected members. The Local Government gives a monthly grant of Rs. 250. But the amount of this grant depends on the

For one child of a f	amily	•••	Rs.	5 pe	r mensem.
"two children	**	•••		8	
, three		•••	**	10	**
" each other child		•••		1	**

regular attendance of pupils. A statement of the fees is shown in the margin. Children rates. In consider-

in the Infant School pay half the above rates. In consideration of a monthly grant of Rs. 100 per mensem from the Punjab Northern State Railway, the children of railway employés are received at considerably reduced rates. Both in the boys' and girls' schools the highest class at present is the Upper Primary fourth. Boys will, however, be trained for the University Entrance Examination. The average number of children was 50 (25 in each school), but this number has not been maintained during the last year. The present buildings contained no accommodation for boarders. The staff consists of a headmaster, assistant master, head mistress, and assistant mistress.

St. Deny's School.

The St. Deny's School at Murree was founded in 1882 by the Bishop of Lahore, to meet the want of a school whose fees should be low enough to enable parents with small means to give their daughters a good English education, with accomplishments, as extras, if required. The management of the school was undertaken by the community of St. Deny's, Warminster, England, who are members of the English Church. Two sisters arrived in Murree accordingly in February 1882, and the school was opened on 1st March of the same year in a rented house; but the accommodation being insufficient, a second house was rented. The number of boarders the first year was 25, and of day scholars 8. The children received are both Europeans and Eurasians, whose parents are clerks, soldiers, &c. There are now in the school nine children whose fathers are respectively a Chaplain, Doctors, Executive and Assistant Engineers. The education given comprises the ordinary English subjects, with the addition of Music, French, German, and Drawing. The pupils have as yet passed no public examination. In 1883 the school was moved into a much larger house in a very healthy situation, and in March of that year the school opened with 32 boarders; the number of day scholars has increased to 18, and there is literally no space for more. The staff consists of two or three sisters, an assistant teacher and a music mistress. Another sister is expected from England in October.

In addition to the above there are two other Unaided Educational Institutions at Ráwalpindi, the Deny's High School ł

#### CHAP. V.-ADMINISTRATION AND FINANCE.

in the Cantonments and the Honorable Bedi Khem Singh's Industrial School in the city. The parent of the Deny's High School was the cantonment training academy of Ráwalpindi, which after languishing for several years collapsed about the middle of last year, *i.e.*, 1893. It was revived towards the close of that year under its old name, which was immediately afterwards changed to its present designation in honor of Major Denys, the late popular Cantonment Magistrate of Ráwalpindi, now transferrad to Pesháwar. It is supported entirely from subscriptions and fees. Bedi Khem Singh's Industrial School was established on the 19th February 1894, and on the 23rd May 1894, a Primary Department for instruction in reading and writing was added to it. It is maintained entirely at the cost of the Bedi. The arts taught in the Industrial section are—photography, tailoring, carpentry, smithing and drawing.

As these schools were started after the close of the last school year of the Ráwalpindi district ending on the 30th November 1893, they are not included in Table No. XXXVII.

Table No. XXXVIII gives separate figures for the last 17 years for each of the dispensaries of the district. Besides the Civil Surgeon at Ráwalpindi who holds general charge of the district there is also a Civil Surgeon at Murree.

Native Assistant Surgeons have charge of the Civil Hospital at Ráwalpindi and Pindigheb and Hazro dispensaries.

The Jail, Police Hospitals, and the dispensaries at Attock, Hasan Abdál, Kahuta, Fatehjang, Gujar Khan and Ráwalpindi city branch are all under charge of Hospital Assistants.

The Railway Hospital, Ráwalpindi, is in charge of an European (retired) senior Apothecary.

There are also three more Hospital Assistants in the district: (1) one is in charge of the Kabuli refugees at Káwalpindi, (2) one at Kurrang Railway Gradient Work Dispensary, and (3) a travelling Hospital Assistant who runs between Missa Keswál, Khairabad and Khushálgarh to take care of the North-Western Railway establishment on the lines.

These are all subject to the general control of the Civil Surgeon, Ráwalpindi.

The Murree Dispensary is in charge of a Hospital Assistant and under the superintendence of the local Civil Surgeon. The Ráwalpindi Civil Hospital was first opened as a dispensary in 1853 in one of the rooms of the old fort used as a jail in the city, and about the time of the mutiny, the institution was removed to the present site, and in 1880 it was raised to the standard of a Civil Hospital. The hospital is situated towards the south-

Chapter V, A. Administration and Finance.

231

Medical.

### 232 CHAP. V.—ADMINISTRATION AND FINANCE.

Chapter V, A. Administration and Finance. Medical. western corner of the city on the main road leading from the cantonments to the city and railway workshops. The buildings consist of a central main block containing the dispensary, dressing-room, the Civil Surgeon's office, consulting, operation, and medical store rooms and two wards, one for eye cases and the other for European patients, a block of separate wards for surgical cases towards the south, and an ornamental new building called Jubilee Ward, having accommodation for 24 inpatients, and a female dispensary and wards situated towards the northern side of the compound, and a ward for diarrhœa cases towards the south of the Jubilee Ward and establishment quarters towards the northern side of the dispensary.

All the buildings are made of pakka masonry.

Great improvements have been made from time to time to remedy the defects in original buildings, and consequently the hospital is at present one of the best hospitals in the Province.

There is a large garden in the compound and a few standposts which were erected in 1890 and the water is supplied from the Ráwalpindi Victoria Water-Works.

A large number of serious cases, requiring operations such as cataracts, stone in the bladder, came to the hospital from great distances.

In 1892, 389 major operations, in 1893, 584, and in 1894, 775 were performed and the surgical work here is daily increasing. The increase is due to large number of patients operated on for eye diseases. The Civil Surgeon daily attends the hospital and operates upon the cases who desire particularly to be done so by him. On an average about 50 to 60 in-patients are treated in the hospital daily, and the greater number of these are fed and clothed at the expense of the institution. The institution is popular and the out-door attendance large, say, 250 per diem. European and Eurasian patients are also occasionally admitted as in-door patients. Provision is made for 64 male and 16 female patients.

The hospital is managed by a native Assistant Surgeon under the directions of the Civil Surgeon, and the subordinate establishment consists of 1 male Hospital Assistant, 1 female Hospital Assistant, 2 male compounders, 1 female compounder, 2 male dressers, 1 female dresser, 1 matron and menials. The cost of establishment is Rs. 447 per month. The hospital is entirely maintained from the Municipal Funds.

The city branch dispensary was opened in April 1893 in the centre of the city in an ordinary shop which is not suited for the purpose, and the necessity of building a suitable dispensary has been agreed to by the municipality and only delay is caused from want of funds.

#### CHAP. V.-ADMINISTRATION AND FINANCE.

Formerly there used to be a separate Civil Surgeon at Attock, but the post has now been reduced and an Assistant Surgeon appointed in his place, and as Attock is being gradually deserted by its inhabitants, because the bridge across the Indus is now open and travellers do not have to wait at Attock before being ferried across the river, the post of the Assistant Surgeon has also been transferred to Hazro, a town next in importance to Ráwalpindi. The Pindigheb dispensary has also been put in charge of an Assistant Surgeon since 1892, it being far away from head-quarters. A good deal of medical and surgical work is now being performed there. A dispensary at Makhad, where Central Asian traders resort, is much needed, but as the Mári-Attock Railway is to pass through the place, it is to be hoped that a dispensary may be opened towards which the railway will subscribe.

The Leper Asylum, Ráwalpindi, is situated about a mile east of the city. It contains 2 new pakka barracks sufficient to accommodate 8 families or 16 lepers in each and 4 old barracks with accommodation for 8 lepers each, so that altogether 64 lepers can be admitted. There were 50 inmates on the 31st December 1894. The establishment consists of 1 dresser, 1 chaukidár, 1 cook, 1 kahár, 1 dhái, 1 sweeper and 1 bhishti; medical aid is rendered and the establishment supervised by the Assitant Surgeon in charge of the Civil Hospital.

The total cost of maintaining the asylum in 1894 was Rs. 2,402, of which Rs. 1,229 was paid from the District Fund and Rs. 1,173 from the Ráwalpindi Municipal Funds.

There are about 150 hakims or native medical practitioners in the district, distributed thus over the various tahsils; the largest number being in Fatehjang.

${f R}$ áwalpindi	•••	•••	•••	•••	•••	<b>2</b> 0
Attock	•••	•••	•••	•••	•••	15
Kahuta	•••	•••	•••	•••	•••	14
Murree	•••	•••	•••	•••	•••	5
Pindigheb	•••	•••	•••	•••	•••	19
Gujar Khan	•••	•••		•••	•••	34
Fatehjang	•••		•••	•••	•••	43
		]	Fotal	•••	•••	150

Chapter V, A.

233

Administration and Finance. Medical.

Pay per month.

#### 234 CHAP. V.-ADMINISTRATION AND FINANCE.

There are none of them of any repute, and many of them Chapter V. A. are entirely ignorant. The number of hakims paid from District Administration and Municipal Funds is as follows :--and Finance.

Name of tahsil. Number of hakims.

Medical.

Rs. 31 Paid by Municipal Committee. Ráwalpindi ... 1 10 Paid by District Board. 1 Gujar Khan ... 1 10 Ditto. Pindigheb 1 10 Ditto. ... Kahuta 1 7 Ditto. ....

These are included in the figures given above.

Ecclosiastical

A Church of England Chaplain is posted at Ráwalpindi, his work lying among the troops of the garrison and the large civil population of the station. The Garrison (Christ) Church, built in 1854, and restored in 1879, contains 730 sittings, and is lighted with gas. In the winter of 1856-87, owing to the large number of troops in garrison, the work was so heavy that a Presbyterian Chaplain was appointed for Rawalpindi in addition to the regular Chaplain. The present Roman Catholic Church was completed in 1550: the cll one is now used as a Convent School. During the cold weather, a Presbyterian Chaplain is stationed at Ráwalpindi, and helds divine service in the garrison prayer-room. About two miles from cantonments, a Church of England church has been built for the use of the Railway officers and employés. From November to April a second Government Chaplain is stationed at West Ridge and ministers to the large garrison there and to the Railway population. An American Presbyterian Missionary carries on the work of evangelization; and connected with the Mission is a small but handsome church in the city. At Murree there are three churches-Church of England, Presbyterian and Roman Catholic. The Government Chaplain has also spiritual charge during the summer months of camps Gharial and Cliffden. At the latter place he is assisted by the Principal of the Lawrence Asylum. The camps at Kuldannah and Thoba are visited by a Chaplain posted for the season to the Gullies. At the Lawrence Asylum a chapel, capable of seating 300 persons, has been erected. The cantonments at Attock and Campbellour are visited each six times a year by the Chaplain of Nowshera. At the former station there is a prettily situated little church with 150 sittings.

### SECTION B.-LAND AND LAND REVENUE.

Fiscal history.

The celebrated record, known as the "Avin-i-Akbari," throws but little light on the state of the tract at that time. The whole Sind-Ságar Doáb, extending from the Hazára mountain to Mithankot, formed one Sarkar, part of the Subah, or Province of Lahore, and contained 42 mahals, a measured area of 1,409,979 bighás, or 704,989 acres, and paid a revenue of

### CHAP. V.-ADMINISTRATION AND FINANCE.

5,19,12,201 dams, or Rs. 12,97,805. The mahals or parganás Chapter V, A. which can be identified as belonging, in whole or in part, to Land and Land Revenue.

Fiscal history.

235

	Mahals or Parganás.	Dams.	Rupees.
 1.	Attock Banaras, probably comprising Chhaohh and the upper part of Khattar	32,02,216	or <b>8</b> 0,055
2.	Awán, probably including Talagang and part of Shahpur	4,15,970	,, 10,399
3.	Niláb, probably the rest of Khatar, and territory Trans-Indus (Khattaks, &c.)	4,81,305	,, 12,032
4.	Phurwála, including parts of Ráwalpindi, Kahuta and Gujar Khan	51,58,109	,, 1,28,952
5.	Dangalli, including Kahúta, part of Gujar Khan, and part of Jhelum	83,01,201	,, 82,530
6.	Akbarabad Terkhery (Takhtpari), probably including parts of Ráwalpindi, Fatehjang, and Gujar Khan.	54,91,738	<b>,, 1,37,2</b> 98
7.	Fatehpur Kalauri (doubtful ; if correct, then Kalauri is a corruption of Báorah, Fatahpur Báorah was the Gakhar name of Ráwalpindi)	42,63,831	,, 1,07,032
		2,2 <b>3</b> ,14,370	, 5,58,292

The total revenue was, therefore, Rs. 5,58,293, of which Rs. 1,02,486 was paid by the western, and Rs. 4,55,807 by the eastern portion of the district. Considerable allowance must be made, however, as the limits of the fiscal jurisdictions are altogether unknown. It would not be safe to admit more than from three and a half to four lakhs as the revenue of the district at that period. In the "Ayin-i-Akbari" there is no account of any tribes inhabiting the district; the Gakhars are only once alluded to as bordering on the sark ir of Pakhli, which contained the whole of Hazára. The notice of the subah of Lahore is more meagre than that of almost any other Province.

The Gakhars exercised sway between the Jhelum river east and the Márgalla Pass north, to the Khairi-Múrat west, and part during Gakhar of the Jhelum district south. No trace of them appears further rule. west. Their power appears to have been derived from Sultán Mahmúd Gaznavi the Great, to have commenced in about A.D. 995, and to have lasted until the advent of the Sigh power in

Fiscal history

. . !


12.8



### 236 CHAP. V.—ADMINISTRATION AND FINANCE.

Chapter V, B. A.D. 1770. During their rule, the eastern portion of the district

Land and Land Revenue. Fiscal history during Gakhar rule.



was divided into three parganás-namely, Dangalli, Phurwála, and Ráwalpindi, subdivided into tappás, mainly corresponding with the ilákás of the Sikh period. These, with some slight modifications, were adopted as the basis of subdivision for the regular settlement. In the margin are shown the Gakbar ilákós and their present designa-tion. The rule of the Gakhars extended over the present subdivisions

of Ráwalpindi (excepting Phulgírun and Kirpa Cherah), Gujar Khan, Kahuta (excepting hill tracts of Jasgám and Narai), and *ilúkás* Fatehjang, Sohán and Asgám. It did not extend to Chhachh, Khattar, and Pindigheb. The Gakhars realized rent by appraisement of the standing crop, called zabt kankut ; it took place on each field, the rate was fixed each season according to the value of the standing crop and the price current of the season, as fixed by the heads of trades. They realized either in cash or grain, according to mutual agreement. Their rates do not appear to have been oppressive, and were less than those of the Sikhs; unfortunatley but few records are now existing. Besides the revenue obtained from the crop, the Gakhars took the following dues from khillsa villages :-Five rupees per village in lieu of fodder; a tax of one rupee per milch buffalo; four annas per cow, and three pie per goat, &c., per aunum. This tax was called súwan bandi, being on account of ghi or butter. They also realized from the artizaus from eight annas to one rupee per annum as mutarrafa, now known as kamiána, hab-bua or door tax, and one rupes per season from each village to pay the daftari Kánúngo or record-keeper. From jújír villages they received a nazirana or quit rent, or seigniorage of ten rupees each season or twenty rupees per annum. They realized no revenue from the hill portion of the tract. If they had occasion to visit it on a shooting expedition, they received a present of a hawk or a male. No reliable accounts of the state of the district, or demand, or realization of rents during Gakhar rule is obtainable in regard to the western portion of the district. Everything regarding that tract is shrouded in complete darkness.

Fiscal history of In A.D. 1770 the Sikhs had obtained complete mastery tabal Ráwalpindi over the Gakhars. In the parganás of Fatehpur Báorah of during Sikh rule. the Gakhars (probably the Fatehpur Kalauri of Akbar's

### CHAP. V.-ADMINISTRATION AND FINANCE.

237

Institutes) the Ráwalpindi of Sikh and British Administration, and Akbarabad (the Akbarabad Terkheri of "Ayín i-Akbari," evidently a corruption or mispronunciation of the Takhtpari of the present day), comprising together 669 villages, Sirdár Milka Singh granted the most notable tribes 192 villages in tahéil Báwalpindi jágírs subject only to a fixed but very trifling tribute, and during Sikh rule. called these estates mushakhsa, in contradistinction to the vil-

	Jágírs.				Num ber of villag- es.
Gakkhars of	Sayadpur	•			22
Do.	Aujri				2
Do.	Shekhpur	•			2 3 7
Do.	Ráwalpin	di	•••		7
Do.	Malikpur				1
Do.	Mandla a	nd	Chuneri	of	1.
Ň	the hill	s of	Murree a	and	
	Phulgir	an			10
Runiál Pothiál <b>]</b> T	umair	•••		•••	2
Golerás				•.•	22
Janjuás of l	Runiál				6
Do. 1	Dhaniál		•••	· · ·	l 18
Sayads	Shalditt <b>a</b>	•••	<i></i>	•••	2
	Tot	tal			192

lages kept under direct managemet, which he styled khálsa. These names became important in the adjudication of the rights of these tribes, and their origin is therefore noted. The marginal table shows the way in which the júgírs were distributed. In the remaining 467 khálsa villages, the Sikhs for a long time pursued the system in vogue with the Gakhars, enhancing rates as their power increased. But in A.D. 1830 Mahárája

Ranjít Singh, hearing of the grievous exactions of his officials, and of the unsatisfactory state of affairs, sent General Ventura to assess a portion of the district. His assessments affected the *ilakús* of Ráwalpindi, Takhtpari, Banda, Kuri, Mughal, Sayadpur, Asgám and Sohán. They were fair and even light, but following on a period of much depression and overtaxation it was with difficulty they were realized. Still the people hold his memory in respect. Unfortunately the agents who had to carry out these fiscal measures were rapacious and exacting, and gave the lessees no chance.

Warned at last of increasing disaffection, Mahárája Ranjít Singh summoned the heads of tribes and villages to Lahore, treated them with hospitality and distinction, fixed comparatively light assessments, and sent them back to their homes, assured that what they had suffered was not at his hands, but was the work of his officials. He conferred on them a still greater benefit than even the light assessments, for he sent to realize them Bhái Dul Singh, a man of known integrity of character and amiable temper, whose name will long be remembered as a just and faithful steward. Dul Singh administered these *ilákás* for two years, and was succeeded in A.D. 1840 by Diwán Kishankor of Siálkot, whose incumbency lasted until 1846. He raised the revenue and overtaxed the people. The land was visited during his rule by swarms of locusts so vast as almost to cause a depopulation of the country.

# 238

Chapter B, A. Land and Land

tahail duringSikh rule.

They remained three seasons, namely from Kharif Sambat 1900 = 1.0, 1843 to Sambat 1901 = 1.0, 1844. This Revenue. calamity is known by the name Makrimár throughout the Fiscal history of district. Nevertheless the Government Agent showed no con-Báwalpindi sideration, and although the zamíndárs had no crops, he realized the revenue to the last farthing. Chiefly from this period dates the indebtedness of the proprietors to the trading class, which has reaped a rich harvest from their misfortunes; and to this time principally must be referred that complication in the tenures and transfer of proprietary rights to the cultivating class, which have entailed so much hardship on the proprietary body, and loaded our Courts with so large an amount of litigation. Unable to realize the demand even under these circumstances, the Government Agent often introduced cultivators of his own, gave them a fixed terminable lease and virtually admitted them to a title to the proprietorship of the holding. In short, the cultivating class had to put its shoulder to the wheel, and help the proprietor out of his difficulties, or the latter would have been entirely dispossessed. Diwán Kishankor was succeeded by the same Bhai Dul Singh who had preceded him; he again reduced the demand to something more resembling the figure at which it stood before Kishankor's incumbency.

CHAP. V.-ADMINISTRATION AND FINANCE.

The Ráwalpindi tahsíl was composed of 13 ilikús or fiscal subdivisions. These subdivisions though older than Sikh times were utilized by them for the distribution of revenue, and Colonel Cracroft also accepted them as assessment circles. A tabular statement compiled from the darbar papers, and other sources, of the Sikh assessment of 12 of these *ilabis* and of three belonging to other tahsils, is here subjoined. They are so grouped because of the identity of their circumstances during Sikh rule.

Name of tabsil.		Name of	l iláka	<b>b.</b>		nd Jama of s Sila Kariir	
					Dal Sinzh from 1833 to 1839.	Kishankor from 1840 to 1846.	Dul Singh, 1847.
					Rs.	Rs.	E.3.
<b>Ráwa</b> lpindi		Arrah		•••	16.525	17.154	15.503
•		1		( 1st	12.111	16.522	11,760
Do.	•••	Dunds	•••	22nd	3,647	4.033	4.146
Do.	•••	Takhtpari	•••	( let 2nd	11.395 9.894	13.19 <b>5</b> 12,58 <b>7</b>	12.027    11.297
Do.		Ráwalpindi			33,204	39,205	33.303
Do.		Saysdpur			14.231	15.235	15.426
Do.		Sangjani			24.852	24.483	20 414
Do.		<b>K</b> uri		{ 1st } 2nd	19.387 6.639	20,709 6,798	$  18,882 \\ -6.603$
Do.		Kharora		•	13,514	14.421	13.2W
Do.		Maghal			10,626	11,441	11.637
Fatehjang		Asgam			24.524	30.289	27.074
Do.		Sonan			46,148	48.296	46,979
Gujar Khan		D	•••		43,332	50,598	48,673

l

#### CHAP. V.-ADMINISTRATION AND FINANCE.

The only remaining iláka of tahsíl Ráwalpindi not accounted for in the group to which the foregoing sketch refers, is Phulgírán, a tract of which a portion was for several reasons transferred from tahsil Murree to Rawalpindi. Its fiscal history is that of Murree. The ilákás of Asgám and Sohán now belong tahsíl Báwalpindi to tahsil Fatchjang, while Devi has been incorporated with during Sikh rale. Gujar Khan.

Before Sikh rule that part of the district now known as tahsil Fiscal history of Murree, and also a portion of Kahuta were altogether inde-tabeil Murree during pendent, acknowledging the supremacy of the Gakhars and Sikh rule. through them of the Mughal Emperors, only by occasional presents of hawks or mules. This tahsíl was formerly composed of ilákás Phulgírán, Dewal, Charhan, Kotli and Karor. It was not till the renowned Hari Singh's second campaign that these mountaineers were forced to submit to the Sikh power. Milka Singh had indeed granted a jágír to the Ghakars of Mandla and Chaneri of 107 hill villages, but the hill men scarcely acknowledged them, and the grant was more nominal than real.

Hari Singh built forts at different places, of which the principal were Kotli and Karor. He resumed the jágirs, and from that time to annexation the people of these hills were made to feel the yoke of a stern tyranny exercised by the grasping Mahárájá Guláb Singh of Kashmír, to whom this territory and that lower down the Jhelum river, forming the tahsil of Kahuta and part of Gujar Khan, were assigned in jagirs, probably about the year 1831 A.D. It is said that whenever the zamindárs were recusant he used to let loose the Dográs among them, and rewarded the latter by a poll rate for hillmen of at first one rupee, then eight annas, and finally four annas, and that he thus decimated the population. Other tales are told of his cruelty in these and other ilákús, which, if true only in part, would class him with the Neros and Calígulas of the human race. A general door tax he levied was so unpopular that the people rebelled and were visited with severe retribution. He also played one tribe against the other, Sirdár Zabardast Khan Satti, of Narar, and Mazulla Khan, father of Syda Khan, of Bamartrar, were for some time his employés. Their families are still in the enjoyment of jágíre. No trustworthy statistics have been obtained of any of the ilákás composing this tahsil relating to periods antecedent to British rule, with the exception of Phulgírán, of which the Sikh jama from  $\triangle D$ . 1840 to 1846 appears to have been Rs. 7,749. It was reduced in 1847 by the Regency Administration to Rs. 6,022.

The tahsil of Kahuta is composed of five fiscal divisions or ilákás-namely, Jasgám, Núrai, Kahru, Kahuta and Kallar. tahsúl Kahuta dur-The fiscal history of Jasgam and Núrai during Sikh rule is ing Sikh rule. precisely similar to that of the Murree tahsil. For some years the collections were made by a man locally celebrated for his . . . . sagacity, Nasru Khan of the Narar branch of Sattis, who died

Chapter V. B.

239 ·

#### Land and Land Revenue.

Fiscal history of

Fiscal history of

Joogle Digitized by

1 10

## 240

### CHAP. V.-ADMINISTRATION AND FINANCE.

Land and Land Revenue. Fiscal history tahail Kahuta

ing Sikh rule.

**Chapter V, B.**) at a very advanced age. Cash assessments are said to have been made in 1840, and to have lasted until 1846, but no reliable details have been obtained. These *ilákás* appear to have of been given in júgír to Mahárája Guláb Singh in A.D. 1831. dur- The assessments of ilakas Kahru and Kahuta, which also formed part of Mahárája Guláb Singh's jágír, have been obtained from various sources. The fiscal history of these subdivisions is the same as that of the foregoing ilikis. The assessments from 1840 to 1846 were :--- Iláka Kahru, Rs. 21,036; Kahuta, Rs. 12,234.

· The iláka of Kallar was managed by different kárdárs from A.D. 1804 to 1832 under the direct orders of Mahárája Ranjít Singh, and the rent was taken by appraisement of crop. In 1833 cash assessments were introduced. Details are only forthcoming since 1838. The  $il\dot{a}ka$  passed into the hands of Mahárája Guláb Singh in 1843, and was managed on the same principles as the other portions of his j i g i r, the only difference being that the ilaka was in the plains and could not offer the same resistance to the Mahárája as the ilákús in the hills. The

lláka.	From 1838	From 1843	From 1845	Regenc <b>y</b> ,
	to 1542.	to 1844.	to 1846.	1547.
Kallar	35,018	62,459	55,452	45,993

statement in the margin shows the assessment statistics collected through various sources.

The Gujar Khan tahsíl contains the ilákús of Nuráli, Bewal, Fiscal history of The Gujar Khan tansh contains the same as that of Kallar. former, Nuráli and Bewal, is the same as that of Kallar. Details of the assessments have been collected from the year

Ilåka.			From 1845 to 1846.	1817.
Nuráli	42,510	46,855	62,065	44,462
Dewal	30,707	30,707	34,157	33,956

1838, and are shown in the margin. The circumstances and details of former assessments of iláka Devi, formerly part

of the Ráwalpindi jurisdiction, have been shown in the notice and tabular statement of that tahsil. The two remaining ilákás of this tahsíl, Guliána and Sukho, formed part of the jágír of the different members of the Atáriwála family, of whom it is suf-

	Iláka.		1838.	1639-40.	1841-47
Guliána		 	41,897	63,217	60,227
	Iláká.		From 1838 to 1845.	1846.	1847.

:1

ficient to name Sirdár Chattar Singh. Prior to 1833 in the former, and 1838 in the latter, the collections were by appraisements of crop. Since then by cash leases. The particulars of the latter are given in the margin.

The tahsil of Attock is composed of five fiscal subdivisions, Fiscal history of and tahsils Attock during namely, Haveli, Sarkáni, Nalla, Sarwála and Haro. No Fatebjang Bikh rule

#### Rawalpindi District.]

#### CHAP. V.-ADMINISTRATION AND FINANCE.

241

fiscal history of these ilakás has been obtained prior to A.D. 1813. From this date to A.D. 1832, the Sikhs collected the rents by appraisement of crop. In A.D. 1833 Bhái Mahu Singh Land and Land was appointed kardar, and assessed the whole of Khattar containing the three last of the five ilikis above named. He tahsils Attock resumed the chahárams of the Tarkhelis, inhabiting the moun-Fatchjang tain of Gandgar, and thus gave the final stroke to their entire Sikh rule. dispossession from the ilika of Haro. He kept on better terms with the Khattars, and allowed them a chaháram out of the revenue. His assessment was succeeded by that of Misar Rám Kishen, which lasted until 1841. Diwán Sukh Ráj again assessed in 1842, and his leases lasted until 1846, and lastly Bhái Mahu Singh again returned and gave fresh leases in the year of the Regency.

The fiscal history of the ilákás of Haveli and Sarkáni, composing the celebrated and fertile valley of Chhachh, inhabited by Patháns who located themselves there, driving out the Dilázáks, during some of the inroads of the Pathán invaders, is pretty well known since A.D. 1813, when the Sikh power was fully established. Leased at first for about seven years to Chaudhri Mazulla of Músa Kudlati, who collected the rents by appraisement of musa Rudial, who conceted the relats by appraises managed by successive kárdárs passing through the hands of the well-known Shekh Imám-ul-dín. They all collected by appraisement of the crop, until A.r. 1835 when Bhái Surjan Singh and Báki Rái were appointed kárdárs. They fixed moderate assessments, which remained in force for eight years. They were succeeded by Diwán Sukh Ráj who revised the assessments. These lasted until A.D. 1846, and in 1847

Iláka.	1838-42.	1813-11.	1817.
Haveli	27,319	27,658	38,686
Chhachh { Haveli Sarkáni	41,245	44,836	53,09 <b>7</b>

the Regency assessments were given out by Mr. Vans Agnew and Bhái Surjan Singh. A synopsis of these assessments is shown in the margin.

The great peculiarity in the fiscal history of the whole of this tract, including Chhachh and Khattar, is that during this period but few proprietors took up the leases, whole tracts containing many villages were leased to contractors. Thus at one time, Dewa Shah, a wealthy trader, took the lease of a large portion of Chhachh. He was in 1864 an old man, quite ruined and reduced to the humblest circumstances. The Sikh assessments of *ilúkús* Nalla, Sarwála and Haro, which for

Tahsíl.	Iláká.	1838-39.	1849-11.	18 42-46.	1847.
Attock }	Haro { 18t	$19,532 \\ 10,257 \\ 13,030 \\ 17,709 \\ 14,625 \\ 15,063 \\ 15,063 \\ 10,055 \\ 10,055 \\ 1$	18,592	14,451	17,855
Do. }	2nd		18,665	17,334	16,096
Do	Sarwála		13,000	12,622	11,185
Do	Natha		17,710	17,140	16,810
Fatehjang	Do,		14,608	13,302	12,969
Do	Fatehjang		15,565	15,120	14,034

convenie n c e of assessment has been divided into two classes, are indicated in the margin.

Chapter V, B.

Fiscal history of and during

Digitized by Google

1

1

242

#### CHAP. V.-ADMINISTRATION AND FINANCE.

The tahsil of Fatehjang is composed of the ilákás of Nalla

Chapter  $\nabla$ , B. (part of the old Sikh iláká, of which a portion has been incor-

Land and Land

porated with tahsil Attock), Fatehjang, Asgám, Sohan, and Revenue. Fiscal history of Kot. The ilakús of Asgám and Sohán have been described in tahsils Attock and the account of tahsil Ráwalpindi. That of Kot will follow in Fatehjang Sikh rule.

Fiscal history of tabsíl during Sikh rule.

during the historical sketch of Pindigheb. history of Sil, Khunda, Jandál and Makhad. The Sikhs were longer in taking the management of this comparatively unprofitable tract, y inhabited by the hardiest races the district contains, than any other portion of it. They at first farmed the three first ilákás, together with other tracts of the Jhelum district, for the annual sum of Rs. 6,900 to an ancestor of the Malliks of Pindigheb, Mallik Amánat, who collected the rent by appraisement of the crop. He was followed in ilika Sil by his son Mallik Nawáb, and in ilókás Kot and Khunda by Rái Jalál, ancestor of Sirdár Fatah Khan Gheba, of Kot, who also collected the rents by appraisement of the crop. Mallik Nawáb rebelled and died in exile, and enhanced leases were given to Mallik Ghulám Muhammad, grandfather of the present Malliks of Pindigheb, Aulia Khan and Fateh Khan, and to Rái Muhammad Khan, father of Sirdár Fateh Khan, Gheba. They also appraised the crop. An interval of two years intervened when Jodh Singh, Kárdár, collected by appraisement and the revenue was then farmed by Mahárája Ranjít Singh to Sirdár Dhauna Singh Malwái, who, utterly unable to cope with these sturdy zamindárs, sublet the lease again to Mallik Ghulám Muhammad and Rái Muhammad Khan. But the Mallik and the Rái failing to fulfil their contract were summoned to Lahore. Some altercation ensued as they where leaving the Mahárája's darbár, during which Rái Muhammad Khan cut down Mallik Ghulám Muhammad and fled. His offence was condoned and a fine imposed. In A. D. 1833, these ilákás were given to Sirdár Attar Singh Kálawála. He collected with difficulty by appraisement of crop. In 1834, his agent, Sultán, was killed by the Khunda Ghebás. Cash assessments were fixed in supersession of the appraisement system, which was not found to answer; but these did not fare much better. The ilákás were then given to Kaur Nau Nihál Singh, grandson of Ranjit Singh. The rates at which his agents collected are said to have been very heavy, and realized with difficulty.

The tract was again given to Sirdár Attar Singh Kálawala, who this time was determined to get rid of one of the most troublesome of the subjects of the Mahárája. He invited Rái Muhammad Khan, loaded him with presents and honors, and immediately left for Pesháwar. On his return six months after, he invited the Rái to the Fort of Pag, situated about a mile from his hereditary seat, Kot. With the recollection of his former reception fresh in his memory, Rái Muhammad Khan would not listen to the advice of his retainers and friends to take an escort, but went to the Sirdár with only a couple of

#### Rawalpindi District. 7

#### CHAP. V.-ADMINISTRATION AND FINANCE.

followers. Scarcely had he set foot inside the fort, when he was attacked by Budha Khán Mallál and others, and cut down. Sirdár Fateh Khan, his son, lived to avenge this treacherous murder by the wholesale slaughter of Budha Khan's family, leaving only the latter and a young nephew, tahsil who are still alive, and are, as may be supposed, the bitter during Sikh rule. enemies of the Sirdár. In 1845 the *ilákás* were given in farm to Mallik Fateh Khan, Tiwána, of Shahpur. He managed them for one year, partly on the appraisement system and partly on cash leases. In 1840 Misar Amín Chand appraised the spring, and Diwán Rájrúp the autumn crop, and in 1847 the revenue was collected in cash.

The fiscal arrangements of this tabsil were involved in inextricable confusion, the collection of the revenue was generally a skrimmage, and therefore it is almost useless to found an argument on cash leases which were never acted on. Still, as the information has, as far as possible, been collected, it is given below quantum valeat.

Tahsíl.		Ilák <b>s</b> .		Iláka.		1839-41.	1842-44.	1845.	1846-47.
Fatchjang		Kot		•••	20,168	20,179	20,167	19,890	19,859
Pindigheb	•••	Síl				•••	45,012	45,774	40,594
Do.		Khu	nda	•••			5,337	3,883	4,780

The distinctive feature of ilúkás Pindigheb and Fatehjang is their chaháram tenures. Whether the Sikhs collected by appraisement of crop or by fixed leases (which it has been seen were seldom if ever acted up to), they deducted a chaháram or fourth part of the receipts in favor of the proprietors. The families who enjoyed this proprietary profit were the Johdrás of Síl, the Ghebás of Bálagheb, the Mughals of Khor, and a Pathán chief of Makhad, and also some Khattars in Khattar.

The iláka of Jandál, though for geographical reasons it now forms part of tahsil Pindigheb, used formerly to be in the Sikh subdivision called Khattar; it is inhabited by Khattars. Its fiscal history is, therefore, much the same as that of the other ilákás of Khattar; namely, Sarwála, Nalla, Harro, and Fateh-jang. Bhái Mahu Singh framed the first assessments, but it is very uncertain how far they were acted on. The only difference is that it was held in júgír by Sirdár Nihál Singh, who is said to have collected the rent by appraisement of crop; yet there are leases extant. He was succeeded by Mallik Fateh Khan, Tiwána, in 1845. The Mallik was followed by Diwán Rajrúp. The management is stated to have been by appraisement. In 1847 a cash assessment was attempted, but was not realized in

243

#### Chapter V, B.

Land and Land Revenue.

Fiscal history of Piudigheb

#### 244 CHAP. V.-ADMINISTRATION AND FINANCE.

Chapter V, B. full. It was always a troublesome tract. The collected statistics,

Land and Land Revenue.	Iláka.	Sirdár Mahu Singh.	Fatah Khan Tiwána.	Rájrúp, &c.
Fiscal history of tahsíl Pindigheb during Sikh rule.	Jand <b>6</b> 1	48,070	40,225	44,312

shown in the margin, are under the circum st an ces given with diffidence at what they are worth. *Iláka* Makhad is

situated at the extreme south-western point of the district. As now constituted the *ilúka* contains two parts, five villages, the *jágir* of the Mattu Sirdárs, and seven villages Makhad (proper), inhabited by the Sagri Patháns, of whom Sirdár Ghulám Mumhamad Khan is the chief. The township of Makhad was always held by the Sikhs under direct management. It was considerable trading mart. The remaining villages paid a very light assessment. The general result is as follows :--

Iláka.	Detail of villages.	1842 to 1847.
Makhad Do	Five villages of an old <i>ilaka</i> called Jabbi, being part of the Mattu jágír Makhad proper, seven villages	2,941 2,173

Fiscal history since annexation.

The last of the leases of the Sikh administration, described in the preceding pages—namely, those of the Regency established during the minority of Mahárája Dalíp Singh—lasted until 1848, and were followed by those framed by British officers, partly during the period of Regency, and partly subsequent to the annexation of the Punjab to the British dominions. Those parts of the district now known as tahsíl Murree and the northern portion of tahsíl Kahuta were assessed by Major Abbott, the Deputy Commissioner of Hazára, to which district this tract belonged. The cruelties and exactions of Mahárája Guláb Singh were then fresh in memory, and Major Abbott appeared among the Sattís, Dhúnds, Khetwáls, Gharwáls, and Gakhars, as a deliverer from a cruel bondage. He reduced the assessment in most villages by a third, and, as a natural consequence, pre-disposed the people towards our rule.

Far different was the effect of the assessment on the rest of the district. It was framed by the late General (then Lieutenant) John Nicholson, Assistant to the Board of Regency, and subsequently Deputy Commissioner of this district. He increaseed on the Sikh assessments, and even in some cases on those of Diwán Kishen kor, and others of the most exacting Sikh officials. His jamás were considered very oppressive. He had framed them entirely on the estimates and papers of by-gone Sikh agents, whose collections are now known to have been far beyond the amount the agricultural community could bear in a term of years. Other circumstances concurred to render these leases oppressive. The people were deeply in debt; they had not recovered from the destructive visitation of the locusts;

#### Rawalpindi District. ]

#### CHAP. V.-ADMINISTRATION AND FINANCE.

and far more serious than even these causes, was one which made the load intolerable. An unparalleled fall of prices took place at the period of annexation, for which it is difficult to account. Although large cantonments were formed, and the consumption of grain must have been greater than during Sikh since annexation. rule, yet the amount of grain stored was probably immense, and a certain confidence may have taken possession of the trading classes, tending to make them disgorge their hoards. All these causes combined plunged the agricultural body into great distress. Added to this was the absence of employment, caused by the disbandment and discharge of the Sikh myrmidons, and the want of ready money. It is not surprising that, under these circumstances, a deep spirit of discontent began to show itself among the population of these and other ilúkús. For some time after annexation successive members of the Board of Administration were mobbed, and the whole agricultural population began to agitate seriously for a reduction of assessment. But the signs of the times were not immediately understood. Many old Sikh officials had been retained in office, who represented that it was a clamour raised merely to test the powers of endurance of a new regime, and the stipulated period of lease was allowed to elapse before relief was afforded.

When, therefore, the first summary settlement was made by Mr. Carnac, Deputy Commissioner of the district, it and second sumwas under an outer pressure, which, however disinclined he was mary settlement. at first to yield to clamour, could result in nothing else than large reductions. His revision of 1851 was again remodelled in 1853 on the basis of a measurement (though without a field map), and these assessments lasted, together with those of Major Abbott, renewed in 1854 by Lieutenant Pearse of the Madras Army, and Assistant Commissioner at Murree, until at various times, in different localities, they were superseded by those of the detailed settlement by Colonel Cracroft. In praise of these assessments it is enough to say that, in conjunction with other causes, they raised the district from a state of great depression to one of prosperity unknown before; and that, though it was found necessary still further to reduce the revenue, in order to leave reasonable profits and give hope of its standing the test of fair pressure in unfavourable years and bad seasons, yet Colonel Cracroft's operations did not result, as far as the assessment goes, in much beyond its more equable and uniform adjustment on villages and population, and a reduction on the whole of  $5\frac{1}{2}$  per cent.

The foregoing sketch of the fiscal history of the district previous to the regular settlement, affords all the information it has been found possible to collect. The main fact to be drawn from it bearing on the subject of revision of assessment is the highest revenue ever paid in one year by every village and iláka. As a general rule the Sikh jamús and those of the Regency which followed them in the year preceding the annexation of the Province, were framed with more or less accuracy on

Chapter V. B.

245

#### Land and Land Revenue.

Fiscal history

Mr.Carnac's first

#### 246 CHAP. V.-ADMINISTRATION AND FINANCE.

Chapter V, B. Land and Land Revenue.

the collections made by appraisement of the standing crop. They were not intended to leave any profit to the proprietary body; at the same time it is impossible to say that they did not. Indeed, it is known that in many cases they did, for not only

Mr. Carnac's first were the rates very conflicting but considerations of expediency and second sum often tended to cause a reduction, irrespective of the value of mary settlement. the crop. The general circumstances and statistics of each village, however, ordinarily afforded sufficient data to enable the Settlement Officer to judge with tolerable accuracy whether the profit was large or small: it was generally found to have been the latter; and accordingly it can be safely stated, that compared with this highest revenue, the present assessment leaves a fair profit to the proprietary body. There are, of course, some exceptions to this rule, for instance in the hill tracts of Murree and Kahuta, and in the iláka of Makhad where, for political and other reasons, the revenue was not exacted on the same terms as in the other subdivisions of the district, and the profits are much larger and beyond our calculation. The Sikh profits are much larger and beyond our calculation. jamás must be accepted with caution. Extraordinary pains have been taken to obtain correct information and it is believed with very fair results. Still it is one thing to impose a revenue, and another to realize it. We know nothing of the unrealized balances of these jamás. On the other hand the Sikhs very often took considerably more than the demand they had assessed, to say nothing of fines imposed.

Regular mont.

settle-

In 1860 a regular settlement was begun by Colonel Cracroft who reported on the operations in 1864. Sanction was given to the assessments by the Government of India on 31st October 1866.

The subjoined table shows the highest demand ever realized in the various tabsils compared with the amounts of the summary and regular assessments.-

Tahsíl.	Highest demand, of which accurate record exists, ever paid in one year from 1840 onwards.	Summary settlement de- mand for year preceding the deularation of the de- mand of the regular set- tlement.	Demand assessed at regu- lar settlement.	Increase.	Decrease.	Rate of regular assessment per head of population.
	Rs.	Rs.	Rs.	Rs.	Re.	Rs. s. p.
Ráwalpindi	2,14,619	1,74,890	1,55.319	12	19,691	1 1 8
Murreo	7,932	7,816	7,986	281	111	051
Kahuta	1,25,533	74,860	72,771	868	2,957	126
Gujar Khan	2,83,288	1,90,648	1,75,885		14,763	2 11 4
Attock	1,65,367	1,31,176	1,29,200	608	2,584	1 10 9
Fatchjang	1,34,824	1,19,532	1,11,203	1,235	10,094	180
Pindigheb	1,06,674	71,578	77,301	5,723		1 4 8
Total	10,18,237	7,70,500	7,29,665	8,935	50,200	155

#### Rawalpindi District. ]

#### CHAP. V.-ADMINISTRATION AND FINANCE.

247

The settlement was sanctioned for a period of 10 years from the announcement of the demand. It expired in 1874, the revenue for the whole district was Rs. 7,29,665. It fell on the total area at annas 4-5 per acre, and on the cultivated area at Re. 1-1-7. The net result was a decrease of Rs. 40,835, or 5 ment. per cent. on the last summary settlement.

The above account of the fiscal history of the district is taken entirely, and almost verbatim, from Colonel Cracroft's Settlement Report. Such portions of it as require modification will be specially noticed, but the account is too complete in itself, and it presents too good a picture of the state of the district in times past, not to merit complete reproduction in this place.

The term of settlement expired in 1874, but the re-assessment of the district was not commenced until 1885.

Mr. Steedman was appointed Settlement Officer in Second January 1881, and on his retirement, owing to ill-health, Mr. settlement. Robertson was appointed in April 1884. The new assessments were brought into force from the kharif of 1885.

The results of the revised settlement, compared with those of Colonel Cracroft, may be thus summarised :-

Tahsíls.	Area cultivated at first regular settlement.	Aren cultirated at re- vised settlement.	Increase per cent. on cultivated area.	Jama at last settle- ment.	Incidence of revenue per acre cultivated.	Jama at revised settle- ment.	Incidence of revenue per acre cultivated.	Increase per cent. in jama.
	Acres.	Acres.		Rs.	Rs. a. p.	Rs.	Rs. a. p.	
Ráwalpindi	146,093	221,434		1,55,150		2,14,850	0 15 1	38
Attock	142,655	183,964	29	1,29,050	0146		0 13 11	24
Kahuta	61,015	87,843	41	73,759	134	95,345		29
Murres	12,502		138	8,601	011 0	13,492		
Pindigheb	162,435		63	77,379	077	1,14,593	0 6 11	48
Gujar Khan	155,417	200,770	33	1,76,560	122	2,22,420	1 1 3	26
Fatehjang	139,886	231,691	64	1,11,279	0 12 9	1,56,738	0 10 9	41
Total District	<b>820,0</b> 03	1,225,998	<b>5</b> 0	7,81,778	014 3	9,77,033	0129	34

The increase in the area of cultivation since Colonel Cracroft's assessments were announced was the chief foundation on which the enhancements were based.

Colonel Cracroft's assessments worked excellently. They have, except in a very few instances, been paid without difficulty, and their moderateness and equal distribution contributed greatly to the increase in prosperity experienced by the district since they came into force.

Chapter V, B. Land and Land Revenue. Regular settle-

regular

#### **24**8

#### CHAP. V.-ADMINISTRATION AND FINANCE.

Chapter V. C. The land revenue and cesses are payable in the following instalments :--

Military and Frontier.

Cesses.

alments :				
Kharíf	 •••	•••	•••	15th January.

Rabi ... ... 15th July. These dates are uniform throughout the district, with the

exception of the Murree tahsil and the Pahár circle of tahsil Kahuta where the dates of the instalments are—

Kharíf		•••		 lst December.
Rabi	•••	•••	•••	 lst August.

The cesses imposed at the revised settlement are as follows :--

						Rs.	a.	р.
Local ra	te	•••				8	5	4
Lambard	lári pa	chotra	•••	•••	•••	5	0	0
School			•••		•••	1	0	0
Road						1	0	0
$\mathbf{Post}$	•••		•••	•••	•••	0	8	0

These cesses stand uniform for the whole district, excepting the patwári cess, which varies in the different tabsils as follows:—

In Gujar Khan 🛛	•••	$4\frac{1}{16}$ per cent.
In Ráwalpindi and Fatchjang	•••	5 do.
In all other tabsils	•••	6 <u>1</u> do.

The total amount of these cesses is collected with the instalment of land revenue payable after the kharíf harvest.

#### SECTION C.-MILITARY AND FRONTIER.

Strength of military force.

The following is taken from information courteously supplied by the Assistant Adjutant-General, Ráwalpindi.

The cantonments situated within the bounds of the Ráwalpindi district are :---

#### PERMANENT.

Báwalpindi <sup>-</sup> Cambellpur	•••	•••	•••	 	<u>augus</u> <u>a</u> <u>s</u>
---------------------------------------	-----	-----	-----	------	---

Ráwalpindi is the head-quarters of the General of the District and his Staff.

The Brigade at Ráwalpindi is commanded by a Colonel on the Staff, and the other stations by the Senior Officer present.

On the 1st October 1894, the garrisons of the cantonments in the Ráwalpindi district were as follows :---

Digitized by Google

### Rawalpindi District.]

CHAP. V.-ADMINISTRATION AND FINANCE.

2nd K. O. S. Borderers.

1st Gordon Highlanders. 3rd Bn. Rifle Brigade.

9th Bengal Lancers. 30th Panjab Infantry. 33rd "," "No. 2 Company B. S. and Miners.

#### RAWALPINDI.

JHELUM.

10th Bengal Lancers.

| 23rd Pioneers. 26th Punjab Infantry.

#### 15th Field Battery, R. A. 24th So. Division, R. A.

Аттоск.

CAMPBELLPOR.

The garrison at Attock is formed of detachments from 5th S. O. Division, R. A., and of Bengal Infantry from Ráwalpindi, and a detachment of British Infantry from Nowshera.

#### MURREE.

There are generally about 60 or 70 convalescents, selected to remain during the winter months at Murree for duty.

The remaining stations are vacant during the winter months.

The following statement shows the religions of the members of the various corps of native troops serving in the Ráwalpindi Command on 1st October 1894 :---

Corps.		 Hindús.	Musalmáns.	Sikhs.	Remarks.
B. Batty, R. H. A 10th F. B., R. A 9th B. Lancers 30th P. Infantry 33rd , , 15th F. B., R. A R. 2 Unit. Amm. Col. 24th So. Dn., R. A	···· ··· ··· ···	 5 54 73 1 7 3 124	6 25 322 266 900 3 18 39	 224 573 1  	Native Drivers.

The Ráwalpindi cantonment is the largest, and one of the most important in the Punjab.

There is a fort here also, on which large gans, though not of the newest type, have recently been mounted, and in which a battery of Garrison Artillery is quartered.

Chapter V, C.

249

#### Military and Frontier

Strength of military force.

250CHAP. V.-ADMINISTRATION AND FINANCE.

Chapter V, C.

Within the fort is an arsenal in which a considerable store of powder, arms and other munitions of war is kept.

Military and Frontier.

tary force.

The accommodation for European troops, in the shape of Strength of mili barracks, &c., is far below the requirements in the winter months. During these months two of the British Regiments and all the Mountain Batteries of Artillery are located in wooden huts at West Ridge.

> The summer garrison of European troops is only one Battery, R. H. A., one Field Battery, two Garrison Batteries (one at Ráwalpindi, one at Campbellpur), one British Cavalry and one British Infantry, and for this force only has accommodation been provided. During the winter months, therefore, two of the British Infantry Regiments and all the Mountain Batteries of Artillery have to be provided with standing camps.

> Two of the Infantry Regiments are located in the Murree hills during the hot weather, and the three Mountain Batteries proceed, one to each of the following Gallis-Khaira Galli, Kálabágh, Bára Galli.

> Detachments from the summer garrison are also sent from time to time to the various temporary camps located near Murree, specially to Ghariál, the detachments at which are generally relieved about the middle of July by other detachments of equal strength.

> Ráwalpindi has usually proved an extremely healthy station for its garrison, and the movement of troops to the Murree hills has been found to have a most beneficial effect on the health of the men.

> During the winter months, camps of exercise on a small scale are usually formed at Ráwalpindi, the garrisons of Jhelum and Campbellpur being called in for the purpose.

> The Murree Convalescent Depôt during the hot weather is filled with invalids from the neighbouring divisions, chiefly from the Pesháwar district and Ráwalpindi division, and a large number of women and children are sent annually to Clifden which, with Sunnybank and Kuldannah, now form one cautonment.

> In addition to the troops enumerated above the head. quarters of the left half Battalion, 1st Punjab Volunteers, are at Ráwalpindi, where " D" and "H" Companies, the former recruited from the various Civil Departments, the latter exclusively from Railway employés, are stationed.

> "C" Cadet Company is composed of boys of the Lawrence Asylum.

> Up to November 1886, all the Volunteers in Ráwalpindi and Murree belonged to the 1st Punjab Volunteer Rifles and con. sisted of "D" Company, "G" Company and "H" Company, but

#### Rawalpindi District.]

#### CHAP. V.—ADMINISTRATION AND FINANCE. 251

on the 1st November 1886, "H" Company was broken up and the Volunteers belonging to it were transferred to the 3rd Punjab Volunteer Rifles. The Battalion head-quarters of both 1st and 3rd Punjab Volunteer Rifles are at Lahore.

"D" Company, 1st Punjab Volunteer Rifles, is composed <sup>tary force.</sup> of the civilian residents in cantonments and civil station of Ráwalpindi and Murree.

The Company head-quarters are in Ráwalpindi during the winter and in Murree during the summer. The strength at last inspection was 52.

"G" Company, 1st Punjab Volunteer Rifles, is composed of cadets belonging to Lawrence Asylum; strength at last inspection 47.

"K" Company, 3rd Punjab Volunteer Rifles (late "H" Company, Punjab Volunteer Rifles) is composed of employés of the North-Western Railway. Present strength 60. The Company has been newly formed and as yet no officers have been appointed.

Chapter V, C.

Military and Frontier. Strength of mili-

۲

### CHAPTER VI-

#### TOWNS, MUNICIPALITIES AND CANTONMENTS.

Chapter VI. Towns, At the census of 1891, all places possessing more than 5,000 inhabitants were classed as towns; also all municipalities, all head-quarters of district, and all military posts.

Municipalities and Cantonments. General statistics of towns.

Ráwalpindi town :--Description. Under this rule the following places were returned as towns in the Ráwalpindi district :--

Tabsíl.	Towns.		Persons.	Males.	Females.
Ráwalpindi	Ráwalpindi	•••	73.795	51,043	22,752
	Hazro	•••	7,550	3,991	3,589
Attock	Attock , Campbellpur	•••	3,073	1,814	1,259
· · · · · ·		•••	2,556	1,753	803
Murree	Murree		1,768	1.204	564
Pindigheb	Pindigheb	•••	8,462	4,183	4,279

Of these Ráwalpindi, Hazro, Murree and Pindigheb are municipalities.

Ráwalpindi, Attock, Murree and Campbellpur are all military posts.

Ráwalpindi, Attock, Pindigheb and Murree are tahsíl headquarters. Fatchjang, the head-quarters of the fifth tahsíl, contains a population of 4,135.

The distribution by religion of the population of these towns and the number of houses in each are shown in Table No. XLIII, while further particulars will be found in the Census Report in Tables Nos. IV and V. The remainder of this chapter consists of a detailed description of each town, with a brief notice of its history, the increase and decrease of its population, its commerce, manufactures, Municipal Government, institutions, and public buildings; and statistics of births and deaths, trade and manufactures, wherever figures are available.

Ráwalpindi itself is the only town of any size in the district. It lies in north latitude 33°37' and east longitude 73°6', and contains a population of 35,925 in the city itself, the population of the cantonment is 37,870, giving a total of 73,795 souls.

It lies on the north bank of a muddy stream called the Loh, which has here deep precipitous mud banks, and which is crossed by on iron bridge on the Murree road, and by four other bridges at different points in its course. The Leh separates the city from the cantonment and civil station which

#### Rawalpindi District. ]

#### 253CHAP. VI.-TOWNS, MUNICIPALITIES AND CANTONMENTS.

are both on the right bank, the city being on the left. The Civil Lines and the Deputy Commissioner's Office and Treasury are all at the extreme north-east corner of cantonments, and about a mile above the city on the Leh banks are situated the and Cantonments. Workshops of the North-Western Railway which divert a good Ráwalpindi town :deal of its water by means of pumping apparatus.

The city itself lies low, and is only visible at any distance from the west. Much of the town is well built, and it is very modern containing no buildings of much architectural beauty, or of ancient date. Water lies at a considerable depth below the surface, and there are not many private gardens; close to the town there is a large and well laid out municipal garden maintained by the Municipal Committee.

Arrangements have been made to bring in a good supply of water from the Kharang at Ráwal, a village on the Murree road 9 miles north of Ráwalpindi, and both cantonment and city are now supplied with water from this source.

The lands round the town are very fertile and cultivation extends from the city northwards up to the foot of the Murree hills, and westwards to the Márgalla range. There are no city walls, the old fort has disappeared and there are no relics of antiquity to catch the eye. The town is essentially modern, and owes its growth and prosperity to the existence of the large cantonment beside it, and to the importance into which it rose during the last Kabul war. There are many good substantial brick buildings to be seen in every direction, and the town is a very clean one for an Indian city, and has a pleasant air of comfortable prosperity. As a rule the streets are wide and regular; only in the north-western, the most ancient, corner are the bázárs narrow and crooked. The town is probably the cleanest in Northern India.

In the cantonment, which is higher, water is met with at a slightly lower depth, many trees have been planted, the roads are excellent, and the whole place thoroughly well kept, trim and cleau; the Civil Lines and the parts of the cantonment adjoining them are the best wooded portions, and here many specimens of the pinus longifolia are to be seen which give an almost European aspect to this large North Indian station. In the last edition of the Gazetteer the following words occur :---

"The view, however, is very dreary; a vast undulating plain cut up and broken in every direction by deep ravines stretching away to the horizon, west, south and east, unbroken save by a solitary peak, the eastern scarp of the Khairi-Múrat hill, whose resemblance to the celebrated rock has gained for it among Europeans the name of 'Gib.'"

This is not a very correct description; rising ground shuts out the prospect in the west and south-west, and the view

Chapter VI.

Towns Municipalities Description.

#### 254 CHAP. VI.-TOWNS, MUNICIPALITIES AND CANTONMENTS.

Chapter VI. Towns, Municipalities Description.

most commonly obtained is a pretty one out to the Márgalla hills, and towards the Gallis, with often a magnificent view of the Pir Panjál covered with snow throughout the winter. Aland Cantonments together the Rawalpindi cantonment must be considered, if Ráwalpindi town :- not pretty, of a pleasing appearance in itself, and the views obtainable from it as very fiue indeed.

> At the eastern extremity of the cantonment is situated the fort enclosing an arsenal within its walls. This fort is situated on an eminence, but not the highest eminence in the neighbourhood. Other forts have lately been built at some distance from the cantonments.

> Close to the Civil Lines are situated the Commissioner's and Deputy Commissioner's Courts and the Treasury and the Jail, behind which lies the park containing a great number of trees, mostly young still, but of excellent promise, with several pretty wood-land bits of European appearance, lovely views over the station and out to the distant mountains, and traversed by many excellent roads and rides. This park is naturally much frequented by all the Europeans of the station and is yearly improving. It has several ponds, and as shooting is not permitted except on special occasions, there are often a large number of hares, partridges, foxes and jackals hidden in its recesses.

> The Railway lines which are built near the Workshop contain a picturesque little church, built on high ground round which trees have been planted and several well built houses, occupied by employés of the Railway, have been built. Trees have now grown up round the bungalows and the colony has a very picturesque appearance. The site is high and airy and commands a fine view. There is also an excellent Railway Institute and theatre here. This part of the station is now also largely occupied by huts built for soldiers, and a large camp is established here every winter. This part of the station is known as West Ridge.

> A fine new Railway station has also lately been built, and the ground in front of it has been prettily laid out, and is also yearly improving in appearance as the trees and shrubs lately planted grow up.

> The cantonment is the largest in Upper India. Between 4,000 and 5,000 troops are quartered here.

The head-quarters of the Major-General Commanding Head-quarter of offices at Rawal the Rawalpindi District is at Rawalpindi, and the Rawalpindi pindi. force also forms a separate Brigade commanded by a Colonel on the Staff.

> The following also have their head-quarter offices at Ráwalpindi:-

> > Superintending and Executive Engineers, Military 1. Works.

#### Rawalpindi District.]

CHAP. VI.- TOWNS, MUNICIPALITIES AND CANTONMENTS. 255

- 2. Superintending and Executive Engineers, Provincial Division.
- 3. Commissary-General, Western Circle.
- 4. Assistant Commissary-General for Transport.

5. Controller of Military Accounts, Western Circle.

North-Western Railway Offices are :--

District Traffic Superintendent. District Locomotive Superintendent. Executive Engineer, District No. 1. Executive Engineer, Gradient ditto. Examiner of Accounts, Gradient Mári-Attock Division.

The Telegraph lines and offices of the district are in charge of the Assistant Superintendent at Ráwalpindi, and controlled by the Telegraph Superintendent at Umballa. The Post Offices in the district are controlled by the Superintendent of Post Offices at Ráwalpindi.

The present town of Ráwalpindi is of modern origin, Ráwalpindi town. General Cunningham, however, has identified the existing in-History. dications of an ancient city on the site now occupied by the British cantonments, as the ruins of the city of Gajipur or Gajnipur, once the seat of the Bhatti tribe in the centuries, preceding the Christian era.\* The ancient city would appear to have been of considerable size, as ancient Greek, and other coins and broken bricks are still found over an extent of two square miles. A small village still exists about three miles to the north of Ráwalpindi, named Ghazni, and as it is on the banks of the same stream as the cantonment, it most probably preserved the old name of the city. Within historical times the old name of the place was Fatehpur Báori, but the town which bore this name was completely destroyed during one of the Mughal invasions of the fourteenth century. In 995 A.D. it came into the possession of the Gakhars by gift from Mahmúd Ghaznavi, but its exposed position on the customary line of march of successive armies invading India was against it, and it long lay deserted, till Jhanda Khan, a Gakhar chief, restored it, giving it the name of Pindi or Ráwalpindi from the village of Ráwal which was at one time a flourishing place a few miles to the north of the town on the present road to Murree. The town, however, rose to no importance until after 1765, when it was occupied by Sirdár Milka Singh. This chief invited traders from Bhera, Miáni, Pind Dádan Khan and Chakwál, trading towns of the Jhelum and Shahpur districts, to settle in Ráwalpindi, and under his auspices the town rapidly grew in importance.

Towns, Municipalities and Cantonments. Head-quarter of offices at Ráwal-

pindi.

Chapter VI.

<sup>\* &</sup>quot;Archæological Report for 1862-63," pages 20 and 151.

#### 256 CHAP. VI.-TOWNS, MUNICIPALITIES AND CANTONMENTS.

Chapter VI.

Towns, Municipalities History.

In the beginning of the present century the city became for a time the refuge of Shah Shujah, the exiled Amir of Kabul, and his brother, Sháh Zamán, who built a house once used as a and Cantonments. Kotwali. The present native Infantry lines mark the site of a Ráwalpindi town battle fought by the Gakhars under their famous chief, Sultán Muqarrab Khan; and it was at Ráwalpindi that on 14th March 1849 the Sikh army under Chattar Singh and Sher Singh finally laid down their arms after the battle of Gujrat. On that occasion a Sikh soldier was overheard to say, "To-day Mahárája Ránjít Singh has died." On the introduction of British rule it became a cantonment of considerable size, and shortly afterwards head-quarters of a division, while its connection with the Imperial railway system by the extension of the Punjab Northern State Railway, now the North-Western Railway, has immensely developed both its size and its commercial importance.

> The cantonments were first occupied by troops in 1849, at the close of the Sikh rebellion, Her Majesty's 53rd Regiment being the first quartered there. The final decision to occupy the station permanently with troops was arrived at by the Marquis of Dalhousie, when on tour in the Punjab in 1851. Since then Ráwalpindi has uniformly maintained a high reputation for salubrity, and, owing to this and to its proximity to the hills, it is a favorite station for quartering troops on their first arrival from England. It was visited by cholera in 1879, when the disease was imported from Afghánistán, and out of 40 cases about half proved fatal. It has also since been once visited by this disease.

> The principal buildings of the town of Ráwalpindi are the tahsil building. Police thána, Municipal Hall and City Hospital, which are situated at the point where the road from Cantonments, an extension of the sadr  $b\dot{a}z\dot{a}r$ , enters the city. At the same point are situated the large and ample sarái, the Presbyterian Mission Church, and the Mission School. The public garden which is situated near these buildings has already been noticed. The Garrison Church was built in 1854 and restored in 1879. It is a large but most unpicturesque building. The east window is in memory of the late Bishop of Calcutta (Milman), who died at Ráwalpindi in 1876. A handsome altar tomb of marble has been placed over his grave in the cemetery. The Railway Station, Telegraph Office, and Post Office are all fine massive buildings. There are also the Station club; three good hotels under European management; several excellent European shops; and the Alliance Bank of Simla. The sadr bazar contains numerous good Parsi and other shops. At the entrance to the bázár an archway has been erected in remembrance of Brigadier-General Massy which is a great obstacle to traffic; and a hand-some and spacious market, built by Sirdár Suján Singh at an expense of two lakhs of rupees, and thrown open to the public in 1883, perpetuates the memory of the same officer; this has proved an almost complete failure. In the neighbourhood stand the Commissariat Steam Flour Mills, which being the only ones in the Province, supply most of the cantonments in the Punjab. The

Institutions and public buildings.

#### **Bawa**lpindi District. ]

5

CHAP. VI.-TOWNS, MUNICIPALITIES AND CANTONMENT. 257

remaining public buildings and offices are the Courts of the Commissioner and Deputy Commissioner; the Police Office; the Treasury; the extensive Jail; the Brigade, Commissariat and Treasury; the extensive Jail; the Brigade, Commissariat and Municipalities Transport Offices; and the office of the Paymaster, Punjab Circle. and Cantonments. The gas-works are situated immediately outside the boundary of cantonments.

The Municipality of Ráwalpindi was first constituted in 1867. It is now a municipality of the 1st class. The Committee consists of the Deputy Commissioner as President, the mittee consists of the Deputy Commissioner as Freshent, the Executive Engineer, Civil Surgeon, District Superintendent of Police, Inspector of Schools, and Tahsildár of Ráwalpindi as *ex-officio* members, and eighteen other members nominated by the Deputy Commissioner. Table No. XLV shows the income of the municipality for the last few years. It is derived almost entirely from octroi. This tax is levied by the Municipal authorities on articles brought within the city or the cantonments; a fixed proportion being paid to the Cantonment Committee. Commercially, Ráwalpindi acts as the feeder of the cantonments, and for that purpose all kinds of articles are collected there. A considerable portion of the trade of the Province with Kashmír passes through the city, a portion which, in 1885, amounted to 27 per cent. of the imports and 14 per cent. of the exports, chiefly in charas and raw silk imports and iron and tea exports. Wheat and other grains are largely collected and exported to other parts of the Province. Some of the commercial houses have very extensive dealings; and there are several native banking houses of high standing. There are no manufactures or industries of importance. The chief articles manufactured are súsi, a coarse kind of cloth, dyed blue and red and used for women's attire; cotton cloth; shoes; coarse blankets, the superior sort selling for Rs. 6 each; combs and snuff.

	The pop	ulati	on	as a	scertai	ned at	the enumerations Population of 1868, 1875, vital statistics.
	Limits of enumeration.	Year cens		Persons.	Males.	Females.	1881 and 1891 is shown in the
	Whole town	186 155 189	1	28,586 52,975 73,795	$\begin{array}{r} 17,884 \\ 35,985 \\ 51,043 \end{array}$	$     \begin{array}{r}       10.702 \\       16.990 \\       22,752     \end{array} $	margin.
•	Municipal limits {	186 187 188 189	5 1	19,229 20,802 25,442 35,925	 22,895	13,030	It is difficult to ascertain the precise limits within which the
				P	opulation.		enumerations of 1868 and 1875
	Town or suburbs.		15	68.	1981.	1891.	were taken; but the details in the
	Ráwalpindi town Civil lines Cantonments		5	,228 { 358	25, 142 1,343 26,190	34,153 1,772 37,870	margin, which give the popu- lation of suburbs,

on the matter. The figures for the population within municipal imits according to the census of 1868 are taken from the

It is difficult to ascertain the preciso limits within which the enumerations of 1868 and 1875 were taken; but the details in the margin, which give the popu-lation of subarbs, throw some light Chapter VI.

Institutions and public buildings.

Taxation. trade,

and

#### 258 CHAP. VI.-TOWNS, MUNICIPALITIES AND CANTONMENTS.

Chapter VT.

Population vital statistics. and

published tables of the census of 1875; but it was noted at the time that their accuracy was in many cases doubtful. Mr. Steedman Towns, Municipalities wrote as follows in the district report and Cantonments. regarding the increase of population :wrote as follows in the district report on the census of 1881

"The population of Ráwalpindi has increased from 19,228 to 25,442, or by 32 per cent. The increase in the cantonment population is from 9,358 to 26,190, exclusive of the civil lines, and including the civil lines to 26,785. The number of the inhabitants has very nearly trebled. The increase is greatest in males. It is a well known fact that the growth of the can-tonment population has been by leaps and bounds of late, but in the population entered in the returns there must be a large temporary element. At the time of the census there must be a large great numbers of Commissariat employés stationed in Ráwal-pindi, to mention one source. The opening of the line of railway and the presence of a large body of Railway officials and employée is another source." and employés is another source."

The constitution of the population by religion and the number of occupied houses are shown in Table No. XLIII. Details of sex will be found in Table No. XX of the Census Report of 1881. The annual birth and death rates per mille of population since 1868 are given below the basis of calculation being in every case the figures of the most recent census. The actual number of births and deaths registered during the last five years is shown in Table No. XLIV.

_			1	Birth Rates	•	Death Rates.		
Ye	ar.		Persons.	Females.	Males.	Persons.	Males.	Females.
1868	·	•			·	5	5	4
1869						56	50	C5
1870			17	14	22	46	45	48
1871			36	33	41	48	50	46
1872			36	19	17	39	34	45
1873			32	18	14	41	40	43
1874			32	15	17	39	37	43
1875			41	21	20	39	37	42
1876			37	20	17	44	38	53
1877			34	18	16	39	37	42
1878			38	21	18	93	92	94
1879			30	16	14	144	146	142
1880			32	17	15	61	65	55
1881		•••	43	22	20	51	53	49
Average	•••	•••	36	19	17	57	56	59

Town of Hazro.

Hazro is a pretty little town of 7,580 inhabitants, situated in the middle of the fertile Chbachh valley lying between the Indus and the dry ravines and desolate sand-hills of the Campbellpur plain. Its white mosques and spires relieved by occasional palm trees rising from the midst of waving fields, are visible from a great distance. The scene of the great battle in 4

5

#### Rawalpindi District. ]

CHAP. VI.-TOWNS, MUNICIPALITIES AND CANTONMENTS. 259

which, in A.D.1008, Sultán Mahmúd Ghaznavi defeated the united forces of the Rajas of Hindustan and the infidels of the Punjab with a slaughter of 20,000 men, it was afterwards fixed Municipalitis upon by some of the Pathán followers of that chieftain to be the and Cantonments. site of their colony. Frequently looted in the unsettled times prior to British rule by Pathán marauders from the neighbouring hills and from beyond the Iudus, it never attained any position beyond that of a large village, but has now greatly increased in size and prosperity. Grains of all kinds are collected from the rich country round about, and traders bring their wares from Yusafzai and the neighbouring independent territory. An excellent quality of snuff is manufactured in large quantities. All these goods are exported in exchange for European piece-goods, indigo, &c. The town is nearly surrounded by a wall, and the bázárs are neat and clean. Of public buildings, there are a police station, good school-house dispensary, and a Municipal Committee house, which is occasionally used as a court. The Municipal Committee consists of two ex-officio members and 8 elected members. Its income for the last few years is shown in Table No. XLV, and is entirely derived from the octroi tax. It is to be regretted that the North-Western State Railway does not pass close to the town, for though only a few miles distant, the road to the nearest station is an expensive one to maintain, owing to the swampy nature of the country which it has to traverse. The population is half Pathán, half Hindu. The

					population as as-
Limits of enumer- ation.	Year of census.	Persons.	Males.	Females.	certained at the
					enumerations of
(	1868	6,491	3,483	3,008	the 1868, 1875,
Whole town }	1881	6,533	3,430	3,103	
	1891	7,580	3,991	3,589	1881 and 1891 is
ć	1868	7,280			shown in the
Municipal limits	1875	7,950			margin. It is
municipar nunita	1881	6,533			
(	1891	7,580	3.991	3,589	difficult to ascer-
· · · · · ·		.,	-,	.,	tain the precise

which the enumerations of 1868 and 1875 were taken. The

Town or suburb.	F	opulation.	
	1868.	1881.	1891.
Hazro town Attock	<b>}</b> 6,491	6,282 251	7,580 3,073

of the census of 1875; but it was noted at the time that their accuracy was in many cases doubtful.

The importance of Attock is or was due to the commanding position of the fort, built on a road overlooking the bridge-of-boats over the Indus, and therefore forming one of the chief defences of our line of communication with the Frontier. The bázár, formerly located within the fort, is now situated on

Chapter VI.

Town of Hasro.

Attock town.

within

limits

details in the margin give the population of suburbs. The figures for the population within municipal limits according to the census of 1868 are taken from the published tables

#### 260 CHAP. VI.—TOWNS, MUNICIPALITIES AND CANTONMENTS.

Chapter VI. Towns, Municipalities Attock town.

the rocks below, the population numbers 3,073. Above Attock, the Indus is upwards of a mile in breadth, and from the rocks on which the station is built the eye wanders over a vast and Cantonments. expanse of sand and water resembling an inland sea. A short distance above the fort it is joined by the Kábul river from the west, and their combined waters then force their way flowing with great speed, and broken at one point into a tremendous whirlpool by the rocks of Jalália and Kamália, through the Three miles below the fort is the narrow rocky channel. magnificent iron bridge which conveys the North-Western Railway and, by a sub-way, the Grand Trunk road over the river, and has thereby practically taken away the strategical value of the fort. The bridge is separately described below.

> At Attock the Indus was passed by Alexander by a bridgeof-boats built by Hephæstion and Taxiles, his ally. The fort was built by Akbar in 1581 A.P. on his return from an expedition against his brother Mirza Hakím, Governor of Kábul, who had invaded the Punjab. He gave it the name of Attak Banáras in contradistinction to that of Katak Banáras, the chief fort at the other extremity of his empire. General Cunningham believes the name to be of greater antiquity, and identifies its root with that of Taxila, and both with the name of the Taka tribe, who in ancient time seem to have held the country between the Márgalla Pass and the Indus. At the same time Akbar established the forry, and imported a colony of boatmen from Hindustán, the descendants of whom still live at Malláhitolá, and enjoy the revenue of a village in Chhachh, which was granted by Akbar for their support. In 1812 Ranjít Singh surreptitiously seized the fort from the Wazir of Kabul, and it remained in possession of the Sikks until the close of the first Sikh war. In 1848 it was gallantly defended by Lieutenant Herbert, but ultimately captured by the Sikh rebels. Since the close of that rebellion it has been occupied by the British troops. The present garrison consists of detachments from a battery at Campbellpur and from the British Infantry Regiment at Nowshera. The bridge was opened for traffic in June 1883, and is guarded by a detachment from one of the Native Infantry Regiments at Ráwalpindi. Till the railway bridge was completed, a bridge-of-boats in the cold season and rains and a ferry in the summer used to be maintained over the Indus at Attock. The crossing is dangerous on account of a whirlpool formed by the junction of the Kábul river with the Indus, which takes place just above, or almost opposite, Attock. Below the junction are two rocks, known by the names of Kamália and Jalália, which, jutting into the river, render the passage still more dangerous. Boats are not unfrequently dashed against them. The names are derived from Kamál-ud-dín and Jalálud-dín, sons of the founder of the Roshnái sect, who were flung from these rocks for adherence to their father's heresy during the reign of Akbar.

#### Rawalpindi District. ]

CHAP. VI .- TOWNS, MUNICIPALITIES AND CANTONMENTS. 261

The principal merchants in the town are the Paráchás, an enterprising Musalmán race who penetrate into Central Asia, enterprising musaiman race who penetrate into Central Asia, and there exchange Indian goods for those brought by the Rus-sians and others from China, Thibet and Tartary. The princi- and Cantonments. pal antiquities are the fort, and a handsome tomb known as the Kanjiri's. The public buildings are the Church, the Court of the Assistant Commissioner in charge of the subdivision, Police station, staging bungalow, two saráis, a school-house and dis-

Year	of cer	ารแร.	l'ersons.	Males.	Females.
1868 1881 1891			3,842 4,210 3,073	2,336 2,753 1,814	1,476 1,457 1,259
Town	or sub	ourb.	1	Population	n.
			1868.	1881.	1891.
	k tow	n	2,077	2,329	2,659

pensary and the recently constructed Tahsil building. The Municipal Committee consist of three ex-officio and 5 elected members. Its income for the last few years is shown in Table No. XLV, and is chiefly derived from octroi. The population as ascertained at the enumerations of 1868, 1881 and 1891 is shown in the margin. The details in the margin give the population of the suburbs. The constitution of the population by religion

and the number of occupied houses are shown in Table No. XLIII. Details of sex will be found in Table No. IV of the Census Report of 1891.

Attock bridge.

The Attock bridge consists of five spans of steel girders (Wipple Murphy type); two of these spans over the main channel of the river are 3081 feet span, and the remaining three, through which water only passes during the flood season, are 2571 feet span. The girders are 25 feet in depth, and the bottom of the lower beam is 111 feet above low water level; thus the tcp of the girders is 136 feet above water level. The rails are laid on the top of the girders; below is a sub-way, metalled with asphalt, adapted for ordinary road traffic; it is 16 feet wide and  $18\frac{1}{2}$  feet high and will pass every description of vehicle or beast. The high, and will pass every description of vehicle or beast. girders are supported on wrought iron trestle piers consisting of four standards and four radiating struts grouped together, and meeting at the top in a wronght iron entablature ; the standards and struts are braced together horizontally at every 25 feet in height, and there is also a diagonal vertical bracing between each of the horizontal bracings. The standards and struts are founded on the solid compact rock forming the bed of the river which has been cut away to depths varying from 6 to 12 feet for their reception. No. 3 pier in mid-stream is founded upon a sub-aquean rock submerged with 5 or 6 feet of water even in the cold season. In the cases of the other piers the rock was dry when the

Chapter VI.

Attock town.

>

#### 262 CHAP. VI.-TOWNS, MUNICIPALITIES AND CANTONMENTS.

Chapter VI. Towns. Municipalities

foundations were constructed. As a protection against wreckage logs, and floating timber during floods, piers Nos. 2, 3 and 4 are guarded with masonry cut-waters on their up-stream falls; these Autock bridge. against accident from any flood that has yet been recorded. The abutments are of solid limestone block in coarse masonry, very massively constructed; local blue limestone has been used, but Taráki sandstone has been freely introduced in the arches, coigns, and cornices. Preparations for the construction of the bridge were commenced in 1880; and actual commencement was made in December 1881; by September 1882 the piers were completed; meantime, in July 1882, the erection of the first two spans (257<sup>1</sup>/<sub>2</sub> feet) of girders was commenced and they were compeleted in August 1882; the fifth span of girders (also 257 feet) was commenced in November 1882 and completed in January 1883; the erection of the timber staging for the two large spans (3rd and 4th) was commenced in October 1882 and completed in March 1883; on the latter date the erection of the large girders commenced; they were self-supporting by the end of March 1883, but not entirely completed before the end of April. The bridge was tested and reported ready for traffic on 12th and 13th May, and formally opened on the birth-day of Her Majesty the Queen-Empress.

Campbellpur cantonment.

Campbellpur is garrisoned by an Elephant Battery (formerly stationed at Attock) and by a Field Battery, a detachment from which is posted at Attock fort. The inhabitants number 2,556. The river Haro, which skirts the cantonment, affords fair fishing; and urial, ravine deer, and sandgrouse, and chakor are to be found on the neighbouring hills. There are no public buildings and no staging bungalow, and the Railway station is upwards of 3 miles distant. The adjacent village

Year of consus.		Persons.	Males.	Females.	
1886			1,833	1,260	573
1881			1,467	983	484
1891			2,556	1,753	803

(Kámilpur) is a small place, inhabited by Sayads, and of little interest. The population as ascertained at the enumerations of 1868, 1881 and 1891, is shown in the margin.

Murree tarium : tion :

Sani- The sanitarium of Murree lies in north latitude 33° Descrip- 54' 30" and east longitude 73° 26' 30", ct an elevation of 7,517 feet above sea-level, and contains a standing population of 1,768 inhabitants, which is, however, enormously increased during the season by the influx of visitors and their attendant servants, and shop-keepers. It is the most accessible hill station in the Punjab, being distant from Ráwalpindi only a five hours' journey by tonga dák. Magnificent views are obtained in the spring and autumn of the snow crowned mountains of Kashmir; and gorgeous sunset and cloud effects seen daily during the rains. Parts of the station, especially the Kashmir end, are also well wooded and pretty.

#### **Rawa**lpindi District. ]

#### CHAP. VI.-TOWNS, MUNICIPALITIES AND CANTONMENTS. 263

The climate is good except in June, July, August when it is decidedly relaxing, and the station is apt to be overcrowded.

The extremities of the summit are known as Pindi point and Cantonments. and Kashmir point. Of these the latter is the higher; but the greatest height (7,517 feet) is attained by an eminence between tarium : Description. them. They are connected by a road, about three miles long, which traverses the entire station; and the houses of the residents nestle against the hill among the trees on both sides of the summit. Below the main road, nearly at its middle point, stands the Club, immediately beneath which the cart road from Ráwalpindi terminates. From this point starts the road for Cliffden barracks, one mile distant where are stationed the married women and families of troops quartered at Murree and its neighbourhood. Close to the Club, on the same side of the road, but on an eminence above it, is the Anglican Church, and on a corresponding eminence on the other side are the barracks and offices of the depôt. The Presbyterian Church is close to the Club below the Mall. Between this point and the Post Office, situated about a quarter of a mile further on towards Kashmir point, are the shops for the sale of European goods; and beneath, on the steep hill side, is the native bazár. The latter, owing to the constant supervision of the Assistant Commissioner and his staff, is generally clean and neat and well drained. From the Post Office the old road to Kashmir branches off, passing within the station, the Telegraph Office, Court of the Commissioner and the old Secretariat and skirting the Ghariál camp, four miles from Murree. Opposite the Post Office is the Assistant Commissioner's Court and Trensury, whence diverges the road to the Gallies and Abbottabad, which passes through camp Kuldannah two miles below Murree. All these thoroughfares, formerly almost impassable in wet weather, have been greatly improved of late years, but still leave a good deal to be desired. The water supply was formerly obtained from springs over which covered tanks had been built, in which the water was allowed to ac-The supply was consequently limited, and in the cumulate. hottest part of the season there was sometimes a dearth. There was also an ever present danger of contamination of their sources from the careless way in which even European residents frequently neglect to control the conservancy of their households. Water is now brought in from a pure source in the hills some 10 miles from Murree, is stored in reservoirs and supplied through pipes. The population in the season is chiefly drawn from Ráwalpindi, but considerable detachments of visitors come from Lahore, Siálkot, Pesháwar and Mooltan, and there are few stations in the plains entirely unrepresented. Further details will be found in the guide books written by Dr. Ince and Mr. Peacock, Assistant Commissioner, respectively. The former contains a greater quantity of general information, while the latter is of more recent date.

The Murree ridge upon which the station is situated, forms a lateral spur of the Himalayas, running down at right angles to

Chapter VI.

Towns, Municipalities

Murree Sani.

#### 264 CHAP. VI.-TOWNS, MUNICIPALITIES AND CANTONMENTS.

Chapter VI.

Towns. Municipalities

the plains with a general direction from north-east to southwest, and flanked on either side by parallel lines of hill. On approaching Murree from the plains, the first point at which the and Cantonments. range assumes the proportions of a mountain is at Tret, 251 miles Murree Sanita. from Ráwalpindi. From this point it rises rapidly, and at Pindi rium: Description. point the south-west extremity of the station reaches a height of 7,266 feet. From this point the ridge stretches due northcast for about 31 miles still rising, until, at Kashmir point, the north-eastern extremity, it reaches the height of 7,507 feet. The height is not, however, uniform, but rises and falls in a series of points, the strata which form the topmost ridge, a few feet only in width, being traceable throughout. Beyond Kashmir point the Murree range sinks abruptly and branches off into the hills of Topa to the east, and Kuldannah to the west. These hills shut in the northern ends of the valleys into which the Murree ridge sinks on either side. Both are richly wooded, and are, or used to be favorite resorts for picnic parties from the station. Kuldannah, however, has recently been occupied as a site for barracks. The Murree ridge itself on its north-west side has a comparatively gentle slope, and is clothed with a dense forest of pines and chestnuts. The valley below is deep and irregular, and the range on the other side bare and steep, higher than the Murres ridge. On the other side the ridge sinks more abruptly into the valley shut in above by Topa, and is comparatively bare of trees. The valley below is wide and open, richly cultivated and studded with villages, while the hill side beyond it slopes less rapidly and is thickly clothed with forest. The scenery upon the wooded side of the Murree ridge is not surpassed in any of the Punjab hill stations, and when the Kashmir hills are clothed with snow, they form a magnificent back ground to the view. During the summer months, however, snow lies upon them only in patches.

The houses of the European visitors are scattered along both sides of the Murree ridge from Pindi point to Kashmír point, but are most frequent upon the wooded or north-west slopes of the hill. They are connected by broad and easy roads, of which the principal is the Mall extending nearly from end to end of the station. In rainy weather, however, these roads, like the cart road from Ráwalpindi, become muddy and slippery to a degree that renders locomotion extremely difficult. The clayey soil retains the moisture, and the roads, once thoroughly cut up, require several days of dry weather before they resume their ordinary appearance. The climate of Murree is said to be well adapted to the British constitution, but for some months probably owing to the clay formation it is decidedly relaxing. The coldest months are December, January and February. The hottest month is usually July. Rain falls generally in April and May, but the heaviest rain is in July and August. Hail storms are common in April and November, and heavy thunderstorms during the rains. Earthquakes occur almost every year, sometimes more than once, but they have never been known to result in any damage.

#### Rawalpindi District. ]

#### CHAP. VI.-TOWNS, MUNICIPALITIES AND CANTONMENTS. 265

The site of the station was selected in 1850, and in 1851 troops were first quartered there. The permanent barracks were erected in 1853. During the Mutiny, the Dhúnds, a tribe Municipalities inhabiting the neighbouring hills, incited by the Hindustánís of and Cantonments. the station, made an attack upon Murree, but timely notice of their intentions having been given, their ill-armed levies were easily dispersed. In 1858, and again in 1867, there were epidemics of cholera; and the mortality was very great, another outbreak occurred in 1888. Of late years also there have been occasional visitations of the disease, generally importations from the plains. Up till 1876 Murree was the summer headquarters of the Local Government, which has now forsaken it for Simla. An Assistant Commissioner is stationed in independent charge of Murree during the season.

The Anglican Church is large, spacious, and finely situated. There are also a Roman Catholic and a Presbyterian Church. public buildings. Two miles below the station is the Lawrence Asylum for military orphans, which has already been described in Chapter IV. Two bridle roads lead to it, one starting from Pindi point, and the other from the Club. The best public building is the Post Office; the Courts of the Commissioner and Assistant Commissioner and the Telegraph Office are all most unpretentious edifices. In the bázár are the Tahsildar's Court and the Police station. Besides these there are the Club, the Assembly Rooms, a branch of the Alliance Bank of Simla, and the dispensary. There are several excellent European and Pársi shops and three hotels, the shop-keepers and hotel managers of Ráwalpindi migrating to Murree during the summer months. Rowbury's hotel is the ancient Government house. The Murree Brewery, which has already been alluded to, is at Goragalli, six miles below Murree by the cart road, where the houses of the Manager and his Assistants make up a considerable colony.

The municipality of Murree was first constituted in 1867. It is now a municipality of the first class. The Committee consists of the Deputy Commissioner as President, Assistant åс. Commissioner in charge of Murree as Vice-President and Secretary, the Officer Commanding the Depôt, Civil Surgeon, Medical Officer of the Depôt and Executive Engineer as ex-officio members, and six other members, of whom two are nominated by the Deputy Commissioner, and four elected by the residents. Table No. XLV shows the income of the municipality for the last few It is derived chiefly from the sale of timber grown withyears. in municipal limits. No octroi is levied. The chief taxes are the conservancy cess and the house tax, at three per cent. the annual rental. A considerable amount is also on realized by the sale of permits for the cutting of grass and firewood within the municipal boundaries. During the summer months there is a considerable trade with Ráwalpindi and the plains generally in food stuff; and fruit is largely imported from

Chapter VI.

History.

Institutions and

Taxation, trade,

#### 266 CHAP. VI.-TOWNS, MUNICIPALITIES AND CANTONMENTS.

Kashmír. It was under consideration to construct a railway from Ráwalpindi to Murree, which it was hoped would attract even a greater portion of the Kashmir trade than is at present and Cantonments carried by this route, but the project has for the present fallen Taxation, trade, to the ground, the requisite capital not having been subscribed. The Murree Brewery, situated just outside the municipal boundaries, is the cause of considerable traffic, importing hops

Year of census.	Persons.	Males.	Females
1868 1881 1891	$1,346 \\ 2,489 \\ 1,768$	984 1,924 1,204	362 565 564
	1,700	1,201	
	1,700	Populatio	
Fown or suburb.	1868.		

Population and vital statistics.

and barley, and export-ing beer. The population as ascertained at the enumerations of 1868, 1881 and 1891, is shown in the margin. The details in the margin give the population of suburbs. Both enumerations were made in the depth of winter, and represent only the comparatively small permanent population. It is estimated that the population in the season numbers nearly 8,000 souls.

Pindigheb town.

Chapter VI.

Towns

&c.

Municipalities

Pindigheb, the head-quarters of the tahsil of that name, is a town with 8,462 inhabitants, situated in the valley and on the banks of a stream named the Síl. It is the ancestral seat of the Johdra Malliks of Pindigheb, and was founded by that tribe in the 13th century.

It is the only place of any size in the tahsil, and situated as it is in a very wild tract, it presents a very pleasing appearance to the eye by contrast with its surroundings. There are a good many trees studded about, and as the water is near the surface, there are many vegetable gardens and plantain trees, which make it look like an oasis in the white sand of the stream bed which lies on one side of it. The houses are however poor and small, and there are no buildings of any importance. It contains a Tahsíl, a Police station, and a dispensary; there is no dâk bungalow, but there is a district bungalow at Dandi, about a mile distant on the opposite side of the stream.

It has a municipality consisting of 8 members, excluding 4 ex-officio :---

1.	Malik Aullia Khan, of F	Pindigheb.	5.	Sarfaráz, of Pi	ndigheb.
2.	Nawáb Khan,	ditto.	6.	Gián Chand,	ditto.
3.	Ganga Rám,	ditto.	7.	Karm Chand,	ditto.
4.	Ganesh Dás,	ditto.	8.	Rám Rattan,	ditto.

#### Rawalpindi District, ]

#### CHAP. VI.-TOWNS, MUNICIPALITIES AND CANTONMENTS. 267

Its income is almost entirely derived from octroi, and is shown in Table No. XLV.

## Chapter VI.

There is a considerable trade in country produce, grain, Municipalities cotton, oil and wood; and country cloth and soap are manu- and Cantonments. factured and exported across the Indus. It lies on the Pindigheb town. road between Ráwalpundi and Kálabágh.

The Pindigheb tabil is well known as a great horse-breeding tract, and the Malliks of Pindigheb have always large stables. Horse-breeders, however, here as elsewhere, frequently sell their young stock as yearlings across the Indus and to other places owing, among other causes, to the scarcity of water in many parts of the tract.

Year	r o <b>f</b>	census.	Persons.	Males.	Females.
1868			8,240	4,148	4.092
1881			8,583	4,392	4,191
1891			8,462	4,183	4.279

The population, as ascertained at the census of 1868, 1881 and 1891 is shown in the margin.

It is possible that Pindigheb may shortly be brought within the range of Railway com-

munication, but whether the effect of such a change would be to increase or decrease its importance, it is difficult to foretell. The latter is quite as likely a contingency as the former. The general prosperity of the tahsil, however, has been much increased already by the line running from Ráwalpindi to Khushálgarh, and if the new line be constructed either from Jand across the western side of the tahsil, or from Gaggan through Pindigheb down the left bank of the Indus, both of which alternatives are under consideration, we may expect to see a great increase in irrigation along the banks of the Síl, and a considerable increase in the area of cultivation.

Makhad is a small town of 4,195 inhabitants, situated on the left bank of the Indus, in the extreme south-west corner of the district. It is not now of much importance, but was formerly the terminus of the Indus Valley Flotilla, and as such of some consequence. It is, however, a curious and picturesque river-side town, built on a steep slope and extremely dirty. There is still a considerable amount of trade done from it on the Indus by the trading community of Paráchás. It had a Municipal Committee, a sarái and a Police station, but no buildings of any importance.

There is now no Municipal Committee at Makhad; it existed for a short time, but having really no raison d'etre, and its existence only intensifying the disputes which rage continuously between the Khan, the Pir and the Paráchás, it has been abolished, and Makhad has, therefore, lost its claim to be included as a town.

Makhad town.

#### 268 CHAP. VI. - TOWNS, MUNICIPALITIES AND CANTONMENTS.

Chapter VI.

Towns, Municipalities and Cantonments Fatebjang.

Year of census. Persons Females. Males. 1868 4,252 2,185 2,067 ... 1881 4,195 2,062 2,133 1891 ... 2,020 4.135 2,115

The population, as ascertained in the enumerations of 1868, 1881 and 1891, is as shown in the margin.

Fatehjang is a large village of 5,097 inhabitants.

It was first made

into the head-quarters of the newly created tabsil of the same name at the first regular settlement, and it lies on the high road from Ráwalpindi to Khushálgarh and Kohát and Ráwalpindi to Kálabágh, and it is now connected with head-quarters by rail, Fatehjang being one of the stations on the Khushálgarh (Kohát) branch of the North-Western Railway.

Petroleum is found near the Kála Chitta range at Sadkál, about 3 miles north of Fatehjang, whence it is sent into Ráwalpindi for use in the gas-works there. It has little trade, a wide and clean bázár, a tahsíl building, a Police station and a dispensary, and there is a district bungalow here. A large brick building, the house of Misar Rámji Mal, is a very conspicuous

Year	of cer	808.	Persons.	Males.	Females.
1868	<u> </u>		4,662	2,483	2,179
1881			4,875	2.736	2,139
1891			5,097	2,755	2,342
				_,	-,•

object from the Railway and from the surrounding country. There is no municipality here. The population, as given by the census of 1868, 1881 and 1891, is given in the margin.

The constitution of the population of all the towns described in this chapter by religion, and the number of occupied houses in each, are shown in Table No. XLIII. Details of these will be found in Table No. V of the Census Report of 1891.

Gujar Khan own.

Gujar Khan, the head-quarters of the tahsil of that name, though not a town at present, is rapidly increasing in size and importance, owing to the large wheat trade which has recently been develope l at this place, situated as it is near the centre of a great wheat growing tahsil on the Grand Trunk road and on the North-Western Railway. It is now a great wheat mart from which as much as 10,000 maunds of grain per diem are sometimes exported. The wheat from Gujar Khan itself, and from Kallar and Chakwál, being brought in in large quantities. Gujar Khan wheat has now a high reputation in the trade.

### STATISTICAL TABLES

APPENDED TO THE

## GAZETTEER

OF THE

# RAWALPINDI DISTRICT.

(INDEX ON REVERSE).

Digitized by Google

Page. ... xxviii

xxix

XXX

ib.

xxxi

lix

ib.

4

>

### STATISTICAL TABLES.

•

			Page.	1		Page
I.—Leading statistic	8	•••	Frontis- piece.	XXII.—Live-stock	•••	xxviii
IIDevelopment			- iii	XXIII.—Occupations	•••	xXix
-				XXIVManufactures		XXX
III.—Annual rainfall	• •••	•••	iv	XXVRiver traffic	•••	ib.
III A.—Monthly rainfall	•••		· <b>v</b>	XXVIRetail prices		xxxi
III B.—Seasonal rainfall	•••		ib.	XXVII.—Price of labour		xxxii
IVTemperature	• •••	•••	vi	XXVIII.—Revenue collections		
V.—Distribution of po	pulation		vii		•••	ib.
VIMigration			viii	XXIXLand revenue	•••	xxxiii
VIIReligion and Sex	•••		ib.	XXXAssigned land revenue	•••	xxxiv
VIII.—Languages		••	ix	XXXI.—Balances, remissions, an takavi	d 	XXXV
IXMajor castes and t	tribes	•••	x	XXXII.—Sales and mortgages of la	and	xxxvi
IX AMinor castes and t	tribes	•••	xi	XXXIII.—Stamps and registration		xxxvii
XCivil condition			ib.	XXXIII A.—Registration		xxxviii
XIBirths and deaths	s	•••	xii	XXXIVLicense-tax		xxxix
XI A.—Monthly deaths fr	rom all ca	uses	ib.	XXXIV A.—Income-tax		хl
XI B.—Monthly deaths fr	om fever	•••	. xiii	XXXV.—Excise	•••	xli
XII.—Infirmities	••••	•••	xiv	XXXVI.—District funds expenditur	e	xlii
XIIIEducation	• •••	•••	x۷	XXXVIISchools		xliii
XIVSurveyed and asses	ssed area	•••	<b>i</b> b.	XXXVIII.—Dispensaries		xliv
XV.—Tenures held direct	from Gov	ernme	ent xvi	XXXIXCivil and revenue litigation	m	1
XVICultivating occupa	ncy of la	nd	xx	XLCriminal trials		li
XVIIGovernment lands	•••		xxii	XLI.—Police inquiries		lii
XVIII.—Forests			xxiii	XLII.—Convicts in Jails		lv
XIXLand acquired an	d restore	d by		XLIII.—Population of towns		lvi
Government	•••	•••	XXV	XLIV.—Births and deaths (towns)		lvii
XXCrop areas	•••	•••	· xxvi	XLVMunicipal income		lviii
XXIRent rates and ave	erage yiel	ld	xxvii	XLVI,—Polymetrical table		lix

ii

Digitized by Google

:

;

1

4

1

### Rawalpindi District.]

≫

.

<b>Rawa</b> lpindi Distric	t.]									ii
Τε	ble	N	o. II,-	-shov	ving D	EVEL(	<b>PME</b>	NT.		
1			2	3	4	5		7	8	9
DETAILS.			1853- <b>54</b> .	1858-59.	1863-64.	1868-69,	1873-74.	1878-79.	1883-84.	18 <b>92-93.</b>
Population						711,256		620,512	820,512	887,194
Cultivated area	•••				•••	957,499	969,904	969,004	1,220,480	1,307,351
Irrigated area	•••				•••	16,937	18,070	18,070	34,421	54,137
,, from Government	•••							•••		
Assessed land revenue, Rs.						7,31,741	7,28,668	7,30,842	8,25,678	957,016
Revenue from land, Rs.						6,79,211	6,89,909	6,8 <b>4,</b> 727	6,88,782	<b>9,0</b> 8,701
Gross revenue, Rs	•••					8,38,792	8,95,288	9,85,839	10,81,097	13,38,058
Number of kine						91,376	159,016	220,902	300,871	480,400
", ", sheep and goats						130,006	176,211	144,985	417,144	414,49
,, ,, camels						7,886	7,626	23,854	24,149	9,33
Miles of metalled roads		•••				.,	( 128	97	135	210
,, ,, unmetalled roads						1,216	1,133	1,123	1,123	1,11
", ", railways	•••								166	16
Police staff Prisoners convicted		•••	 1,025	2,639	815 2,119	1,089 3,834	1,020 3,620	1,026 5,452	1,0 <b>2</b> 2 951	1,00 4,79
Civil suits, number	•••		868	733	2,906	7,241	8,915	11,710		11,01
" value in rupees			62,955	94,459	1,70,053	3,10,274	4,90,653	5,88,054		11,45,33
Municipalities, number	•••		Í				4	6	6	
" income in ru	ipces					61,821	79,801	93,521	1,64,769	2,24,42
Dispensaries, number of						2	8	9	9	1
", patient …			l			18,769	50,113	81,354	94 628	1,46,18
Schools, number of		•••			83	125	95	85	115	8
" scholars					2,465	5,062	6,250	5,662	8,264	

Norr.-These figures are taken from Tables Nos. I, III, VIII, XI, XV, XXI, L, LIX and LXI of the Punjab Admin istration Report and Revenue Report.

· 1
H
· · ·
•
Gui
Z
فم
HA.
ഫ
Ē
.=
2
15
ò
- <b>H</b>
ų
I
H
H
Ő
Ĕ.
Z
-
Ð
2
8
É.

								[]	Punjab	Gazettee
8			Average.	320	183	103	473	183	271	220
23			Total.	8,050	2,104	4,417	11,833	4,031	3,249	2,039
ន		· · · ·	1692-03.	313	101		807 1	213	301	269
22			.20-1081	180	18	264	315	128	149	15
26			16-0691	600	271	029	610	515	435	254
5			108-6891	202	183	335	502	133	260	211
5			*65-8 <del>5</del> 81	242	101	338	420	222	267	360
8			<b>·</b> 88-2681	312	135	318	218	118	254	181
53			·29-9681	9 2:46	8	317	33	18	308	184
12		·	1882-86.	1 358	7 259	378	83	130	1 202	208
20			1891-82	5 381	5 207	8 655	8 550	177	344	8 352
9 10			198 <b>3-87</b> *	16 295	96 225	1 308	336	1 205	5 250	208
7   18	ц ц		1885-83*	255 316	80 266	. 351	263	157 254	12 415	12 200
16   17	г імсн.		1881-82	203		: 	480	201 15		
15   1	08 AN		18-0691 08-6281	337_20	:		402	125		
14 1	LH'S С		·62-8281		 i		- <del> </del>	101	 :	
13	TENTHS		·82-2281	331	· ·	· ·	212	250 1	 :	
12	ALE IN		·22-9281	367	•	:	1119	153		· ·
Ξ	ANNUAL RAINFALL		<b>1</b> 82-5781	530	:	:	999	167	 :	:
10	MMUAL		<b>*</b> 92 <del>*1</del> 281	383	:	. :	570	207	:	:
6	A		*#2-8281	326	:	:	301	161	. 1	:
80			<b>.</b> 87 <b>.</b> 2781	265	:	:	631	220	:	:
~			<b>*8</b> 4 1481	328	:	÷	400	131	:	:
Ð			12-0281	362	:	:	672	127	:	:
20			•02-6981	164	:	:	414	95	:	:
4			<b>*69</b> *8981	376	:	:	283	210	:	:
°			<b>*89-</b> 2981	167	:	:	:	215	:	:
63			·29-9961	183	:	i	:	212	:	:
			Í	:	:	:	:	:	:	:
		ATIONS		:	:	÷	:	:	I	E '
-		GE ST.	ļ	:	÷	:	:	:	:	:
		RAIN GATGE STATIONS.		Ráwalpindi	Attock	Kahùta	Murree	Pindigheb	Gujar Klıaıı	Fatchjang

3

iv

4

### Rawalpindi District.]

•

•

≻

Ř

## Table No. III A,-showing RAINFALL at HEAD-QUARTERS.

7

· .

.

•

					1						2	3	4	5	
					Mon	гн.		•			ANNUAL	Average-	MONTHLY AND PROGRESSIVE BAINFALL AVERAGES OF PAST YEARS SUPPLIED BY THE METEOBOLOGI- CAL REPORTER.		
•							<del></del>				Number of rainy days in each month, 1867 to 1876.	Rainfa!l in tenth of an inch in each month, 1807 to 1881.	Average number of rainy days in each month,	Average rain fall in inches tenths and hundredth o an inch of past years.	
	January			•••	•••	•••			•••		4	18	4.4	2.62	
	February		•••		•••			•••	•••	•••	5	22	4.0	2.11	
	March	•••	•••	•••	•••	•••	•••		•••	•••	6	22	4.6	<b>2·</b> 10	
	April	•••		•••				•••	••••	•••	3	20	8.3	2.00	
	Мау	•••	•••	•••	•••	•••	•••		•••	•••	3	13	3.6	1•41	
	June	•••	•••	•••		•••	•••	•••			4	21	2.0	1.84	
	July			•••		•••		•••			10	71	8.2	7.19	
	August	•••		•••		•••		• 10	•••		8	64	8.3	6.37	
	September	r		•••	•••	•••			•••		6	32	4.8	3.21	
	October	••			•••	•••	•••		•••		2	8	1.6	0.20	
	November		•••		•••	•••	•••	•••	•••		1	5	0'5	0.62	
	December								•••		2	13	1.6	0.64	
	1st Octobe	r to	lst Ja	nuary	•••	•••	•••				5	26	3.2	1.99	
	lst Januar	st January to 1st April						•••			15	62	13.0	6'88	
	1st April t	io 18	t Octo	ber		••			•••		34	221	31.6	22-32	
						w	hole 3	vear			54	309	48.3	31.19	

Note.-These figures are taken from Table No. XXIV of the Revenue Report and from page No. 34 of the Famine Report, and also from monthly and progressive rainfall averages of past years supplied by the Meteorological Reporter to Government of India.

### Table No. III B,-showing RAINFALL at TAHSIL STATIONS.

				1						2	3	4	5		
,								AVERAGE FALL IN INCHES, TENTHS AND HUNDREDTHS OF AN INCH FROM 1888-89 TO 1592-93,							
			TAR	BIL ST	KOITA	8.				lst October to lst January.	lst January to lst April.	lst April to 1.t October.	Whole year.		
Attock		•••								2.94	8.87	9.28	18.28		
Kahuta	•••		•••	•••			•••	•••	•••	4.84	16.34	24-42	42.01		
Murree	•••			•••			•••		•••	6 <sup>.</sup> 77	21.07	30.44	53 <b>-23</b>		
Pindighel			•••					•••		3.42	7.63	10.61	19*36		
Gujar Kh	<b>6</b> 11	•••		•••				•••	•••	<b>2</b> ·61	12.28	15.13	27:30		
Fatehjang	r									3.61	9•76	12 <sup>.</sup> 35	22.86		



vi

.

.

### [ Punjab Gazetteer,

-

	1		2	3	4	5	6	7	8	9	10	
			TEI	PERAT	URE IN	SHADE	IN DEG	REES FA	HREN	HEIT.		
				MAY.			JULY.		DECEMBER.			
¥1	E A B.		Maximum.	Mean.	Minimum.	Maximum.	Mean.	Minimum.	Maximum.	Mean.	Minimum.	
<b>36</b> 8-69	•••		118.3	55·3	84·3	118.4	69·0	82·0	<b>7</b> 8·1	30.7	53 <sup>.</sup> 70	
<b>369-7</b> 0	•••		118-1	58 <sup>.</sup> 6	89.4	118-3	66.4	<b>8</b> 9·40	78 <sup>.</sup> 3	23.7	52 <b>·5</b>	
370-71	•••		121-9	58 <sup>.</sup> 5	88 <sup>.</sup> 9	114.4	70.4	91·1	76 <sup>.</sup> 4	27.4	53.05	
871-72	•••		118 <sup>.</sup> 2	<b>52</b> .6	86.2	116-2	69 <sup>.</sup> 4	<b>8</b> 9· <b>5</b>	81.7	28.5	54·5	
872-73	•••	. •••	116.3	<b>55</b> ·8	85 <sup>.</sup> 20	107.9	69 <sup>.</sup> 3	90.35	82 <sup>.</sup> 3	<b>29·3</b>	5.5	
873-74	•••		1160	58 0	81.00	120.0	72.0	92·20	<b>8</b> 0·0	<b>27</b> ·0	53 ·5	
874-75	•••	•••	120.5	57 <sup>.</sup> 8	86.15	110-1	69·2	86 <sup>.</sup> 38	79·8	25 <sup>.</sup> 3	52-10	
875.76	•••	•••	113-0	<b>62</b> .0	89.05	115-1	<b>70</b> .8	90.01	67.3	34.0	52.10	
76-77	•••	•••	107•0	81.9	55 <sup>.</sup> 0	114.0	86-9	69.0	72.8	52.7	31.9	
77-78	•••	•••	105.0	78 <sup>.</sup> 5	59·2	110 0	89.2	67.2	68 <sup>.</sup> 1	51·5	36·4	
78-79	•••		95·5	75·7	55·1	110.2	86.9	68·2	75.0	50 <sup>.</sup> 6	<b>23</b> ·9	
579-80	•••		114.0	<b>85</b> ·3	62 <sup>.</sup> 2	105.0	86 <sup>.</sup> 9	60-1	77-0	49.3	26-9	
80-81	•••	•••	109.0	53·1	85 <b>·</b> 8	104.0	61-1	83·1	78.0	81-9	<b>5</b> 1·6	
81-82	•••	•••	114.0	<b>83</b> ·9	54.9	111.0	88·3	68 <b>·2</b>	75.0	53·0	90-9	
82-83	•••	•••	114.0	82·2	56·1	114.0	85.4	71.2	76.0	53.2	31·5	
883-84	•••	•••	107.5	8 <b>2</b> ·2	59·1	118.0	87.8	68 <sup>.</sup> 7	69-9	50-8	30-5	
384-85	•••		109-2	<b>83</b> ·9	58·0	110.3	89.4	71·2	71.8	50·6	<b>29</b> ·9	
85 <b>-86</b>	•••		92 <sup>.</sup> 9	<b>72</b> ·0	58 <sup>.</sup> 6	109.6	88 <sup>.</sup> 9	71.7	75.2	53·5	31.7	
86-87	•••		107.0	<b>82</b> ·0	56 <sup>.</sup> 4	107.7			<b>79</b> ·0	52·2	<b>81</b> ·9	
87-88	•••		113-1	88·5	62 <sup>.</sup> 5	111.6	88·1	68 <sup>.</sup> 2	<b>7</b> 6·0	52·4	<b>2</b> 8-9	
<b>88</b> -89	•••		114 <sup>.</sup> 0	84.5	53 <sup>.</sup> 5	110.4	<b>88</b> .9	62-2	73-0	52.0	<b>3</b> 1·9	
89-90			103 <sup>.</sup> 5	81·2	56-1	105.0	86·3	69·2	77.0	54.3	32.9	
890-91	•••		108 <sup>.</sup> 5	<b>82</b> ·9	58·6	102.0	84-4	69 <sup>.</sup> 2	68 <sup>.</sup> 6	51.4	32-9	
<b>91-92</b>			104.5	78 <sup>.</sup> 9	<b>53</b> 1	113.5	89.2	70 <sup>.</sup> 7	<b>75</b> 0	53·4	29.4	
892-93	•••		110.3	85 <sup>.</sup> 6	57.6	110.5	86.7	71.7	<b>7</b> 0·1	50 <sup>.</sup> 9	<b>2</b> 6-9	

-

Nora.-These figures are taken from Table No. 11 of the Punjab Administration Report.

,

4

vii

# Rawalpindi District ] Table No. V,—showing the DISTRIBUTION of POPULATION.

1				2	3	4	5	6	7		9
Detail.				District.	Tahsíl Ráwalpindi.	Talisíl Attook.	Tahsil Kabúta.	Tabsíl Murreo.	Tahsil Pindigheb.	Tahsíl Gujar Khan.	Tahsíl Fatchjang.
fotal square miles (1893)				5,042	763	648	456	258	1,497	565	85
Cultivated, square miles (1993)				2,043	372	<b>3</b> 06	149	57	438	338	<b>3</b> 8
Culturable, square miles (1893)			•••	421	41	31	24	<b>2</b> 5	197	40	e
Square miles under crops; (avera	ge 1885	to 189	3)	1,601	<b>3</b> 36	252	140	48	226	309	21
Total population, 1891				887,104	243,141	141,063	92,372	45,772	<b>99,3</b> 50	152,455	113,04
Urban population, 1891				97,234	7 <b>3,</b> 795	•13 <b>,2</b> 09		1,768	8,462		•••
Rural population, 1691	•••	•••		789 <b>,96</b> 0	169,346	127,854	92,372	<b>41,0</b> 04	90,888	152,455	11 <b>3,</b> 04
Total population, per square mile	•	•••	•••	176	319	218	203	177	60	<b>27</b> 0	18
Rural population per square mile				157	<b>2</b> 22	197	<b>2</b> 03	171	61	<b>27</b> 0	18
Over 1,000 souls			•••	1	1						
5,000 to 1,000	•••		•••	4		2		•••	1		
<b>3,0</b> 00 to 5,000	•••			1 10		2		1	5	2	
2,000 to 3,000		·••		39	11	7	6		5	5	
1,000 to 2,000		•••		135	24	<b>3</b> 0	12	6	16	<b>2</b> 2	
500 to 1,000				<b>3</b> 10	62	52	27	<b>2</b> 2	29	<b>7</b> 0	
Under 500				1,189	351	99	185	77	75	<b>2</b> 81	1
	<b>F</b> ot <b>a</b> l			1,688	419	192	<b>23</b> 0	106	131	 380	2
Desupied houses, 1891	ns			17,392	13,491	2,351		450	1,100		
	sges			130,854	32,861	<b>20,0</b> 08	15,858	8,229	14,174	<b>25,2</b> 77	14,4
Resident families, 1891	<b>D S</b>			21,762	<b>15,85</b> 0	3,316		635	1,961		
	.ges			183,990	38,375	27,634	24,748	<b>9,26</b> 8	21,465	35,594	26,8

Norz.-These figures are taken from Revenue Report, 1893, and Fables Nos. I and III of the Consus, 1891. • These include :-Hasro 7,680, Attock 3,073, and Campbelipore 2,556.

)

**a** 10

1	2	3	4	5	6	7	8	9	10	11	12	
			MA1 1,000 01 SEX		DISTRIBUTION OF IMMIGRANTS BY TABSILS.							
BIBTE PLACES.	Immigrants.	Emigrants.	Immigrants.	Emigrants.	Ráwalpindi.	Attock.	Kabúta.	Murree.	Pindigheb.	Gujar Khan.	Fatchjang.	
Jullundur Hoshiáppur Amrtisar Siálkot Siálkot Gujrát Gujránwála Shahpur Jhelnm Pesháwar North-Western Provinces and Oudh. Kashmír Afghanistán Europe, &c Africa Astralia	$\begin{array}{c} 1,090\\ 933\\ 1,897\\ 1,436\\ 5,260\\ 1,694\\ 2,974\\ 3,478\\ 1,755\\ 13,798\\ 6,113\\ 3,525\\ 64,13\\ 3,525\\ 2,793\\ 5,435\\ 2,793\\ 5,435\\ 2,793\\ 5,435\\ 66\\ 66\\ 66\\ 99\\ 9\end{array}$	3955 51 324 161 301 1,213 54× 11,3365 6,851 6,857 4,240      	549 681		026 782 1,639 1,217 4,398 1,448 2,380 1,448 3,930 1,448 2,380 1,448 2,380 1,448 2,380 1,448 2,380 2,380 2,380 4,651 54 74	96 58 13: 59 324 94 81 11: 140 113: 662 2,689 1,16 1,230 309 457 504  2 	9 4 6 16 53 9 55 5 42 33 350 35 22 1 1 33 350 35 1,001 5 5 1 1 	23 57 31 64 73 26 26 26 26 19 107 1,113 24 4 253 1,657 11 128  28  29 24 253	19 18; 26 21 59 16 39; 54 54 1,791 33; 61 234; 50 51 28; 3   	18 12 61 46 203 41 342 42 4,356 53 6 96 1,494 24    	1,7	

•

Notz.-These figures are taken from Table No. XI of Census Report of 1891.

### Table No. VII,-showing RELIGION and SEX.

1		2	3		5	6	7	8	9	10	11	12	
		I	)ISTRICT.		TAUSILS.								
Detaii		Persons.	Males.	Femalcs.	Ráwalpindi.	Attock.	Kahúta.	Murree.	Pindigheb.	Gujar Khan.	Fatchjang.	Villages.	
Persons Males Females		 887,193 	478,457 	 408,737	<b>243,141</b> 141,270 101,871	141,063 75,642 65,421	92,372 47,559 44,814	45,772 24,458 21,314	99,350 50,239 49,111	79,371	113,041 59,919 53,122		
Hindús Sikhs Jains Jaws Parsis Musalmáns Others Total Christian Foreign Christia Furasians Shiahs Wahábís	ans	83,301 27,470 888 26 568,368 4 7,105 6,697 214 194 758,914 8,761 22	48,555 15,674 494 1 31 407,905 2 5,795 5,571 120 95 402,967 4,114 11	<b>34</b> ,746 11,796 394 125 360,463 2 1,310 1,126 85 99 355,947 4,317 11	40,045 9,109 849 2 51 197,001 4 6,080 5,737 192 151 183,384 2,171 22	539  128,139  592 550 1 11	35  82,341  15 10 5	$1,892 \\ 476 \\ \dots \\ 476 \\ \dots \\ 42,009 \\ \dots \\ 405 \\ 357 \\ 16 \\ 32 \\ 42,812 \\ 48 \\ \dots$	10,947 685  87,708  10 10  85,800 1,733 	8,905  137,971  1  134,650	7,097 3,139 4  102,809  2 2  101,487 1,317 	45,272 22,180 5 722,393 70 56 6 8 714,118 8,017 	

Nors.-The figures relating to religions in columns 2 to 11 are taken from the District Table No. VII, and those relating to sects from the Tabsil Vernacular Registers of Census 1891.

Digitized by Google

### Rawalpindi District .]

### Table No. VIII,-showing LANGUAGES.

			1						3	4	5	6	7	8	9
·									1		DISTRIBU	TION BY	TANBII	.8,	
												Τ	1	]	
		I	ANGUA	GES.											
								District.	Ráwalpindi.	Attock.	Kahúta.	Murree.	Pindigheb.	Gujar Khan.	Fatebjang.
										1			<u> </u>	<u> </u>	
Hindustán	i-Hind	i	•••	•••	•••		•••	19,530		1	\$ 40	297	254	71	5
Bágri	•••	•••	•••	•••	•••	•••		97	1		•••			•••	
Pan jábi	•••	•••	•••	•••	•••		•••	835,924			5 92,237	44,500	93,256	152,278	112,95
Jatki	•••	•••	•••	•••	•••	•••	•••	4							
ogri	•••	•••	•••	•••	•••	•••	•••	42	1				5	12	•••
Pahári	•••	•••	•••	•••	•••	•••	•••	251		]	5 30			23	•••
Turanián d	lialecta	3	•••	•••	•••	•••	•••	60	1			57	•••		•••
Pashtu	•••	•••		•••	•••	•••	•••	20,940	1	-	18	11	5,804	19	3
Bilochi	•••	•••	•••	•••	•••	•••	<i>,</i>	0			•••		7	•••	•••
Assamese	•••	•••	•••	•••	•••	•••	•••	1				•••	•••		•••
Bengali	•••	•••		•••	•••	•••	•••	354	337			3			•••
Goanese	•••	•••	•••	•••	•••	•••	•••	3							•••
Gujráti	•••	•••	•••	•••	•••	•••	•••	15	153	1					•••
Kashmíri	•••	•••	•••	•••	•••	•••	•••	1,45		47	16	494	7	41	1
Marathi	•••	•••	•••	•••	•••	•••	•••	11	11	•••					
Nipáli	•••	•••		•••	•••	•••	•••	20	19	1		•••			•••
Sindhi	•••	•••	•••	•••	•••	•••	•••	31	24	2		•••		9	•••
Tamil	•••	•••	•••	•••			•••	25	24	•••	4	•••			•••
Arabic		•••	•••	•••	•••		•••	12	9	1					:
Armenian	•••	•••	•••	•••	•••	•••	•••	2	2	•••					•••
Chinese	•••	•••	•••	•••	•••	•••	•••	1		. 1					
Chitrlái an	d Káf	ri	•••	•••	•••	•••	•••	4	2		. 2			}	•••
Persian	•••	•••	•••	•••	•••	•••	•••	1,343	1,303	20	6	6	7	1	•••
ľurki	•••	•••	•••	•••	•••	•••	•••	. 3	3	•••					•••
English	•••	•••	•••	•••	•••	•••		6,877	5,878	591	10	385	10	1	2
Dutch	•••	•••	•••	•••	•••	•••	•••	ę	3	•••	1	3			•••
French	•••	•••	•••	•••	•••	•••		1	2						***
Jerman	•••	•••	•••	•••	•••	•••		7	6			1			•••
			GEAND	Тот	L	•••		887,194	243,141	141,063	92,372	45,772	99,350	152,455 1	13,041

Note.-These figures are taken from Table No. X of the District Census Report, 1891.

Digitized by Google

ix

<u> </u>
•

[ Punjab Gazetteer, Table No. IX,—showing MAJOR CASTES and TRIBES.

	2	8			4	5	6	7	8	9	10	11	12	13	14	15
					TOTAL N	ТУМВВЕ ( 1881.	Census,	TOTAL 2	UMBER ( 1891.	Census,	MALE	s by e Censu	ELIG 5, 181	ion by	tion by	pupulation
					·	[									aluqo	ndnd
		Caste or I	fribe	•										áns.	Proportion per mille of population Census 1881.	Proportion per mille of by Census 1891.
01000	Group.				Persons.	Males.	Females.	Persons.	Males.	Females	Hindu.	Sikh.	Jains.	Musalmáns.	Proport	Propor by C
		Total popu	latio	n	820,512	440,287	371,225	887,194	478,457	408,737	52,464	10,357	595	382,856	1,000	1,000
A.	3	Pathán		•••	36,465	20,666	15,799	39,151	<b>2</b> 1,382	17,769				20,666	44	45
8	1	Jat	•••	•••	47,935	26,752	21,183	23,863	13,762	10,101	1,159	371	6	25,219	58	29
4	1	Rájpút	•••	•••	145,536	76,322	69,214	142,864	75,002	67,862	635	107		75,580	177	155
4	1	Gakkhar	•••	•••	10,667	5,549	5,118	7,714	4,191	3,523		•••	•••	5,549	13	9
4	1	Awán	•••	•••	124,834	65,881	58,953	129,812	<b>6</b> 8,836	60,976			•••	65,881	152	144
1	1	-	•••	•••	25,403	13,695	11,708	35,854	19,382	16,472	156	1		13,538	31	41
\$	2	Sheikh	•••		25,524	14,399	11,125	23,157	12,708	10,449				14,398	31	27
1	1	Mughal	•••	•••	25,169	13,510	11,659	<b>3</b> 3,103	17,175	15,928				13,510	31	36
3	5	Brahman	•••		18,523	10,726	7,797	15,951	9,069	6,882	9,987	730	4		23	19
1	2	-	•••		20,422	11,281	9,141	21,427	11,135	10,292				11,281		23
D	18		•••		11,996	6,486	5,510	13,073	7,032	6,041	165	7		6,314		14
3	8		•••		6,205	3,321	2,884	6,306	3,330	2,976	3			<b>3,</b> 318		7
	14	1	•••	•••	41,135	22,940	18,195				17,039	5,759		142		50
C	14		•••	•••	12,181	7,000	5,181	13,520	7,590	5,921	6,649	499		52		16
	15		•••	•••	41,701	22,359	19,342			154				22,342		
P	25		•••	•••	<b>23,</b> 803	13,718	10,085				•			13,706		31
D	39 30		•••	•••	<b>2</b> 2,052	12,026	9,126		12,429	10,375	1 ·			9,966		26
D	38 38		•••	•••	20,385	11,130	9,255		12,946	11,135				11,121		27
D	23 07		•••	•••	37,001	19,582	17,419		· ·					19,424		41
D	35		•••	•••	8,632	5,218	3,414	-						4,025		11
	19		•••	•••	12,236	6,678	5,558	15,239		7,052	[			6,535		17
D	20 20		•••	•••	22,450	12,673	9,777	23,762	13,035	10,727		1		11,114		27
	28		•••	•••	14,668	7,892	6,776							7,530		18
	24		•••	•••	5,751	3,139	2,612			3,212				2,474		8
	22		•••		6,109	3,360	2,749			3,317		Ì		3,339		
	27		•••	•••	12,381	6,528	5,856		-	6,559		•••		6,481		
D	19		•••	•••	6,523	3,569	2,954		,	3,518		573		455	1	
•	2		•••		•••		•••	48,324		22,963		•••	•••	] <b></b> [		53
	1		•••				•••	18,278		8,703		•••				20
·	1	Khattar	•••					7,798	4,061	3,731		•••				8

Norz.-These figures are taken from Table No. VIII A of the Census of 1881 and Table No. XVI of the Census of 1891.

The second reaction to the second

-

1

### **Rawal**pindi District.]

.

3

Þ

Table No. IX A,-showing MINOR CASTES and TRIBES. \_\_\_\_ Serial No. in Cen. sus Table No. XVI. 2 3 4 5 CASTE OB TRIBE. Persons. Males. Females. 
 38
 Chamár
 ...
 ...
 ...
 ...
 ...
 ...
 ...
 ...
 ...
 ...
 ...
 ...
 ...
 ...
 ...
 ...
 ...
 ...
 ...
 ...
 ...
 ...
 ...
 ...
 ...
 ...
 ...
 ...
 ...
 ...
 ...
 ...
 ...
 ...
 ...
 ...
 ...
 ...
 ...
 ...
 ...
 ...
 ...
 ...
 ...
 ...
 ...
 ...
 ...
 ...
 ...
 ...
 ...
 ...
 ...
 ...
 ...
 ...
 ...
 ...
 ...
 ...
 ...
 ...
 ...
 ...
 ...
 ...
 ...
 ...
 ...
 ...
 ...
 ...
 ...
 ...
 ...
 ...
 ...
 ...
 ...
 ...
 ...
 ...
 ...
 ...
 ...
 ...
 ...
 ...
 ...
 ...
 ...
 ...
 ...</ 1,293 1,590 412 570 1,318 585 756 313 857 511 .... 2,062 2,616 737 764 2,223 1,075 1,268 690 1,539 975 ···· ··· ··· ··· •••• ••• ••• ····

xi

38	Chamár					•••	•••				2,062	1,293	769
. 14	Bania										2,616	1,590	1,026
3	Biloch										737	412	325
2	Ahir										761	570	194
6	Faqír (mis				unspeci			•••			2,223	1,318	
. 37	Qassáb		icous,	œ0.,	unspeer	ncu)	•••	•••	•••	••••	1,075	585	905
	Quesan	···· .	•••	•••	•••	•••	•••	•••	•••	•••	1,070		490
. 42	Jogi and R	awai	•••	•••	•••	•••	•••	•••	•••		1,268	756	512
), 35	Mallah		•••	•••	•••					••• ,	690	313	377
. 14	Khojah			•••	•••		•••			)	1,539	857	682
8.8)	Bhát				•••		··· ·				975	511	464
. 23	Lilári		•••		•••						1,405	769	636
14	Bhábra										960	539	421
46	Bázigar										971	509	
. 47	Nat	•••	•••	•••		•••	•••	•••	•••		198	107	462
38	Kori	•••	•••	•••	•••	•••	•••	•••	•••	•••			છા
		•••	•••	•••	•••	•••	•••	•••	•••	•••	1,616	1,069	547
. 14	Parácha	•••	•••	•••	•••	•••	•••	•••	•••		2,380	1,118	1,262
. 2	Lodha	•••	•••	•••	•••	•••	•••	•••	•••		•••		
. 2	Kurmi				•••	•••					97	64	83
. 38	Jaiswúra			•••							1,564	1,035	529
. 15	Tamboli										86	64	22

Note.-These figures are taken from Table No. XVI of the Census Report, 1991.

### Table No. X,-showing CIVIL CONDITION.

1	2	3	4	5	6	7	8
<b>.</b>		UNM	BRIED.	Ман	BIED.	WIDO	OWED.
	<b>D</b> ETAILS.	Males.	Femalcs.	Males.	Females.	Males.	Females.
Actual figures for religions.	All religions Hindús Sikhs Musalmánð Christians Parsis Jews Other religions	263,935 24,142 7,747 260 226,657 5,115 13  1	166,346 11,518 3,605 137 150,315 764 15  2	188,530 21,130 6,824 186 159,726 637 16 1 1	188,386 10,004 5,935 101 164,762 403 10 1 	25,002 3,274 1,103 48 21,522 43 2 	54,005 6,234 2,266 66 45,386 53 
Distribution of every 10,000 souls of each age.	All Ages- $0-4$ $5-9$ $10-14$ $15-19$ $20-24$ $30-33$ $35-30$ $35-40$ $50-54$ $60$ and over	5,516 0.094 9,020 9,350 7,121 4,527 2,389 1,137 673 465 377 304 236 465	4,073 0,987 9,661 7,108 1,933 418 179 109 82 66 72 59 66 72 59 63 19	3,94) 4 67 622 2,755 5,171 7,009 8,205 8,448 8,448 8,448 8,448 8,449 8,449 8,449 8,449 8,449 8,420 3,200 4,20	4,600 10 330 2,818 7,776 9,012 8,901 8,397 7,374 6,762 5,335 4,832 3,103 2,072	543 2 4 10 124 302 512 658 890 1,050 1,472 1,724 2,411 3,534	1,321 3 9 74 291 570 924 1,495 2,544 3,321 4,593 5,108 6,664 7,861

Nore.-These figures are taken from Tables Nos. YII and YIII of the Census Report, 1891.

.



xìi

••••

[Pu	njab Gazettee	er,

•

ł 1

.

1

			Te	ble	No. XI	l,—shov	ving I	BIRTH	S and		HS.		
		1			2	3	4	5	6	7	8	9	10
					TOTAL BI	RTHS REGI	SIERED.	TOTAL DE	ATHS BEG	STERED.	Torai	DEATES	FROM
	¥	XAB8.			Males,	Females.	Persons.	Males.	Females.	Persons.	Cholera.	Small-pox.	Fever.
1884					19,005	16,544	35,549	9,733	8,635	18,368	1	81	12,650
1995	•••	•••			17,910	16,334	34,244	9,847	8,908	18,755	107	53	12,542
1886		•••	••		17,730	15,576	33,306	9,746	8,719	18,465		164	12,030
1887	•••				17,107	15,030	32,137	11,676	10,455	22,131	348	1,146	14,772
1888		•••		•••	15,377	13,973	29,350	12,089	11,046	23,135	1,221	577	15,909
<b>L889</b>	•••	•••	•••	•••	14,960	12,906	27,866	16,677	16,147	32,824	5	242	27,220
1890		•••	•••		13,900	12,451	26,351	18,367	16,111	34,478	2	59	28,930
1891					15,204	13,478	28,682	13,609	11,952	25,561	388	23	20,280
1892	•••				16,277	14,851	31,128	19,594	18,117	37,711	1,113	476	29,340
1893		•••			13,783	12,642	26,425	12,190	10,677	22,867	1	227	16,033

Norz.-These figures are taken from Tables Nos. I, II, VII, VIII and IX of the Sanitary Report.

			1				2	3	4		6	7
		M	ONIES.				1889.	1890.	1891.	1692.	1893.	Total.
January					<u> </u>	• ·	2,082	4,187	2,375	1,968	 3 <b>,3</b> 26	13,938
February							1,774	2,882	1,853	1,971	2,614	11,094
March			•••		•••		1,403	2,774	1,754	1,796	1,963	9,800
April	•••			•••			1,222	2,245	1,602	1,447	1,548	8,064
May	•••						1,435	2,390	1,963	1,890	1,555	9,233
June	•••	•••			•••		1,624	2,115	2,466	1,038	1,850	9,493
July			•••				1,360	1,640	3,774	1,888	1,268	9,939
August	•••				•••		1,615	2,437	2,351	<b>2</b> ,713	1,392	10,508
Septembe	•			•••	•••		2,776	3,934	1,773	5,303	1,370	15,156
October	•••			•••	•••		4,753	3,777	1,976	7,332	1,779	19,517
November	•••	•••	••••		•••		6,549	3,442	1,878	5,543	2,162	19,574
December		•••					6,141	2,646	1,896	3,022	2,520	17,125
				Fotal			32,824	31,478	25,561	37,711	22,867	153,441

Note.-These figures are taken from the Sanitary Report.

		1				2	8	4	5	6	7
		Monti	8.			1889.	1890.	1891.	1892.	1893.	Total.
January		•••	••••			1,536	3,697	1,891	1,574	2,421	11,119
<b>F</b> ebrn <b>ary</b>	•••	•••	100	•••	•••	1,281	2,437	1,466	1,653	1,866	8,703
March		•••	•••			1,063	2,290	1,345	1,481	1,345	7,524
April	•••			•••	•••	880	1,808	1,280	1,068	1,085	6,121
May	•••			•••		1,063	1,974	1,633	1,315	1,163	7,148
June	•••		•••		•••	1,209	1,743	2,034	1,267	1,001	7,254
July	•••	•••		•••	•••	953	1,331	3,265	1,276	776	7,601
Aagast			•••			1,191	2,028	1,803	1,658	925	7,605
September		•••	•••		••• .	2,332	3,388	1,285	4,002	886	11,893
October		•••		•••	•••	4,228	<b>3,214</b>	1,396	6,275	1,244	16,357
November		•••			•••	5,919	2,864	1,429	4,724	1,530	16,466
)ecember						5,574	2,156	1,453	3,047	1,791	14,021
			Total	•••		27,229	28,930	20,280	29,340	16,033	121,812

### Rawalpindi District.] TABLE No. XI B,—showing MONTHLY DEATHS from FEVER.

Note.-These figures are taken from Table No. IX of the Sanitary Report.

.

**x**iii

### xiv

.

>

-

.

$ \begin{array}{cccccccccccccccccccccccccccccccccccc$		1				2	3	4	б	6	7	8	9
$ \begin{array}{c c c c c c c c c c c c c c c c c c c $						UNBOURI	9 MIND.	Deap M	[UTES,	BLII	rp.	LEPI	B8.
$ \begin{array}{c ccccccccccccccccccccccccccccccccccc$		DET	AILS.										
$ \begin{array}{cccccccccccccccccccccccccccccccccccc$						Malcs.	Females.	Malcs.	Females.	Males.	Females.	Malcs.	Females.
$\begin{array}{cccccccccccccccccccccccccccccccccccc$	Total by	all o	astes			209	130	679	500	827	734	222	103
$\begin{array}{cccccccccccccccccccccccccccccccccccc$								5					
	ván	•••				35	19	108	73	107	99	19	
$\begin{array}{cccccccccccccccccccccccccccccccccccc$	njára							1		1			
$\begin{array}{cccccccccccccccccccccccccccccccccccc$								1					
	1út				•••			2					
$ \begin{array}{c c c c c c c c c c c c c c c c c c c $	loches										2	2	
$\begin{array}{c ccccccccccccccccccccccccccccccccccc$						8					10		
$\begin{array}{c c c c c c c c c c c c c c c c c c c $	amár					1		2			i		
upper and Koli            1  <		•••									27		
$\begin{array}{cccccccccccccccccccccccccccccccccccc$	gi and K	oli			•••			19	1				•••
adira         3       2       3       8       1          kkhar            5        1        8	nobi		•••			2	2	2	5	10	10	1	1
aduria  <		•••	•••										-
$\begin{array}{c ccccccccccccccccccccccccccccccccccc$	duria				•••					1			
$      is with a \  \  \  \  \  \  \  \  \  \  \  \  \$		•••											
$\begin{array}{c ccccccccccccccccccccccccccccccccccc$	iswú <b>ra</b>	•••	•••				2	7	··· ,,				
$i\dot{1}$ $\dot{1}$ <	inwar							11		15			
ahút <t< td=""><td>giand Ri lába</td><td></td><td></td><td></td><td></td><td></td><td> 9</td><td>50</td><td> 34</td><td></td><td> 44</td><td> 13</td><td> 7</td></t<>	giand Ri lába						9	50	34		44	13	7
$\begin{array}{c ccccccccccccccccccccccccccccccccccc$	abut	•••		•••	•••								
$\begin{array}{c ccccccccccccccccccccccccccccccccccc$	anjar							[		1	2		
$\begin{array}{c ccccccccccccccccccccccccccccccccccc$						,	3		18	30		3	
hatík         1 <td< td=""><td>hakha</td><td>•••</td><td>•••</td><td></td><td>•••</td><td>•••</td><td></td><td>1</td><td></td><td>1</td><td>2</td><td></td><td>•••</td></td<>	hakha	•••	•••		•••	•••		1		1	2		•••
astar         1        1       2       8       7       1          lojub          2       1	atík				•••								
$\begin{array}{cccccccccccccccccccccccccccccccccccc$								1					
$\begin{array}{c ccccccccccccccccccccccccccccccccccc$	о <b>јяћ</b>			•••					1				•••
$ \begin{array}{cccccccccccccccccccccccccccccccccccc$	ımhár			•••		6							5
$ \begin{array}{cccccccccccccccccccccccccccccccccccc$	( m)							3	3	2	1		
$\begin{array}{cccccccccccccccccccccccccccccccccccc$	h <b>ár</b>	•••	•••	•••		2	1		11	19	11	2	•••
$\begin{array}{cccccccccccccccccccccccccccccccccccc$	llah										1		
$\begin{array}{cccccccccccccccccccccccccccccccccccc$	niár rási		••• ··•						2	4	1	4	3
$ \begin{array}{cccccccccccccccccccccccccccccccccccc$	ohi'			••		5	3	31	13	33	19	4	1
$ \begin{array}{cccccccccccccccccccccccccccccccccccc$	i			•••					10	15			3
$ \begin{array}{cccccccccccccccccccccccccccccccccccc$	t				_					1			
$\begin{array}{cccccccccccccccccccccccccccccccccccc$	rácha	•••	•••	•••				1	2		3		
$\begin{array}{cccccccccccccccccccccccccccccccccccc$	ssáb										2		
ekh	jpúts					26					113 15		
	ekh	•••	•••		- <b>.</b> j	11	5	8	6	21	15	4	
rkhán 10 6 19 16 22 16 2 4	i	•••	•••	•••		4	71	15 3	8 2	12 6	14 2	4	3

NOTE .- These figures are taken from Tables Nos, XII, XIII, XIV and XV of the Census Report of 1891.

Digitized by Google

### Rawalpindi District.] Table No XIII,-showing EDUCATION.

1 2 3 4 5 MALES. FEMALES. DETAILS. Learning. Literate. Learning. Literate. 36,909 772 (Total ... 9,350 1,650 •• All religions "{Villages ... ••• 313 6,710 20,428 **576** ••• Hindús ... 2,759 14,004 65 3**53** ••• ••• ••• ••• ••• Sikhs 1,310 5,533 43 202 ... ••• ••• ••• ••• ••• 257 Jains ... 43 4 2 ... ••• ••• ... ••• ••• 11,972 311 Musalmáns ... 4,849 394 •••• ••• ••• ••• ••• 5,016 **34**9 Christians 387 684 ••• ••• ••• ••• ••• ••• Parsís ... 2 26 1 15 ••• ••• ••• ••• ••• ••• Other religions 1 ••• ••• ••• ••• ••• 18,491 351 Tahsil Ráwalpindi... 3,269 982 ••• ••• ••• ••• 4,792 149 Attock 1,446 283 " ••• ••• ••• ... ••• 2,019 22 Kahuta 578 65 ., •••• ••• ••• ••• ... 137 Murree ••• ••• 204 981 76 ,, ••• ••• ... " Pindigheb ... 850 3,005 28 82 ••• ••• ••• ••• 21 " Fatchjang ... 971 2,658 53 ••• ... ••• ... .,\_Gujar Khan 4,873 64 1,942 109

XV

•

Norz.-The figures against the upper eight heads are taken from Table No. IX of the Census Report, 1891, and the tahsil figures are taken from Vernacular Register No. 18.

1			2	3	4	5	6	7 -	8	9	10	11	12
				CULTIV	ATED.			UNCULTI	VATED.				cultura-
			Irrig	ated.		ч.				ated.	essed.	lent.	
Yza	8.		By Govern- ment works.	By private individuals.	Unirrigated.	Total cultivated.	Grazing lands.	Culturable.	Unculturable.	Total uncultivated.	Total area assessed	Gross assessment.	Unappropriated ble waste.
				16,937	940,561	957,498		207,847	2,810,640	3,018,497	3,975,985	7,31,744	521,60
873-74				18,070	951,834	969,904		196,877	2,81,0916	3,00 <b>9,</b> 793	3,979,697	7 <b>,2</b> 8, <b>66</b> 8	5 <b>2</b> 0, <b>3</b> 9
.878-79				18,070	951,834	969,904		198,877	2,810 <b>,9</b> 16	3,009,793	3,979,697	7,28,668	520,38
	•••			34,421	1,186,495	1,220,916		316,800	1,622,400	1,939,200	<b>3,160,11</b> 6	7,30,056	290,20
888-89	•••			35,471	1,247,332	1,282,803		272,550	1,680,349	1,952,899	<b>3,235,7</b> 02	9,76, <b>2</b> 01	358,97
892-93				36,334	1,271,017	1,307,351		269,404	1,650,561	1 <b>,919,96</b> 5	3,2 <b>27,</b> 316	9,76,358	352,76
fahsíl Ráwalp	indi			4,863	<b>232,</b> 916	237,779		26,079	224,745	250,824	488,603	2,14,519	45,91
" Attock		j		18,158	177,688	195,846		21,527	197,386	<b>2</b> 18,913	414,759	1,59,524	68,71
,, Kahuta		•••		476	94,623	95,099		15,039	181,613	196,652	291,751	95,392	55,22
" Murree				1,634	85,017	36,651		16,034	112,645	128,679	165 <b>,3</b> 30	13,487	53,50
" Pindig	heb			4,220	<b>276,</b> 108	280,328		125,821	561,609	677,430	967,758	1,14,660	90,58
"Fatchja	ing			6,313	238,890	245,203	•••	39,567	262,616	302,183	547,386	1,56,453	33,56
" Gujar f	Chan			670	215,775	216,445		25,337	119,947	145,284	361,729	2,22,323	5,97

Ą

Norz.-These figures are taken from Tables Nos. VIII and I of the Punjab Administration Report and Revenue Report. The columns 8 and 12 include the area of Forests for the years 1888-89 and 1892-93,

xvi	
-----	--

.

xvi											[P	an
	*		Average assessment in cach estate.	::	430 631	52	. 137	8.¥	7,244	2,183	5,859	607
<b>28-93</b> .	13		Average area in each estate.	::	1,790	879 830	396	008	:	:	:	:
d in 18	13	RAWALPINDI.	Gross area.	: :	8,050 424,482	648 8,730	062	443,500	9,856	4,668	8,074	396
ley stoo	n	TABSIL RAW	Number of holders or shareholders.		13 39,478	2 1,018	8	40,613	129	200	129	20
T as th	10	1	Number of villages.		405	- 8	69	448	. :	:	:	:
NMEN	6		Number of catatos.	: :	408	38	63	\$	:	:	:	:
URE held direct from GOVERNMENT as they stood in 1892-93.	8		Average assessment in each estate.	6,200	373 649	5 <b>4</b> 2	8	674	11,546	23,287	30,821	1,953
from G	2		А чегаде агеа іп сасі Сагаде агеа іп сасі Сагасе.	9,063	2,458	687 575	446	1,690	:	:	:	:
l direct	8	Distraict.	. Втове втев.	 9,063	130,270 2,620,241	16,678 94,973	4,933	2,676,097	57 <b>,</b> 682	63,538	44,403	2,427
LE held		WROLE DISTRICT.	Yamber of holders or shareholders.	 508	409 131,606	149 20,142	".	152,827	201	644	889	8
D				-	24	\$ 38		8				

njab Gazetteer, (P

: : :

3 22,686 19,136

6,765

: : :

: : :

67,667 :

-

1

•

of TENU		
Varieties (		
-showing		
XV,		
No.	,	
Table		
	•	1

		Average area in each					Ĺ									
8	WBOLE DISTRICT.	Gross area.	9,063	130,270 2,620,241	16,678 94,973	4,932	2,676,097		-	57,682	63,538	44,493	2,427	35	168,174	212,606
2	WEOLE ]	Уптрего! ројдега ог врагеројдега.		409 131,608	149 20,142	۳.	152,827			201	644	686	8	16	1,637	27,273
•		Mumber of villages.	ר :	53 1,447	165	Ħ	1,703			:	:	:	:	:	:	:
8		Number of estates.	ר ו	53 1,447	28 18	п	1,702			:	:	:	:	:	Ŧ	:
99		Texule.	<ol> <li>Zamíndári</li> <li>Pattidárn and Bhayachára</li> </ol>	<ol> <li>Zamfndári</li> <li>Pattidári and Bhayachára …</li> </ol>	<ol> <li>Zamíndári</li> <li>Pattidári and Bhayachára …</li> </ol>	Leases from Government without right of ownership.	Total	ADDENDA.	AHoldings included in the above, held wholly or partially free of revenue, siz.:	In perpetuity free of conditions	subject to conditions	r lives û	At pleasure of Government	Up to the time of Settlement	Total of these holdings	ands included in the above of which the ownership is encumbered by usufructuary mortgages.
1		Description of vil- larges according to revenue paid by them.	Villages paying Rs. 5,000 to Rs. 50,000.	Villages paying Re. 100 to Rs. 5,000.	Villages paying less than Rs. 100.				AHoldings included in the free of revenue, viz. :-	1. In perpetu	2. Ditto	3. For life or lives	4. At pleasur	5. Up to the t		BLands included is encumbered

Nors.--These figures are taken from Revenue Administration Report Statement No. XI and the taheil figures, from office copy of Rawalpindi District Office.

٠ •

Digitized by Google

### Rawalpindi District.]

-

	1	
à.		
m		
ti-		-
no		
ĭ		ŀ
ģ		
<b>G</b>		ŀ
8		
ця,		
<b>H</b>		ľ
i i i		
ğ		
r stood in 1892-9:		-
Þ	1	
they		
- <del>1</del> -2-		
3.8		
EH		
Z		
8		•
2		
S		
3		
<b>DVERNMENT</b>		
Q	1	
G		
Ä		ľ
ä		l
	1	

٠

۸

4

		4	15	16	17	18	19	20	21	23	23	24	25	26
	,				TAHSIL ATTOCK	ATTOCK.					Танып Канита.	KAHUTA.		
Description of vil- lages according to revenue paid by them.	TENTER.	1	Number of estates.	Ramber of villages.	Number of holders, shareholders,	Gross area.	Ачетяде ягея іл сасh езгаге.	Average assessment in each estate.	Zumber of estates.	Number of villages.	Number of holders or shareholders.	Атовя атеа.	Ауегаде агеа іл еасh Алагае.	А verage assessment in each estate.
Villages paying Rs. § 1. 5,000 to Rs. 50,000. § 2.	<ol> <li>Zamíndári</li> <li>Pattidári and Bhayachára</li> </ol>	11	:		508	9,083	9,083	6,200	11	: :	11		::	::
Villages paying Rs. [100 to Rs. 5,000.	<ol> <li>Zamíndári</li> <li>Pattidári and Bhayachára</li> </ol>		14	14	288 9,225	31,081 306,668	2,220 1,823	466 824	. 172	2 172	6 23,123	1,571 215,357	786.	588 528
Villages paying [1. less than Rs. 100. [2.	<ol> <li>Zamíndári</li> <li>Pattidári and Bhayachára</li> </ol>		1		14	244	244	20	6 52	6	35 2,273	1,557 17,987	260 346	53 59
	Leaases from Government without right of ownership.	_	:	:	:	:	:	:	1	1	1	50	50	16
	Total	:	194	194	10,035	347,076	1,789	822	233	233	25,438	236,522	1,015	409
P.	ADDENDA.		1	1								-		
AHoldings included in the above, held free of revenue, viz .:-	in the above, held wholly or partially viz.:-	Ally										•		
1. In perpetuity	1. In perpetuity free of conditions		:	:	:	:	:	:	:	:	:	:	:	:
2. Ditto	subject to conditions		:	:	26	15,911	:	4,872	:	:	241	8,803	:	5,968
3. For life or lives		-	:	:	147	9,363	:	9,542	:	:	101	2,347	:	2,626
4. At pleasure of	At pleasure of Government	:	:	:	78	926	:	1,123	:	:	:	:	:	:
6. Up to the time	Up to the time of Settlement	:	:	:	10	63		Q	63	:	61	9	:	
	Total of these holdings		:	:	256	26,252	:	15,542	:	:	344	11,156		8,600
BLands included in the above of which	ands included in the above of which the ownership			:	2,997	15,313	:	:	:		3,580	5,661	:	:

**xv**ii

.

### Table No. XV,-showing Varieties of TENURE held direct

Digitized by Google

<b>1882-93—</b> continued.
'n.
tood
they s
88 1
GOVERNMENT
B
£
direct
p

,	, i	I	<b>A</b> 3 <b>-</b>	en ~	•	1~	1						0 6	•	et 1
	Ачетяко авеевашени Ачетако авеевашени іп еасп евсако.	::		229	*	831			1,560	4,674	2,44	1	;	8,707	
	Атегаде агея іп сасд енгасе.	: :	3,630 7,114	180 746	458	6,330			:	:	:	:	:	   :	
DIGREB.	. Ватев.	::	36,300 825,245	377 2,085	2,289	867,205			37,704	448	1,574	13	;	39,734	78.584
AESIL PIR	Number of bolders or sharebolders.	::	67 13,422	5 100	49	13,509			1	36	19	69	:	8	3.163
F	Number of villages.		10 116	614	22	137			:	:	:	:	:		-     
	Number of estates.	: :	10 116	C) -7	9	137			:	:	:	:	:	   :	
	Агегадо авяеватен ін еаср евгаце,	: 1		8	:	132	   		162	186	1,330	:	:	1,678	
	Ауегаде агеа ідеась багасе.	::	 1,688	<b>327</b> 665	:	1,006	 		:	:	:	:	:	:	
URBEE.	Gross area.	: :	75,969	1,959 33,805	:	111,823			420	176	2,286	:	:	2,891	1.392
TABSIL M	Number of holders or shareholders.	::	7,832	2,047	:	10,818			38	37	23	:	:	101	88
	Zumber of villages.	::	: 3	8 61	:	102			:	:	:	:	:	:	
	Number of estates.	::	45	6 61	:	102			:	:	:	:	:		
·	·	::	::	::	hout	:		CIBILITY I	:	:	:	:	:	:	shin -
		iára.		 ÁTA	at wit	:		or par	:	:	:	:	:	:	отпегарір
		ayach	•yach	 ayach	rnmer	otal	1	Ϋ́	:	SU	:	:	:	ngs	e
		d Bh	i.i. d Bhe	d Bhe	Gover rship	Ĕ			8UC	ditio	:	:	:	holdi	rhich
	i L	lári ri an	lári ri anu	lári ri an(	) mc		DA.	re, ne	nditic	o con	:	lent	ment	hese ]	of w
		umínd uttidá	umínd uttidá	ımfnö ıttidá	fr t of c		EN.	0 8 000	of co	ject t		ternn	Settle	l of ti	vbove
		L Za	L. Za . Pa	L Za	, Leasei righ		DD		7 free	dua	es	f Gov	le of	Tota.	BLands included in the above of which th
· ·		13. 0. 22	18. 	<u>تت</u> «۲			Υ.	uriea viz. :-	ecuity	0	or liv	iure o	te tim		ed in
	of vi rding n. n.	ing R 50,00	ing H 5,000.	oayin 48.10				anue,	perp	Ditt	r life	pleas	to th		nclud
	ption accc there	s pay to Re	s pay Rs.	han				f reve	п.		Fo.	At	dn		ada i
	acri aces by by	0.0 0.0	lage UU ti	lage 258 t					1	01		4	NŐ.		I.a.I.
	TAESIL MURREZ. TAESIL PLEDIGEES.	Хитрег of villeges. Хитрег of villeges or врагероідегь, с Ачетаке агеа іп сасб векаке, митрег of cestates. Хитрег of cestates. Китрег of villages. Стова агеа. Ачетаке атеа іп сасб влагероідегь ог сезtates. Стова агеа. Стова агеа.	<ul> <li>Average area in each</li> <li>Sumber of villages.</li> </ul>	2     2	2.       5. <td< td=""><td>The second set alores       Number of estates.         i       i       Number of villages.         i       i       Number of bolders.         i       i       Number of villages.         i       i       Number of villages.</td><td>Image: Second second</td><td>Average area       Number of estates.         Image: set set set set set set set set set set</td><td>Tage       Number of estates.         Tage       Image: Second setates of the set</td><td>Tase: Indext     Number of estates.       Indext     Indext       Indext     Indext</td><td>Tatil         Mumber of estates.           Image: Second second</td><td>Tate:       Mumber of estates.         International internationaly internatinternatinternational internatinternational internationa</td><td>Tate:     Number of estates:       iii iiii iiiiiiiiiiiiiiiiiiiiiiiiiiii</td><td>Tatel:         Mumber of estates:           i</td><td>Tate:       Number of villages.         i&lt;</td></td<>	The second set alores       Number of estates.         i       i       Number of villages.         i       i       Number of bolders.         i       i       Number of villages.         i       i       Number of villages.	Image: Second second	Average area       Number of estates.         Image: set set set set set set set set set set	Tage       Number of estates.         Tage       Image: Second setates of the set	Tase: Indext     Number of estates.       Indext     Indext       Indext     Indext	Tatil         Mumber of estates.           Image: Second second	Tate:       Mumber of estates.         International internationaly internatinternatinternational internatinternational internationa	Tate:     Number of estates:       iii iiii iiiiiiiiiiiiiiiiiiiiiiiiiiii	Tatel:         Mumber of estates:           i	Tate:       Number of villages.         i<

•

.

1

;

lel
E
UB
NI
F
5
iea
iet
۲BJ
50
Wi
ho
Ĩ
Ę
2
й
ble
[at
-

Digitized by Google

	39	40	41	42	<b>5</b>	4	\$	<b>\$</b>	4	8	\$	3
	-	5	TABSIL GUJAR KEAN	AR KEAN.					TABIL FATERJANG.	TEJANG.	-	
Description of vil- lages according to revenue paid by them.	.solalas lo redmin	Number of villages.	Иитрег of bolders or врагероіdегя.	Gross area.	А четаке атеа іл еасіл евеле.	Ателяде язееванси in each евсясе.	Number of estates.	Number of villages.	Number of holders. shareholders.	Gross ares.	Ауегяде агея ід саср баса,с.	Juomeseese oraron in each estere. IBLLICI · ]
Villages paying Ra. [1. Zamindári 6,000 to Ra. 60,000. [2. Pattidári and Bhayachára	::	::	::	::	::	.11	::	::	11	::	11	1:
Villages paying Rs. [1]. Zamfndåri 100 to Ea. 5,000. [2]. Pattidari and Bhayachára	362 362	362 362	8 21,965	7,826 314,735	3,913	115 610	20	172	27 16,563	44,533 467,805	2.222 2,082	306 870
	5 14	14	48 13,720	7,173 26,158	1,434	<del>9</del> 8	20.70	20.00	82	5,064 4,874	1,013	31 75
Leases from Government without right of ownership.	:	:	I	:	:	;	ø	n	ຄ	1,803	601	206
Total	383	363	35,741	355,692	828	580	122	202	16,683	514,079	2,506	783
ADDENDA.												
AHoldings included in the above, held wholly or partial- ly free of revenue, viz.:												
1. In perpetuity free of conditions	:	:	11	219	:	305	:	:	16	9,475	;	2,206
Ditto subject to conditions	:	:	<b>80</b>	214	:	152	:	:	27	33,433	:	5,252
3. For life or lives	:	:	8	240	:	2,530	:	:	164	20,006	i	6,468
4. At pleasure of Government	:	:	:	:	:	:	:	;	20	1,043	:	306
Up to the time of Settlement	:	:	4	21	:	31	:	:	63	ø	;	I
Total of these holdings	:		18	128		3,018	:	:	214	64,562	:	14,313
BLands included in the above of which the ownership		:	5.967	20.860					9 975	01 200		

### Rawalpindi District.]

xix .

\_ \_\_\_\_

٠

\*

4

	f.											•				
- n=		Number of villages.	::	2 362	5 14	:	363			:	:	:	:	:	:	:
39		Number of catatos.		362 362	5 14	:	383	 		:	:	:	:	:		
			::	::	::	without	:		urtíal-	:	:	:	:	:	Ξ.	ownership s.
			: g	: g	ia.		:		or pa	:	:	:	:	:	:	OWDC 8.
		_		 yach	ayach	Government nership.	Total		tholly	:	8U(	:	:	:	ings	h the torace
		Тен све.	l Bbs	d Bbs	d Bh	iover rship	F		eld w	long	nditic	I	:	<b>4</b> 4	blod	which
		E E	lári ri an	dári kri an	dári Íri an	from G		V Q	ove, b	ondit	to C0	:	ment	lemen	these	ve of tuarv
			Zamfndári	Zamíndári Pattidári and Bhayachára	Zamíndári Pattídári and Bhayachára			A D D E N D A	AHoldings included in the above, held wholly or partial- ly free of revenue, riz.:	In perpetuity free of conditions	subject to conditions	:	At pleasure of Government	Up to the time of Settlement	Total of these holdings	-Lands included in the above of which the is encumbered by usufructuary mortoage
			{1. Z 2. F	51. Z		Leases right		A D	oldings included in the y free of revenue, viz.:-	ity fre	5	lives	e of G	time o	Ĥ	ands included in the above of which the ( is encompered by usufructuary mortgages
		ים 		-	_			-	nclude rever	rpetu	Ditto	For life or lives	easur	the f		luded
		Description of vil- lages according to revenue paid by them.	Villages paying Ra. 5,000 to Rs. 50,000	Villages paying Rs. 100 to Rs. 5,000.	Villages paying less than Ra. 100.				ngs i ree of	In pe	н	For l	At pl	Up ti		ls inc
		rriptio es acc event by th	ces p	ro Be	r Ba				Holdi ly fi		~	°,	4	5.		Land is e
		Derc lage to r	Villa,	Villa 100	Ville tha				Α							ц Ц

Digitized by Google

XX

•

•

# Table No. XVI,-showing the CULTIVATING OCCUPANCY of LAND as it stood in 1892-93.

640,264	361,120	5,335 25,586.	142,840	66,022 39,361	4,932	1,298,136	Агеа.	TOTAL OF THE DISTRICT.	1
235,048	125,116	4,381	29,337	28,917 27,898	5,183	411,134	.ядаіblod 10 тэdmuN	TOTAL DIST	
147,176	90,445	736	47,085	5,54( 2,435	240	242,710 95,294	Area.	SIL IANG.	
31,821	23,113	327 295	5,413	1,401	81	51,060 19,158	Number of holdings.	TAHSIL FATEHJANG.	
49,807	23,680	1,464	3,115	17,047	428	216,107 165,872	Area.	CHAN.	
34,533	22,021	1,218	1,704	6,916 1,504	474	75,750 40,743	Number of holdings.	TAHSIL GUJAR KHAN.	•
164,185	112,730	307	38,978	11,352 586	813	277,769	Area.	HEB.	
26,852	18,380	30	4,763	2,934 517	216	40,221	Number of boldings.	TAHSIL PINDIGHEB.	D
20,168	7,234	368	1,296	188 6,397	1,155	36,225 14,902	Å16a.	IL BE.	
11,332	4,155	160 2,346	809	321	395	22,607 10,280	Number of holdings.	TARSIL	0
29,294	10,216	1,016 1,569	2,047	12,913 1,533	393	94,352 64,665	Δrea.	IL TA.	
101,01	7,657	1,000	1;377	6,940	710	45,049 25,238	Number of holdings.	TARSIL KARUTA.	4
137,017	61,781	668 13,164	36,145	5,693	1,001	194,681 56,663	Area.	II. K.	
59,841	19,619	638 10,267	9,663	3,342	1,204	77,131 16,086	vagaiblod to rodanny.	TAHSIL ATTOCK.	0

ī

1

٨

.

SIL		Агеа.	236,292	142,773	902	13,280 5,949 14,174	776 3,404 55,025	92,617
TAHSIL RAWALPINIL	-	Vumber of holdings.	99,316	46,245	1,503	7,063 3,670 5,608	810 2,146 32,271	51,568
1 1	-	DETAILS	Total cultivated area	Area cultivated by owners	Area cultivated by tenants free of rent or at nominal rent	With right Paying at revenue rates, with or without malikina of occu-Paying other cash rents pancy. Paying in kind, with or with-	W it hout With or with or without malikana right of Paying at revenue rates, right of Paying other cash rents occupancy. Paying in kind, with or with out an addition in cash	Total held by tenants paying rent

Digitized by Google

Rawalnindi	Dist	rict ]	
	Rawalnindi	Rawalnindi Dist	Rawalpindi District.]

1

2

	District.]											
AREA.	.бэлядітін П		51 ten	BOF. FO2	00,2/2	Ine'n.	000'11	21 352,836			5,211	23,961 52,339
	. Гаті дағесі.			1176	1,110	200		8,284	1		16	1,625 22,272
ABEA.	Unirrigated.		88 571	4 981	1 95.4	16		89,122			136	300 1,598
Φ	Irrigated.		1.301				9	1,323			:	00 664
ABEA.	Unitrigated.		23.494					23,494	Í	1 tes	1 56.	2,698
V	Irrigated.	;	195	. :	:	:	:	195	Ì		8	395
AREA.	Unirrigated.	:	24,503	38,663	41,030	6,723	1	110,919	Ì	303	227	126
▼ .	Irrigated.	:	933	622	255	1	:	1,811	Ì	4	10	20
ABEA.	.bətagirrinU	:	4,059	49	1,544	1,281	:	6,933		361	4,581	4,951
4	Irrigated.	:	191	10	51	49	;	301	İ		104	314
AREA.	Unirrigated.	;	8,011	90	1,950	19	15	10,117		1,012	1,562	2,489
A	Irrigated.	-1	88	;	10	:	1	33	İ	4	1-	61
AREA.	Unitrigated.	:	14,126	12,762	21,913	9,402	9	58,209	İ	599	11,804	33,999
	Irrigated.	:	2,359	533	641	36	~~~~~~~~~~~~~~~~~~~~~~~~~~~~~~~~~~~~~~~	3,572	Ì	69	1,360	20,305
ABEA.	Unirrigated.	15	46,705	4,427	2,810	85	:	54,042	1	769	3,323	6,478
4	Irrigated.	• 1	106	11	9	65	:	. 983	Í	N	81	652
DETAILS.		[ 1. Zabti rents	2. Half produce or more	3. Two-fifths and less than half	Rents in { two-fifths	5. Less than one-third	6. By fixed amount of pro- duce ,	7. Total area under rents		7 S. Total paying at rere- nue rates with or without malikana	Cash rents { 9. Total paying other cash rents	10. Total cash rents paid on Larea entered in 9

xxi

xxii						[ Punj	ab Gazet	teer,
	c		Average yearly in- come.	Ba.	9,757	7,480	1,802	
	8		Under De- puty Com- missioner.	Acres.	166,028	62,098	10,083	vely.
	7	REMAINING	Under other Departments.	Acres.	2,384	2,384	1,582	1692-93, respecti
TABLE No. XVII,—showing GOVERNMENT LANDS.	9		Uncultivat- Under Forest Under other ed. Department. Departments	Acres.	120,951	273,690	336,898	NorsThese figures are taken from Tables Nos. 1X and XXII of Revenue Administration Report for 1885-98 and 1892-93, respectively.
ERNMEN	5	ACRES HELD UNDER CUL- TIVATING LEASES.	Uncultivat- ed.	Acres.	:	, 534	3,131	nistration Repor
wing GOV.	4	ACRES HELD TIVATING	Cultivated.	Acres.	1,057	1,057	1,801	Revenue Admi
ΚVII,—sho	ø		Total acres.	Acres.	290,420	339,763	353,495	IX and XXII of
BLE Nº. 1	8		No. of estates.	Acres.	69	÷	:	m Tables Nos.
TA					:	:	:	aken fro
					:	:	:	
			.:		:	:	:	bese figu
	-		Y BAB.		ict, 1881-82	1885-86	1892-93	N011TT
					Whole District, 1881-82	Ditto	Ditto	
								Digitized by $G($

٠

,

•

,

Rawalpindi District. ] Table No. XVIII,—showing FORESTS for 1892-93.

		1					2	3	4	5
							ABE	A IN SQUARE M	ILES.	
	Nai	ma ol	f Fore	st.			Reserved.	Protected.	Unreserved.	Remarks.
(Márgalla   Bannigala	 	<u> </u>	 				473			
Bannigala	•	•••	•••	•••	•••		1			
Thamaira	•••	•••	•••	•••	•••		51	•••		
Maira		•••	•••	•••	•••	•••	2			
Pind Ránj Adiála		•••	•••	•••	•••	•••	•••	••	3	
Dhamiál	•••	•••	•••	•••	•••	•••				
Takht Pa			•••	•••	•••	•••	•••		31	
Lohi Bhir				•••					11	
LTopi									ī	
-									-	
Attock Kherimár Kawagari		•••			•••				7	,
Kherimár							3 g			,
(Kawagari	l	•••	•••	•••	•••	•••	5			
<b>(Kamra</b>				•••			31		·	
Danohi							3			

xxiii

		•• •••			•••	•••				
	Bhangál .		•••	•••		••	2		•••	
	Baga .			•••			ī			
							ī			
			•••	•••	•••	•••				
	Salanga .			•••		•••	ŧ	1		
	Ghila Chera	ah					7			
	Sana				•••			•••		
	Sang .		•••	•••	•••		41			
	Keral .			•••			81			
	Manag						2			
	Wheeler	••• ••		•••	•••	•••			•••	
	Khuian .	••• •••		•••				1	•••	
	Solambar .						à			
	1/ · · ·									
				•••	•••	•••	1			
				•••			3			•
	Panjar .				•••	•••	• • •			
	Contrate on						2	•••		
		•••		•••	•••	•••				
				•••		•••	1	1	1	
	Palah .						-1			
	Ter				•••	•••	i I		•••	
	1000		•••	•••	•••	•••	1 <del>1</del>			
	Beor Khalo	ı		•••			2	1		
	Javand .						31			
	1 37 - 1				•••	•••		•••	•••	
		•• •••		•••	•••	•••	1			
	Banáhil .			•••			3			
-	Th - 12 1-									
Кадита.	TT- make			***	***	***	11		•••	
ь			•••	•••				1		
Ħ	Parindla .			•••				1 11		
	(1) and						•••			
<b>M</b>				•••	•••	•••		1		
	Dhamnuta.	•• •••	• •••					1 1		
	Talhetar .		•••					11		
	Pirphirián						•••	1 33		
		•••	•••	•••	•••	•••		1	•••	
	Chajuian .							2		
	Kolián Cha	kla	•••					4		
	D1- 11-			•••		•••	•••			
			•••	•••	•••		•••	1	•••	
			•••		•••			1		
	Panathi .							1 12 .		
	I Moniand			•••	•••			1 1		
	The second () -	•• •••		•••				1		
	Pharwala	•• •••	•••					1		
	Pharwála .	•• ••	•••	•••	•••	···· •··		11		
	Pharwála	·· ··	•••	···· ···	··· ···	 	•			
	Pharwála Hanesar Kanand	••••••	•••	•••	•••	···· •··				
	Pharwála Hanesar Kanand Suheri	·· ··	•••	···· ···	··· ···	 	•			
	Pharwála Hanesar Kanand Suheri	••••••	··· ···	••• ••• •••	··· ··· ···	•••	• • • • • • • • • • • • • • • • • • •			
	Pharwála Hanesar Kanand Suheri Janáthal	••••••	··· ··· ···	••• ••• ••• •••	•••		•		 	
	Pharwála Hanesar Kanand Suheri Janáthal Seri	•••••••		••• ••• •••	··· ··· ···	•••	• • • • • • • • • • • • • • • • • • •			
	Pharwála Hanesar Kanand Suheri Janáthal Seri Dodhli Mato	······································		••• ••• ••• •••	•••		• • •			
	Pharwála Hanesar Kanand Suheri Janáthal Seri Dodhli Mato Thoa	······································		···· ···· ····	···· ···· ····		•			
	Pharwála Hanesar Kanand Suheri Janáthal Seri Dodhli Mato Thoa	······································		···· ···· ··· ···	···· ···· ···· ····		•			
	Pharwála Hanesar Kanand Suheri Janáthal Seri Dodhli Mato Thoa Bhala Khar			···· ···· ····	···· ···· ····		•			
	Pharwála Hanesar Kanand Suheri Janáthal Seri Dodhli Mato Thoa Bhala Khar Thuthur	······································		···· ···· ··· ···	···· ···· ···· ····		•	12		
	Pharwála Hanesar Kanand Suheri Janáthal Seri Dodhli Mato Thoa Bhala Khar Thuthur			···· ···· ···· ····	···· ···· ···· ····		•	12		
	Pharwála Hanesar Kanand Suheri Janáthal Seri Dodhli Mato Thoa Bhala Khar Thuthur Ráj Dhani	······································		···· ···· ···· ····	···· ··· ··· ··· ···		•	12		
	Pharwála Hanesar Kanand Suheri Janáthal Seri Dodhli Mato Thoa Bhala Khar Thuthur Thuthur Ráj Dhani Bhaogarh			···· ···· ···· ····	···· ···· ···· ····		•	12		
	Pharwála Hanesar Kanand Suheri Janáthal Seri Dodhli Mato Thoa Bhala Khar Thuthar Ráj Dhani Bhaogarh Khad	······································		···· ···· ···· ···· ···	···· ···· ···· ···· ···		•	12		
	Pharwála Hanesar Kanand Suheri Janáthal Seri Dodhli Mate Thoa Bhala Khar Thuthur Ráj Dhani Bhaogarh Khad				···· ··· ··· ··· ··· ···	··· ··· ··· ···	•	12		
	Pharwála Hanesar Kanand Suheri Janáthal Seri Dodhli Mate Thoa Bhala Khar Thuthur Ráj Dhani Bhaogarh Khad			···· ···· ···· ···· ···	···· ···· ···· ···· ···		•			
	Pharwála Kanand Suheri Janáthal Beri Dodhli Mato Thoa Bhala Khar Bhala Khar Ráj Dhani Bhaogarh Khad				···· ··· ··· ··· ··· ···	··· ··· ··· ···	•	12		
	Pharwála Hanosar Kanand Suberi Janáthal Seri Dodhli Mathal Seri Bhala Khar Thothur Ráj Dhani. Bhaogarh Khad Chanam				···· ···· ···· ···· ···· ···		•	121		
	Pharwála Hanosar Kanand Suberi Janáthal Seri Dodhli Mato Thoa Bhala Khar Ráj Dhani Bhaogarh Khad Chanam				···· ···· ···· ···· ····		•			
	Pharwála Hanosar Kanand Suheri Janáthal Seri Dodhli Math Beals Khar Thuthur Thoa Bhals Khar Thuthur Ráj Dhani. Bhaogarh Khad Chanam Gainthal Burban				···· ···· ···· ···· ···· ···		•	121		
i	Pharwáia Hancsar Kanand Suberi Janáthal Seri Dodhli Mato Thos Bhala Khar Bhala Khar Chanam (Gainthal Burban Masat				···· ···· ···· ···· ····		•			
BL,	Pharwáia Hanesar Kanand Suberi Janáthal Seri Dodhli Mat Thoa Bhala Khar Thuthar Ráj Dhani. Bhaogarh Khad Chanam (Gainthal Burban Masot Kohati				···· ···· ···· ···· ···· ····		•			
321,	Pharwála Hanesar Kanand Suberi Janáthal Seri Dodhli Matt Hos Bhala Khar Thuthur Ráj Dhani. Bhaogarh Khad Chanam (Gainthal Burban Kosti Kosti				···· ···· ···· ···· ····		*         			
1222.	Pharwáia Hancsar Kanand Suberi Janáthal Seri Dodhli Mato Thoa Bhala Khar Chanam Khad Chanam Gainthal Burban Masot Kohati Birgraon						•         			
UBBB.	Pharwála Hanesar Kanand Suberi Janáthal Seri Dodhli Mato Thoa Bhala Khar Ráj Dhani Bhaogarh Khad Gainthal Burban Masot Kohati Birgráon Pauriáa				···· ···· ···· ···· ····		• •     			
Muzzz,	Pharwáia Hancsar Kanand Suberi Janáthal Seri Dodhli Mato Thoa Bhala Khar Chanam Gainthal Gainthal Burban Kohati Birgráon Patriáta Charinan						•         			
MUBBES,	Pharwáia Hancsar Kanand Suberi Janáthal Seri Dodhli Mato Thoa Bhala Khar Thuthar Ráj Dhani. Bhaogarh Khad Chanam Gainthal Burban Masot Kohati Birgráon Patriáta Cubanina						• •     			
Muzzzz,	Pharwála Hancsar Kanand Suberi Janáthal Seri Dodhli Mato Thoa Bhala Khar Bhala Khar Chanam Gainthal Burban Masot Kohati Birgráon Patriáta Charinan Kachut						• •     			
MURRE,	Pharwála Hancsar Kanand Suberi Janáthal Seri Dodhli Mato Thoa Bhala Khar Bhala Khar Chanam Gainthal Burban Masot Kohati Birgráon Patriáta Charinan Kachut						• •     			
Muzzz,	Pharwála Hancsar Kanand Suberi Janáthal Seri Dodhli Mato Thoa Bhala Khar Bhala Khar Chanam Gainthal Burban Masot Kohati Birgráon Patriáta Charinan Kachut						• •     			

Digitized by Google

### xxiv

[Punjab Gazetteer, Table No. XVIII,-showing FORESTS-concluded.

7

,

		1					2	3	4	5
							ABEA	IN SQUARE M	TL <b>1</b> 5.	
N	WE O	T F	OBEST.	•			Reserved.	Protected.	Unreserved.	REMARKS.
Daleh							12			ويربعانين ويوريون الالمالية
		•••	•••	•••	•••		13			
	•••	••••		•••			2			
Samli Behr	amal				•••	•••	2			
Chaka .	••	•••	•••	•••	•••	•••	I		· ···	
I and		•••	•••	•••						
Chenwig .	••	•••					1			

	Kalha Ba Mangal	sand	••••	•••	•••	····		2 1# 44			
	Khatar	•••	•••	•••	•••	•••	•••	4			
	Kharatián Thun		•••					ī		•••	
	Dewal	•••							1	•••	i
	Aucha				•••	•••	•••		1	•••	1
	Khanitak	•••	•••	•••	•••	•••	•••	•••	i î	•••	
	Potha	•••	•••	•••	•••	•••			4		1
ď.,	Pael Ghoi	•••							24		
id.	Kaseri								÷,		
cļa	Dhar	•••	•••	•••	•••	•••		•••			
Muzzz-concluded.	≺ Ghora Ga	li	•••	•••	•••	•••		•••			
ĭ	Bara Hota Hokra Ke		•••	•••		•••					
÷.	Chujana 2		•••					•••	3	•••	
	Jawa										
5	Dhirkot		•••	•••	•••	•••	•••	•••	Ĩ,		
2	Bagla		••	•••	•••	•••		•••	1		-
	Phapril	•••	•••			•••			1 1		
	Saneo Nandkot	•••	•••						3		1
	Karlot Sa	lgráon				•••		•••	2) 1		
	Salkhetar			•••	•••	•••			î.		
	Juma	•••	•••	•••	•••	•••	•••		1 1		
	Anguri	•••	•••	•••	•••	•••			1		
	Bhamrot Darnoian	•••	•••					•••	1	•••	
	Balaura				•••	•••		•••	12 1 22		
	Badnian			•••	•••	•••		•••	24	•••	,
	Ariári	•••	•••	•••	••••	•••		•••	1		
	Samli	•••									
								•••	1	•••	
	Ambani	•••	•••	•••	•••	•••	 		19	··· ···	
	Ambani Chama	•••						•••	ł		
	Ambani Chama	 ta	•••		 		···· 	 145 <del>]</del>	<b>1</b> 		
	Ambani Chama Kála Chit Narián (I	 ta 'rap)		•••	•••	 	 	•••	ł	 4 <del>1</del> 12	
	Ambani Chama Kála Chit Narián (I Makhad	 ta (rap)	····	•••	 	  	···· 	 145 <del>]</del> 	* 	 4 <del>1</del> 12	
	Kála Chit Chama Kála Chit Narián (T Makhad Maira Na Utroan Ja	had		•••		 	••• ••• •••	 145 <del>1</del> 	***	 4 <del>1</del> 12	1
	Ambani Chama Kála Chiti Narián (1 Makhad Maira Nai Utroan Ja Dhok Znil	had	····	 	 	···· ··· ···	···· ··· ··· ···	 145 <del>]</del>  	*	 41 12	1
	Ambani Chama Kála Chiti Narián (1 Makhad Maira Na Utroan Ja Dhok Znil Goki	ta (rap)  had ngla a	···· ···· ····	····	····	···· ··· ···	····	 145 <del>]</del>  	*	 41 12	
Э.	Ambani Chama Kála Chiti Narián (T Makhad Maira Nal Utroan Ja Dhok Znil Goki Tora-bera	ta Trap) had ngla a	···· ····	····	····	···· ··· ···	····	 145 <del>]</del>  	*	 41 12	
EEB.	Ambani Chama Kála Chiti Narián (1 Makhad Maira Nal Utroan Ja Dhok Znil Goki Tora-bera Saulián	 rap)  had ngla a 	···· ···· ····	····	····	···· ··· ···	····	 145 <del>]</del>  	•	 41 12	
ightb.	Ambani Chama Kála Chiti Narián (T Makhad Maira Nal Utroan Ja Dhok Znil Goki Tora-bera	ta Trap) had ngla a	····	····	····	···· ··· ··· ···		 145 <del>1</del>   	•	 41 12	•
eres.	Ambani Chama Kala Chiti Narian (1) Makhad Maira Nal Utroan Ja Dhok Znil Goki Tora-bera Saulián Chiti Guliál Mari	in in in in in in in in in in in in in i	····	····	····	···· ··· ··· ···		145 <del>1</del>	•	 41 12	
Pirdigues.	Ambani Chama Kála Chiti Narián (1 Makhad Maira Nal Utroan Ja Dhok Znil Goki Tore-bera Saulián Chiti Guliál Mari Jabhi	 ta (rap) had ngla a   	····	···· ··· ··· ··· ··· ···	····	····		 145 <del>1</del>   	•	 41	
Pirdigues.	Ambani Chama (Kála Chiti Narián (I Makhad Maira Nai Utroan Nai Utroan Sai Goki Tors-bera Saulián Chiti Guliál Mari Jabhi Tawin	 ta (rap) had ngla a   	····	···· ··· ··· ··· ··· ···	····	····		 145 <u>+</u>   	•	 4 13 7 3 3 4 3 4 3 4 7 5 12 26 6 13 4 13	
PINDIGHEB.	Ambani Chama Kála Chiti Narián (T Makhad Maira Nal Utroan Ja Dhok Znil Goki Tora-bera Saulián Chiti Gulián Mari Jabbi Tawin Jalwal A.	 ta (rap) had ngla a   	····	···· ··· ··· ··· ··· ···	····	····			•	 4 13 7 3 3 4 3 4 3 4 7 5 12 26 6 13 4 13	
PINDIGHEB.	Ambani Chama Kála Chiti Narián (T Makhad Maira Nal Utroan Ja Dhok Znil Goki Tora-bera Saulián Chiti Gulián Mari Jabhi Tawin Jalwal A. Do B. Rot Chaji	in the second se	····	····	····	····		145 <del>1</del>	•	 4 13 7 3 3 4 3 4 3 4 7 5 12 26 6 13 4 13	
PINDIGEES.	Ambani Chama Kála Chiti Narián (I Maira Nal Utroan Ja Dhok Znili Goki Tors-bera Saulián Chiti Gulián Mari Jabbi Tawín Jalwal A. Do B. Rot Chaij Acanvála	ta rap) had ngla a 	····	····	····	····		145 <u>+</u>	•	 4 13 7 3 3 4 3 4 3 4 7 4 26 4 - 5 1 4	
PINDIGEES.	Ambani Chama Kála Chiti Narián (T Makhad Maira Nal Utroan Ja Dhok Znil Goki Tora-bera Saulián Chiti Gulián Mari Jabhi Tawin Jalwal A. Do B. Rot Chaji	ta rap) had ngla a 	····	····	····	····		145 <del>1</del>	•	 4 13 7 3 3 4 3 4 7 2 7 2 2 6 13 4 2 5 1 13 4 1 2 1 3 4 1 2 1 3 4 1 2 1 3 4 1 2 1 2 1 2 1 2 1 2 1 2 1 2 1 2 1 2 1	
	Ambani Chama Kála Chiti Narián (I Maira Nal Utroan Ja Dhok Znili Goki Tors-bera Saulián Chiti Gulián Mari Jabbi Tawín Jalwal A. Do B. Rot Chaij Acanvála	ta rap) had ngla a 	····	····	····	····		145 <u>+</u>	•	 4 13 7 3 3 4 3 4 7 2 7 2 2 6 13 4 2 5 1 13 4 1 2 1 3 4 1 2 1 3 4 1 2 1 3 4 1 2 1 2 1 2 1 2 1 2 1 2 1 2 1 2 1 2 1	
	Ambani Chama Kaia Chiti Narian (I Makhad Maira Nai Dhok Znil Goki Tora-bera Sanlián Chiti Goki Golián Mari Jabhi Jabhi Jabhi Jawin Jawa A. Bo B. Kot Chaji Aranwála Naka Kal	in the second se		···· ··· ··· ··· ··· ··· ···	····	····		145 <u>+</u>	•	 4 13 7 3 3 4 3 4 7 2 7 2 2 6 13 4 2 5 1 13 4 1 2 1 3 4 1 2 1 3 4 1 2 1 3 4 1 2 1 2 1 2 1 2 1 2 1 2 1 2 1 2 1 2 1	
	Ambani Chama Kála Chiti Narián (I Maira Nal Utroan Ja Dhok Znili Goki Tors-bera Saulián Chiti Gulián Mari Jabbi Tawín Jalwal A. Do B. Rot Chaij Acanvála	ta rap) had ngla a 	····	····				145 <u>+</u>	•	 4 12 7 3 3 5 1 3 4 7 5 1 2 6 4 13 4 13 5 1 1 2 4 1 2 2	
Grils Рійріенкв. Киля.	Ambani Chama Kaia Chiti Narian (I Makhad Maira Nai Dhok Znil Goki Tora-bera Sanlián Chiti Goki Golián Mari Jabhi Jabhi Jabhi Jawin Jawa A. Bo B. Kot Chaji Aranwála Naka Kal	in the second se		···· ··· ··· ··· ··· ··· ···				145 <u>+</u>	•	 4 12 7 3 3 5 1 3 4 7 5 1 2 6 4 13 4 13 5 1 1 2 4 1 2 2	
	Ambani Chama Káia Chiti Narián (I Maira Nal Utroan Ja Dhok Znil Goki Tora-bera Saulián Chiti Guliál Mari Jabhi Tawin Jalwal A. Do B. Kot Chajj Aranwála Naka Kal	 rap) had ngla       		···· ··· ··· ··· ··· ··· ···				145 <del>1</del>	•	 4 12 7 3 3 1 3 3 1 3 4 7 5 13 13 1 2 4 	
GUIAB. KHAR.	Ambani Chama Káia Chiti Narián (I Makhad Maira Nal Dhok Zuli Goki Tora-bera Saulián Chiti Guliál Mari Jabhi Tawin Jalwal A. Do B. Kot Chajj Aranwála Naka Kal Sagham	 ia had ngla a  i  i  i 						145 <u>+</u>	•	 4 12 7 3 3 4 13 7 26 13 13 14 12 13 14 12 13 14 12 13 14 14 13 14 13 14 13 14 13 14 15 15 15 15 15 15 15 15 15 15	
GUIAB. KHAR.	Ambani Chama Kála Chiti Narián (T Makhad Maira Nal Utroan Ja Dhok Znil Goki Tora-bera Saulián Goki Goki Gulián Mari Jabbi Tawin Jalwal A. Do B., Kot Chajj Aranwála Naka Kal Bagham Khairi Mu	a frap) had ngla a ii ii						 145 <del>1</del>         	•	 4 12 7 3 3 4 13 7 26 13 13 14 12 13 14 12 13 14 12 13 14 14 13 14 13 14 13 14 13 14 15 15 15 15 15 15 15 15 15 15	. 1
	Ambani Chama Káia Chiti Narián (I Makhad Maira Nal Dhok Zuli Goki Tora-bera Saulián Chiti Guliál Mari Jabhi Tawin Jalwal A. Do B. Kot Chajj Aranwála Naka Kal Sagham	 ia had ngla a  i  i  i 						 145 <u>+</u>         	•	 4 12 7 3 3 1 3 3 1 3 4 7 5 13 13 1 2 4 	•

Norz,-These figures are taken from the office copy of registers of reserved forests for 1892-33.

Digitized by Google

Rawa	lpindi Distric	: <b>t</b> .]				•		XXV II
TABLE No. XIX,-showing LAND ACQUIRED and RESTORED by GOVERNMENT from 1886-87 to 1892-93.	Remarks.							
VERNMENT f	Reduction of revenue in rupees.	Rs. 52	:	854	:	419	1,685	Revenue Report.
STORED by GC	Compensation paid in rupees.	Re. 17.377	:	2,82,790	:	2,19,243	5,19,419	NorrThese figures are taken from Table No. XXIV of the Land Revenue Report.
JIRED and RE	Acres acquired.	9.FEL	:	3,164.6	÷	1,077-5	4,376.7	are taken from Table N
ACQU			:	:	:	:	:	lgures s
ŪN.		1	:	:	:	:	:	These f
g LA	cd.	1	:	:	:	:	Total	Nors
lowin	acquir		:	:	:	orks		
₹,−sŀ	Purpose for which acquired.		:	:	:	eous w		
XIX	oose for	1	:	:	way	iscellan		
E No	Puri	1	:	พลy	ed Rail	and Mi		
TABL		For roads	,, canals	" State Railway	" Guaranteed Railway	Building and Miscellaneous works		

xxvi			· · ·
	16	.efda3920 <b>V</b>	6,438 6,438 6,438 6,458 7,949 7,949
	15	.9пвятсяле.	790 790 790 790 790 790 790 71,709 700 7,109 7,100 7,100 7,100 7,100 7,100 7,100 7,100 7,100 7,1
	14	.ogibal	g ∞⊊= I::::::::::::::::::::::::::::::::::::
	13	Cotton.	25,255 25
ģ	12	Торяссо,	2,2,2,2,2,2,2,2,2,2,2,2,2,2,2,2,2,2,2,
CROP	n	Poppy.	88888888888 <u>88888888888888888888888888</u>
Table No. XX.—showing ACRES under certain CROPS.	10	Moth.	4 19 2 4 5 8 8 9 9 9 9 9 9 1 1 1 1 1 1 1 1 1 1 1 1
under (	8	.และเป	R 182-93.
CRES	8	Jau.	R. (03)         S. (73)         S. (73) <t< td=""></t<>
ring A	-	עידרני	8, 2118 8, 2118 8, 521 8, 523 8, 523 8, 524 8, 5246
,show	8	.arjaB	187,035 1187,035 1187,208 1187,218 1187,218 1186,718 1186,718 1186,718 1186,718 1186,718 1186,718 1186,718 1186,718 224,016 224,016 224,016 224,016 224,016 224,110 244,1100 244,1100 244,1100 244,1100 244,1100 244,1100 244,1100 244
40. XX		Jowúr.	51,150 51
rable N		Wheat.	337,018 3307,718 3307,718 3302,772 449,1755 449,1755 449,1755 449,1755 350,558
-	ø	Rico.	001,1 001,1 000,0 000,000,00
	69	Total.	884,407 888,375 888,375 888,375 886,755 886,755 886,755 966,757 1117,771 1117,715 117,715 110
	-	YEAR.	
			1873-74 1873-74 1877-77 1977-77 1977-7

### [ P

trock ahúta ndigheb ajar Khan ttehjang		162,316 86,525 30,458 109,250 203,608 207,020	11 162 11 11 12 12 12 12 12 12 12 12 12 12 12	74,090 51,473 28,050 29,411 49,477 86,974 71,048	2,206 2,206 209 10,262 16,434 8,437	25,257 23,290 29,194 26,511 42,319 68,700 68,700	14,708 7,442 20,021 1,571 1,227 5,042	7,812 14,180 1,522 1,522 13,447 13,447 12,403	360 12,536 558 558 558 12,536 1,703 1,703 1,703	8,240 5,255 3,436 6,255 3,436 6,255 2,403 2,403 2,403	101 <b>400</b>	2,445 63 157 157 255	1,108 119 31 781 151 1,475		1,431 1,431 16 10 10 7	305 20 1,330 20 83 108 83 83 83 83 83 83
--	--	--	---	--	--	--	--	---	---	---	----------------	----------------------------------	---	--	---------------------------------------	---

certa
under
ACRES
XX,-showing
No.
Table

.

۲

.

4

٠



ľ,

~

•

Rawalpindi District. ] Table No. XXI,—showing RENT RATES and AVERAGE YIELD. xxvii

.

					1						2		3	
				Natu	re of	Crops				crops a	acro or the is it 583-8	stood in	Average produce acre as estimate 1883-84.	por d ir
							(Maximu	m	· 	Rs. 25	Λ. 0	P. 0	2	
Rice	•••				•••		{Minimu	n		5	12	0	<b>654</b>	
Indigo			`				{ <sup>Maximu</sup>	m	•••				}	
and go	•••						UMinimu	ш <b>.</b>			•••		5	
Cotton					•••		{Maximu		•••	6	0	0	<b>}</b> 98	
							(Minimur		•••	0	3	0		
Sugarcane	9			•••					•••	23	5	0	<b>}</b>	
U							( Minimur		•••	11	10	6		
Opium							{ Maximum		•••	80	0	0	ξ 6	
							(Minimur		•••	40	0 0	0 0	)	
Tobacco							{Maximu: Minimur			2	0	0	\$ 3,140	
							(Maximu		•••	32	o	0	h	
			(Irriga	ted	•••		Minimu			2	0	0		
Wheat			Į				•						} <b>68</b> 0	
. includ			1				(Maximu	m		21	0	0		
			Unirr	rigated		 •	{ Minimur		•••	1	0	0	J	
						•	(Maximu	<u>m</u>	•••	20	0	0	3	
			∩Irriga 	ited	•••	•••	···{Minimu	na		1	0	0		
Inferior g	rains		ł										658	
	`		17	instal			(Maximu	m	•••	9	0	0		
			(Uņirr	igateu	•••		( Minimu	m		0	3	0	J	
			(Irriga	tod			∫ <sup>Maximu</sup>	m						
			 	104			(Minimu	ու	•••					
Oilseeds	•••	••••	1										≻ 330	
			  Unirr	igated			( Maximu		•••	4	0	0	1	
				5			(Minimu		•••	0	8	0		
		•	(Irriga	ted			{ Maximu							
							( Minimu	m	•••		•••		2 160	
Fibres	•••	••••	j.				(Maximu	m		5	0	0		
			Unirr	igated	•••		Minimur			1	12	0	J	
Gram														
Gram Barley				•••										
Bájra	•••													
Tea														
Vegetable							••• •••							

Nors.-These figures are taken from Table No. XLVI of the Punjab Administration Report.

Digitized by Google

of STOCK.
NUMBER
-showing
IXX
No.
Table

WHOLE DIST	3 S Horse Drss		4 TOP L	5 TEAR.	9	2	8	PARTIE &	9   10   11 TAUGITS WAY WAY 1809-03	11 11 m	12	13
WHOLE DISTRICT FOR THE	HOLE DISTRICT	TRICT	FORT	HE YEAR.				I SIISHAT	OR THE YEA	LE 1892-93.		
1878-79.		1883-84,		1888-89.	1802-93.	Ráwal- pindi.	Attock.	Kahuta.	Murree.	Pindigheb.	GujarKhan.	. Fatebjang.
220,902 300,871		300,87	1 1	364,242	:	:	:	-	:	:	:	:
:	:	:		:	169,912	38,755	27,264	23,560	10,634	17,180	30,344	22,175
1		:		:	167,510	20,079	24,412	28,392	9,829	23,190	25,011	27,597
:	:	:	~	000.00	9,311	602	2,331	687	243	166	846	3,611
:		:	-	00,309	39,771	8,345	4,670	8,066	6,554	2,602	4,187	5,347
:		:		:	93,962	23,974	0'301	10,258	7,286	11,041	20,444	11,658
4,288 9,296		9,20	99	0 108	8.545	9 614	1 004	1 099	297	864	1 461	1 983
604		:		00160			****		i			-
16,056 33,258		33,2	82	33,749	41,643	11,870	5,999	2,032	176	3,640	9,047	8,879
144,985 ~ 417,144	/	417,1	44	397,063	414,493	73,989	40,921	57,303	24,289	87,402	51,992	78,597
109		:		:	:	:	:	:	:	:	:	.1
7,496 24,149		24,1	49	9,554	9,334	1,232	1,228	895	33	1,915	1,050	2,981
243 1,010		1,0	10	1,019	1,773	1,378	323	:	57	10	4	1
137,187 104,511		104,	511	106,488	110,553	23,680	15,491	13,661	6,298	13,406	21,397	16,620
131	131		16	65	59	:	1	4	4	46	10	:

à

•

### Rawalpindi District.]

لحم

\*

xxix

ζ.

### Table No. XXIII,-showing the OCCUPATIONS of the POPULATION in the RAWALPINDI DISTRICT.

1	2	3	4	5	1	2	3	4	5
No.	Nature of occupation.	Persons.	Malcs.	Females.	No.	Nature of occupation.	Persons.	Males.	Females.
1	Total population	887,194	478,457	408,73	38	Gold and silver dealers and	6,587	3,537	8,050
2	Civil Administration	14,724	9,253		1	Brass and copper vessel	296	I I I	132
3	Army	14,477	11,305	3,17:	2 40	workers and sellers, &c. Tin, zinc, lead and quick-	208	134	74
4	Foreign, &c., service	203	96	10	41	silver workers and sellers. Blacksmiths and ironsmiths,	7,502	4,165	3,337
5	Subsidiary service to stock	1,826	1,396	430	42	&c. Potters, glass and china-	9,624	5,107	4,517
6	Land-owners non-cultivating	5,741	2,096	3,64	43	ware dealers and sellers &c. Wood-cutters and sawyers, &c.	278	186	90
7	", " cultivating	316,391	160,603	155,788	44 45	Carpenters, &c	14,158 7,503		6,130 3,459
8	Máfidárs and Jágírdárs	891	495	396		Chemists and Druggists, antimony preparers and	3,413		1,630
9	Tenants	198,203	108,197	92,006	47	scilers, &c. Workers and dealers in	20,641	11,530	9,111
10	Sharers	208	108	100	48	leather and grease, &c. Money-lenders and money-	7,978		4,498
11	Agricultural labourers	12,759	10,114	2,645	49	changers and testers, &c. General merchants	1,654	1 1	748
12	Growers of special products and trees.	912	635	277		General shopkeepers and pedlers, &c.	3,366	1 1	1,537
13	Barbers	12,506	5,913	6,593	51	Brokers and commission salesmen, &c.	691		268
14	Washermen	3,913	2,167	1,746		Miscellaneous Contractors and farmers, &c.	836		389
15	Water carriers	5,115	3,109	2,008		Superior Officers, Station Masters and Guards, &c.	2,091		781
16	Cooks and other servants	12,950	8,399	4,551		Cart and Carriage owners and drivers, &c.	2,059		639
17	Non-domestic service	86	48	38		Pack camel, eleplant donkey owners and drivers, &c.	6,479		2,754 363
18	Sweepers and Scavengers Sanitary Officers, &c	4,227	2,515	1,712 64	67	Boat owners, boatmen, &c. Post Masters and Postal messengers, &c.	657 702	294 417	285
19 20	Dealers of milk, ghee,	77	13	1,351	58	Telegraph Officers, &c Watchmen, &c. (storage)	92 1,796	42 1,303	50 493
20	cheese and fish, &c. Grain and flour merchants	3,229 759	1,875 433	356	60	Religion (a) Priests Ministers; (b) subsidiary religion,	17,300	9,713	7,587
22	, purchasers and bakers	5,862	3,179	2,683		services. Principals, Professors and	1,260	786	474
33	Grinding flour and pulses,	8,751	4,289	4,462		teachers in College, &c. Public scribes and copyists.	540	371	169
24	and purchasers. Sweet fruits and vegetable,	3,593	2,357	1,226		Petition-writers and Plea-	540		273
25	åc., sellers. Ice, soda, sugar, salt	18,004	10,237	7,767		ders. Practitioners Europeans and	624	372	252
26	Grocers and general shop- keepers, &c. Oil pressers and kerosine	5,431	2,912	2,519	65	Native system, &c. Compounders, &c. Engineering and inspecting	130 539	25 274	105 265
27	oil sellers, &c. Firewood and grass ga-	2,510	1,679	831		officers, &c. Painters and others services	92	35	57
28	therers and dealers, &c. Brick and lime burners	1,290	895	395		Players on musical instru-	1,367	731	636
20	and sellers, &c. Masons, builders, &c.	2,503	1,406	1,097		ment or dancers. Polo. Shikaries and acro-	258	139	119
10	Railway mechanics, &c	812	465	347		bats, &c. Well sinkers, road, canal	2,505	2,091	904
n	Preparation and supply of	1,561	881	677		and Railway labourers &c. General labourers	9,310	5,596	3,714
32	Wool, and fur spinners and	813	427	386		Prostitutes and other un-	697	251	446
13	Silk carders, spinners and	191	91	<b>9</b> 0	73	specified. House rent shares and other	299	135	164
14   	Workers in cotton and cot-	58,522	28,471	<b>3</b> 0,051	74	property not being land. Mendicancy (not being)	19,375	11,138	8,237
15	ton cloth weavers, &c. ,, in jute, flax, coir, &c.	199	102	97		affiliated to a religious order, &c.		1 741	1 600
6	Tailors and darners, &c	7,924	4,470	3,454	75	Pension, Civil Military Ser- vices and Pension unde-	3,334	1,741	1,593
7	Piece-good dealers	2,030	1,171	859	76	fined. Prisoners, &c	725	698	27

Norz .- These figures are taken from Table No. XVII Part B of the Census 1891.

•

Digitized by Google

XXX

Table No. XXIV,-showing MANUFACTURES.

91	.IsioT	69	31,805	100	:	43,388	5,91,098	9,73 <b>,236</b>		
16	Осрег талиїясстев.		5,711	:	:	7,366	5,85,048 5,91,098	673 13,44,270 15,45,235 69,73, <b>236</b>		
17	Gold, silver and jewel- lery.	:	1,376	:	:	1,864	、 :	13,44,270		
16	Carpets.	:	4	:	:	G	:	673		
16	.slwads bas saimdss¶	:	i	:	:	:	:	:		
14	-nüər bus gaisserd liO ing.	:	1,705	:	:	2,068	:	2,27,911		
13	Россету соштоп апd glazed.	:	2,043	:	:	2,400	:	1,77,693	factures	
12	.т <b>э</b> йзгэд	:	4,480	:	:	5,421	:	6,34,204	nd Manu	'IC.
=	Dyeing, manufacturing dyes.	:	916	ł	:	1,157	:	4,04,240 1,01,100 6,34,204 1,77,633 2,27,911	NorgThese figures are taken from the report on Internal Trade and Manufactures.	Table No. XXV,-showing RIVER TRAFFIC.
2	.syaibling	:	1,420	:	:	1,610	:	4,04,240	Internal	ER T
	Brass and copper.	:	11	:	:	fI	:	1,680	ort on	RIV
80	.uon.	:	1,987	:	:	2,370	:	3,34,121	n the rej	ving ]
~	.booW	:	2,260	•	:	2,851	:	4,065 4,33,598 3,34,121	iken fror	-sho
8	Paper.		:	100	:	:	6,050	4,065	are ta	XV,
20	Other fabrics.	:	:	:	:	:	:	:	figure	0. X
*	.looW	:	111	:	:	510	:	81,330,83,116	These	le N
<i>8</i>	Cotton.	:	12,618	:	:	15,421	:	16,81,330	Nors	Tat
•		:	:	:	:	:	÷	:		
I		Number of mills and large factorics	Number of private looms or small works	Number of workman in larma works (Male	Female	Mumber of workmen in small works or in- dependent artisans	Value of plant in large works	Estimated annual outturn of all works in rupces		

### [ Punjab Gazetteer, Distance in miles. **5**50 9 Winter or low water. AVERAGE DURATION OF VOVAGE IN DAYS. - 46 10 . ' -**7** Summer or floods. 8 Ghi, snuff, hand-fans, rice, vinegar, baskets Norg.-These figures are taken from pages 760, 760, of the Famine Report. Principal merchandise carried. n : : : : £ 61 : Æ .... Sukkur TRADE. : ; : From -1 :

4

•

Attor

·

16			Balt (Lahori).	j	
_				zzi	
15			Tobacco.	Ch.	*****
-			Tob	zzi	· 2081138006688888888888666777771
+			Firewood.	с <del>р</del>	1 1 1 1 1 1 1 1 1 1 1 1 1 1 1 1 1 1 1
14			Firev	z	833888888888888888888888888888888888888
3			Ghi (cow's).	ch.	เขอของ⊂ี่มีมี i4 เปล i∞อเว i i i‱ ∞ ∞ ∞ ∞ ∞ №
13			9 5 5	si.	N
			Sugar (refined).	Ch.	20202880288131:14:1448 :14 ::::::::::::::
12				zi.	0 1 7 6 6 6 6 6 6 6 6 7 6 6 7 6 6 6 6 6 6
1			Cotton (cleaued).	Cp.	4 :0-154440 :4 :00100450 : : : : : : : : :
11	UPER	}	Cot (clear	ø	○ N N N N ¬ ¬ ○ N N N N N N N N N N N N
	PER 1		Potatoes.	Ch.	
10	TAXS		Pota	zi	
6	СНІТ		(dål).	ĊÞ.	బ్దబ్చమే ఈ : : : : : : : : : : : : : : : : : :
-	GKT S		Urd (dál)	ŝ	· · · · · · · · · · · · · · · · · · ·
80	SEER		Rice (flue).	Ch.	د : : : : : : : : : : : : : : : : : : :
_	NUMBER OF SEERS AND CHITTAKS PER RUPER.		Ri (Bi	si.	
2	NUMBI		Bájra.	Cb.	a incourse is a firstantise firsting is a first in the second sec
			Bá	ŝ	88822255533444091228544852888888
9		Cereals and pulses.	Jowár.	Cp.	ຍກີອ່⊂ນທີ່ & ∷ີ:::::::::::::::::::::::::::::::::::
		and	Jor	æ	8822222222232323 8822222222223232 8822222222
		ereal	Indian corn.	C.F.	;;;;;;;;;;;;;;;;;;;;;;;;;;;;;;;;;;;;;;
			India corn.	so.	::::::::::::::::::::::::::::::::::::::
4		1	Gram.	Ŀ.	40000000 ::::::::::::::::::::::::::::::
				Ś	87713818888889998 <b>184</b> 85688 <b>3</b> 88999
e		· ·	Barley.	Ŀ.	204,04,0000 : : : : : : : : : : : : : : : : :
			B	<i>vi</i>	***************************************
61			Wheat.	Сh.	0 T 0 0 1 0 1 0 0 1 1 0 1 1 0 1 1 1 0 1
			ſM	œ	8323222825588555×38855335282223
-			YEAR.		
			•		2866-65 1866-65 1866-65 1866-65 1866-65 1866-65 1867-69 1872-73 1872-73 1872-75 1872-75 1872-75 1872-75 1872-75 1872-75 1872-75 1872-75 1872-75 1872-75 1872-75 1872-75 1872-75 1872-75 1872-85 1872-85 1872-85 1887-89 1878-80 1878-90 1878-80 1888-8

\*

\*

Digitized by Google

xxxii

### [ Punjab Gazetteer,

)

### Table No. XXVII,-showing PRICE of LABOUR.

1	2	3	4	5	6	7	8	9	10	11	12	13
	WAGN	B OF LA	BOUR PE	B DAT.	CARTS 2	PER DAT.	CAMBLE	PEE DAT	DONE: SCOER P	RYS PRE	BOATS I	TER DAY.
YFAR.	Ski	lled.	Unsk	illed.								
	Highest.	Lowest.	Highest.	Lowest	Highest.	Lowest.	Highest.	Lowest.	Highest.	Lowest.	Highest.	Lowest.
	Rs. a. p.	Rs. a. p.	Rs. a. p.	Rs. a- p.	Rs.	а. р.	Re.	a, p.	Rs.	a. p.	Rs.	<b>a.</b> p.
68- <b>69</b>	0120	0100	050	030	2	0 0	0	80	5	0 0	080t	o 0 10 0 und.

1873-74		 0	12	0	0	3	0	0	5	0	0	2	0	Rs 3	. <b>s</b> . 0	р. 0	Rø 1	. <b>A</b> . 12	р. 0	Ra O	. n. 8	p. 0	Rs O	. <b>а</b> . в	p. 0	R 8. 6	R. 0	р. 0	Rs 2	. a. 8	р. 0	RM S	. <b>s</b> . 4	p. ?	Re 1	. <b>n</b> . 10	р 0	
1878-79		 0	12	0	0	4	0	0	5	0	0	2	0	1	0	0	0	12	0	0	12	0	0	6	(	7	8	0	5	0	0	4	0	0	1	Ø	0	
1883-84	•••	 0	10	0	0	4	0	0	4	Ø	0	2	0	0	12	0	0	8	0	0	11	0	0	6	0	5	0	0	2	8	0	4	14	0	1	0	0	
<b>1888-89</b>		 0	10	0	0	8	0	0	3	0	0	2	Ø	0	12	0	0	8	0	0	8	0	0	7	0	5	0	0	4	6	0	5	0	0	2	4	0	
1803-94	•••	 0	11	8	0	9	4	0	7	8	0	6	2	1	12	0	1	0	0	0	8	0	0	6	0	5	0	0	3	12	0		••••			•••		
		 _					-														-	-		_			_	_	_				-	_				

Norz .-- These figures are taken from Table No. XLVIII, and for the years 1888-89 and 1803-04 from Tables Nos. XLV and XLVI, of the Punjab Administration Report.

1 2 3 4 5 1 7 9 6 8 Fluctuat ing and miscella-neous land-revenue. Excise. Fixed land-Revenue, Total collec-tions. Local rates. YBAR. Tribute. Stamp. Drugs. Spirits. Rs.  $\begin{array}{c} Rs. \\ 8,28,339 \\ 8,24,141 \\ 8,45,658 \\ 8,75,065 \\ 8,75,065 \\ 8,75,075 \\ 8,98,715$  $\begin{array}{c} \text{Rs.}\\ \textbf{21,031}\\ \textbf{15,843}\\ \textbf{24,594}\\ \textbf{4,169}\\ \textbf{4,243}\\ \textbf{7,175}\\ \textbf{9,4243}\\ \textbf{7,175}\\ \textbf{9,663}\\ \textbf{8,336}\\ \textbf{9,7446}\\ \textbf{11,415}\\ \textbf{10,663}\\ \textbf{8,336}\\ \textbf{11,415}\\ \textbf{13,123}\\ \textbf{26,610}\\ \textbf{9,317}\\ \textbf{12,332}\\ \textbf{9,220}\\ \textbf{12,332}\\ \textbf{9,220}\\ \textbf{12,332}\\ \textbf{9,220}\\ \textbf{12,332}\\ \textbf{9,220}\\ \textbf{12,332}\\ \textbf{9,220}\\ \textbf{12,332}\\ \textbf{9,220}\\ \textbf{12,332}\\ \textbf{9,237}\\ \textbf{6,875}\\ \textbf{6,050}\\ \textbf{4,540} \end{array}$ Rs.  $\begin{array}{c} Rs.\\ 35,796\\ 36,185\\ 36,392\\ 33,602\\ 38,740\\ 40,691\\ 35,228\\ 29,405\\ 34,320\\ 38,487\\ 35,590\\ 38,487\\ 35,590\\ 38,487\\ 35,580\\ 38,747\\ 42,089\\ 38,818\\ 46,734\\ 40,866\\ 53,084\\ 57,285\\ 60,636\\ 51,535\\ 64,304\\ 95,791\\ 1,2,563\\ 1,2,563\\ 1,2,563\\ 1,06,074\\ \end{array}$ Rs, 73,309 76,495 85,011 82,051 85,737 85,774 1,07,116 1,22,988 1,31,030 1,22,988 1,31,030 1,22,988 1,31,030 1,22,988 1,31,030 1,22,980 2,22,224 2,11,011 2,25,980 1,94,665 1,76,863 1,76,871 1,72,245 1,75,112 1,85,288  $\begin{array}{c} Rs.\\ 18,932\\ 16,183\\ 15,076\\ 14,619\\ 26,478\\ 23,207\\ 23,451\\ 18,803\\ 23,055\\ 20,284\\ 53,067\\ 31,320\\ 33,065\\ 20,235\\ 33,065\\ 20,235\\ 33,055\\ 20,235\\ 33,055\\ 20,235\\ 33,055\\ 20,235\\ 33,055\\ 20,235\\ 33,055\\ 20,235\\ 33,055\\ 20,235\\ 33,055\\ 20,235\\ 33,055\\ 20,235\\ 33,055\\ 20,235\\ 33,055\\ 20,235\\ 33,055\\ 20,235\\ 33,055\\ 20,235\\ 33,055\\ 20,235\\ 33,055\\ 20,235\\ 33,055\\ 20,235\\ 33,055\\ 20,235\\ 20,255\\ 20,255\\ 20,255\\ 20,255\\ 20,255\\ 20,255\\ 20,255\\ 20$  $\begin{array}{c} ... \\$ 

Norz. -These figures are taken from Table No. XLIV for first 18 years and last year's from Table Nos. XXXIX, XVIII A, XX and XI of the Land-Revenue Report and those for Excise and Stamps from Excise Office. The following revenue is excluded :--Canal, Forests, Customs, and Salts, Assessed Taxes, Fees and Cesses.

Table No. XXVIII,-showing REVENUE COLLECTED.

### Rawalpindi District. ] Table No. XXIX,-showing REVENUE derived from LAND.

11 12 13 5 6 7 10 3 4 8 9 1 2 miscellane-(collections). Fixed land revenue (demand). FLUCTUATING REVENUE. MISCELLANEOUS. Revenue of alluvial land. Revenue of waste lands brought under assess-ment. from re-Total fluctuating land revenue. eous Grazing dues. Sale of wood fr rakhs and forests. Fluctuating assess of river lands. Water-advantage venue. enumeration cattle. and one miscellar YEAR. By grazing lease Fluctuating a Total land rev Sajji. By Rs. Rs. Rs. Rs. Rs. Rs. Rs. Rs. Rs. Rs. Rs. Rs. Total of five years-1868-69 to 1872-73 ... 63,129 4,623 11,202 12,595 34,709 58,506 34,03,121 ... . ... ... ... 503 1,340 8,151 14,276 631 23,058 1873-74 to 1877-78 ... 2,832,450 24,398 837 ... ... ... Total of five years-3,714 23,739 7,335 34,788 34,31,853 34,788 ... 1878-79 to 1882-83 ... ... • • • ... ... ••• 1,155 4,437 5,825 233 6,86,784 1878-79 ... 5,825 ... ... ••• ••• ••• ... 881 4,750 6,584 953 1879-80 ... 6,85,981 6,584 ... ••• ... ... \*\*\* ••• 655 4,766 7,943 2,522 1880-81 ... 6,85,093 7,943 ... ••• ... • ... ... ••• 587 5,122 734 6,443 1881-82 ... 6,86,211 6,443 ... ••• ... ... ... ... 436 4,661 7,993 6,87,784 2,893 1882-83 ... 7,993 ... ... ... ... ... ... Total of five years-2,392 20,329 1883-84 to 1887-88 ... 3,600,533 35,396 2,884 108 2,992 9,683 32,404 ... ... ••• Total of five years-273 14,072 45,39,564 16,419 1,530 14,889 1888-89 to 1892-93 ... 1,391 139 544 ... ••• ... 273 4,382 9,07,095 737 19 4,674 1888-89 5,411 737 ... ... ... ...

### xxxiii

.

1889-90		9,07,757	3,312	74		 	74	 3,228	10	 3,238
1890-91		9,07,773	3,346	201	97	 	298	 2,970	78	 3,048
1891-92		9,08,238	2,994	149	26	 	175	 2,448	371	 2,819
1892-93		9,08,701	1,356	230	16	 	246	 1,044	66	 1,110
Tabsil Total for the y 1892-93-	ear									-
Tahsíl Ráwalpindi		1,98,719	170		16	 	16	 99	55	 154
" Attock …		1,43,982	350			 		 350		 350
,, Kahuta		86,792				 		 		 
" Murree		11,809				 		 		 
" Pindigheb		1,05,953	502			 		 494	8	 502
" Gujar Khan		2,19,305				 		 		 
" Fatehjang		1,42,141	334	230		 	230	 101	3	 104

4

Norz.-These figures are taken from Tables Nos. I, 111, XVIIIA and XX of the Revenue Administration Report, Ráwalpindi, and tahsil figures from Deputy Commissioner's Office.



xxxiv

Table No. XXX,-showing ASSIGNED LAND REVENUE.

27

Pending orders of Government.

### NUMBER OF HOLDERS. 16 26 : For term of Settlement. : 8 38 3 25 At pleasure of Government. ÷ : ÷ 147 129 101 8 3 63 680 24 For life or lives. 164 260 26 31 5 8 611 27 ន In perpetuity subject to condi-120 8 11 16 201 ដ In perpetuity free of conditions. -: : Pending orders of Government. .smsl R. : 21 : : : : : : : crea. : : 2 : : ÷ : : : Nors.-These figures are takon from office copy of Table No. XXY of the Revenue Administration Report Part II for 1893-93. 31 51 19 Settlement. Ra. For term : ÷ .smst 12 Cres. 21 18 : : ...... DISTRIBUTION OF AREA AND JANA. At pleasure of Government. 17 1,0.52 202 1,123 305 17 : : .smsl. R3. : 1,043 976 395 13 2,427 cres. 16 : ÷ : AT68. 6,498 23,287 44,402 30,821 9,642 1,330 2,447 2,630 5,85H 2,626 16 Rs. For life or lives. .ama. 1,574 8,074 9,363 2,347 2,296 240 20,6/18 LCT08. 14 .**s**97 Å Rs. 4,872] 4,674 196 162 5,068 6,232 In perpetuity subject to conditions. 13 .sust 63,538 33,433 3 15,911 8,903 176 Acres. 33 1 12 In perpetuity free of conditions. 11,546 2,266 Rs. 7,214 162 1,569 305 .smal : 11 ł 9,475 168,174 67,657 57,082 9,855 Acres. 37,704 219 129 10 .#97A : : 15,800 61,562 14,312 15,642 8,600 1,678 8,707 3,018 Б. .smsl 8 Total. 22,585 1 26,252 11,156 59,734 Acres. 3,891 697 80 Ares. TOTAL AREA AND REVERUE ASSIGNED. 7,138 5,716 Rs. 4,677 2,397 1,295 692 3,018 14,795 24,903 2 .amal Plote. 5,306 612 1,890 4,095 176 2,030 691 cres. 6 Ares. Praction partien of villages. .Rs. 2,16 6,35 1,56 ... 68,623 26,050 94,756 15,804 12,749 3,11 28,423 5,979 34,259 2,61 10 : : .smsl 3,345 6,700 37,704 Cres. 3 3 4 Ares. : : Villages. 1,562 R.s. 8,971 393 8,196 10,045 : : امسه. 15,445 3,844 2,715 cres. : : . вот А : : : : ; ÷ : **Total District** Ráwalpindi ... : : : : Gujar Khan ... Fatchjang ... TANSIL. **Pindig**heb -Attook Kahuta Murree

÷ : : : :

:

### [ Punjab Gazetteer,

:

4

)

:

Rawalpindi District.] XXXV Table No. XXXI,-showing BALANCES, REMISSIONS and TAKAVI.

.

				1					_	:	2	3	4
										BALANCES OF NUE IN	LAND REVE- BUPEES,	Reductions of fixed demand on account	
				Y EA	¥.					Fixed revenue.	Fluctuating and mis- cellaneous revenue.	of bad scason, de- terioration, &c., in rupees.	Takávi.
1868-60				· <u> </u>		 				Rs. 230	Rs. 	Rs. 	Rs. 300
1869-70										79			3,225
1870-71							•···	•••	•••				<b>97</b> 0
1871-72		•••								93			1,290
1872-73									•••	8			1,910
1873-71			•••							2	•••	5	2,320
1874-75			•••						••	4			1,700
1875-76	•••		•							316	•••		5,250
1876-77		•••	•••		•••	· <b>••</b>				2,576		50	2,165
1877-78			•••			•••	•••			2,900		83	1,935
1878-79		•••								2,922	283		1,750
1879-80 1890-81			•••			•	•••		•••	612 2			500 500
1881-82				•••					•••	308	•••		3,520
1882-83										724			26,765
1883-84										521	536		14,500
1884-85								•···		1,006	2,305		• 11,500
1985-86									•••	550	90		16,455
1886-87		•••								1,506	133		1,900
1887-88				•••					•••	88,265	69		12,849
1888-89	·									462	7		10,210
1899-90							••• '			7,617	1,674		5,960
1890-91				•••	•···					61,007	38		4,516
1801-02		•••			•···					6,365	1,055		10,335
1592-93				•••		•••				1,087	1,567		3,730

Norg.-These figures are taken from Tables Nos. I, II, III, XVI, XVIII, XX and XXVI of the Revenue Administration Report.

.

Digitized by Google

### **xxxv**i

### [ Punjab Gazetteer,

	N	°	4 SALES	5 OF LAND.	9	-	x	9 WG	MORTGAGES OF	11 OF LAND	12 D.	13	14 RE	REDEMPTION		OF MORTGAGED LAND.	D LAND.	AT
		Agriculturists.	urists.	Non-	Non-agriculturists.	urists.	49	Agriculturists.	sts.	Non-a	Non-agriculturists.	ists.	Agn	Agriculturists.	sts.	Non-a	Non-agriculturists.	rists.
YEAR.	И п т b е т оf Сазея.	bins of land	Purchase money.	Numberof cases.	Area of land in acres.	Ритсразе топеу.	Number of Sases.	braf fo sera 	ригеряяе Ригеряяе	N nmber of cases.	Area of land in acres.	Purchase money.	Упт ber of саяея.	Area of land in acres,	Ритећаве топеу.	Number of cases.	Area of land in acres.	Ρ υτς ρα s e
	1	1	Rs.			Rs.			Rs.			Rs.			Rs.			Rs.
District totals of six years, 1868-69 to 1873-74.	8-69 2,822		12,456 3,35,274	:	50	:	1,772	28,565	2,71,583		:	:	:	: *	1	:	:	:
District totals of six years, 1874-73 to 1879-80.	4-75 3,228		13,739 3,86,639	1,938		11,531 2,99,431	1,198		11,808 1,84,247	2,539	33,242	33,242 4,50,653	230	, 1,623	15,717	817	31,639 1,26,683	1,26,68
District totals of five years, 1880-81 to 1884-85.	2,1	80	6,563 2,48,006	3, 1,397	5,371	2,34,075	1,006		6,684 1,16,032	1,597	16,811	3, 85, 844	190	126	23,170	80	671	9,978
District totals of five years, 1885-86 to 1892-93.	5-86 18,459		36,478 17,64,079	4,166		13,673 5,58,632	14,957		62,855 12,64,870	5,395		52,375 8,37,115	7,235			:	:	:
1885-86	1,085		5,605 1,93,407	744		2,668 1,06,668	1,407		6,239 1,23,429	1,024	16,232		534	1,614	46,117	:	:	:
	3,780		6,248 2,98,594	805		2,094 1,00,948			8,019 1,82,787	712	4,584	606,66	6969	2,008	52,570	:	:	:
1887-88	4,194		6,897 3,54,803	106		1,15,518			25,906 2,31,110	1,206	7,962	1,50,619	2,585	4,263	97,830	:	:	:
	5,052		8,731 4,27,334	-		3,319 1,32,351		-	0 689 3,93,491	1,502	6 883	6,714 2,82,714 6 883 1 18 308	1.635	4.860	4.860 1.33.397	: :	: :	: :
1889-90 District totals of three years fr 1890-91 to 1892-93.	4,348 from 15,204		8,997 4,89,941 29,329 15,16,176	685 1,532		2,469 1,03,147 6,308 2,86,030	3,941 11,218		31,824 10,10,512	2,267	12, 572	2,572 3,00,614	5,840	20,562	20,562 4,92,018	:	:	:
1890-91	3,589		6,923 3,60,934	310	1,923	38,676	2,769		6,305 2,14,582	544		74,208	1,499	4,754	93,934	:	:	:
	6,159	-	0 754 5 59 109	634	1,919	1,919 1,37,045 9 466 1 10 306	4,925	-	15,611 4,66,894 9.908 3.29.036	867	3,624	3,624 1,11,592 5,422 1,14,814	2,240	7,716	8,092 2,18,389 7,716 1,79,699	: :	: :	: :

•

۰.

### Table No. XXXII,-showing SALES and MORTGAGES.

Norg. - These figures are taken from Blatchenta Nos. XXXV and XXXVB of the Revenue Admit Nos. X A and X B of the Agricultural Statistics and Revenue Report. • The figures for non-agriculturists for "redemption " from 1886-96 to 1892-93 are not available.

٨

٦

,د

### Rawalpindi District.

-

### Table No. XXXIII,---showing SALE of STAMPS and REGISTRATION of DEEDS.

.

•

xxxvii

-													·
• 1		2	3	4	5	6	7	8	9	10	11	12	13
		INCOME	FROM 8	LE OF ST	TAMPS.		Oprea	TIONS OF	<b>у</b> тне R	EGIST BATIO	N DEPA	BTMENT.	
		Receip rupe		Net inco rupe		Numbe	r of dee	ds registe	ered.	Value of p	rope <b>rly</b> (	fected, i	n rupees.
YEAT	R.	Judicial.	Non-judicial.	Judicial.	Non-judicial.	Tonching immoveable property.	Touching moveable pro- perty.	Money obligations.	Total of all kinds.	Immoveable property.	Moveable property.	Money obligations.	Total of all kinds.
1877-78		80,887	26,093	89,555	25,210	2,301	17)	157	2,629	8,81,317	51,324	1,20,272	10,55,91
1878-79		91,276	36,754	84,449	35,144	2,366	145	110	2,621	9,20,109	17,441	1, <b>32,1</b> 86	10,69,73
1879-80	••••	1,04,153	54,191	93,185	51,961	2,399	37	128	2,561	10,03,232	10 <b>,24</b> 6	58,653	10,72,13
1850-81		1,33,561	67,018	1,21,112	61,030	2,421	29	104	2,554	14,16,436	29,861	62,086	15,08,38
1851-82		1,48,703	73,521	1,36,026	70,151	2,473	26	106	2,605	12,09,237	15,026	1,34,842	13,59,10
1882-83	•••	1,45,276	65,733	1,31,456	62,533	2,026	35	66	2,127	9,72,883	23,854	51,242	10,47,97
1983-94	•···	1,61,519	64,450	1,49,199	61,609	2,008	21	71	2,100	13,88,835	13,526	47,644	14,50,0
1684-85	•••	1,52,015	55,583	1,38,684	53,168	2,136	18	42	2,196	10,53,477	5,356	34,200	10 <b>,9</b> 3,0
1885-86		1,37,074	57,591	1,24,464	54,853	2,158	24	61	2,248	11,06,113	33,175	<u>(4</u> ,371	11,63,6
1886-97		1,25,587	59,258	1,10,822	56,542	2,366	31	4	2,437	15,45,101	70,793	22,971	16,38,8
1487-88	•••	1,22,934	68,224	1,11,052	64,770	2,715	31	43	2,789	14,57,189	24,258	47,941	15,29,3
1558-89		1,19,225	67,583	1,15,394	64,136	2,562	2H	34	2,624	15,84,358	14,485	28,132	16 <b>,2</b> 6,9
1889-90		1,17,431	59,240	1,13,739	55,607	2,156	23	25	2,204	13,36,239	4,25,126	26,928	17,88,2
1890-91		1,12,517	59,728	1,09,661	57,248	2,311	13	22	2,346	15,32,100	<b>54,</b> 904	6,028	15,93,0
1891-92		1,09,497	65,61	1,06,800	63,263	2,831	16	45	2,892	24,21,329	20,240	33,319	24,74,
1892-93		1,13,335	71,933	8, <b>1,10,</b> 386	68,012	5,112	19	37	5,168	1 30,78,134	6,40	6 41,895	31 <b>,2</b> 6.4

NOTE.-These figures are taken from Appendix A of the Stamp, and Tables Nov. II and III of the Registration Report.

٠

TTT	vi		
~~~	¥ 4	4	¥.

Table No. XXXIII A,-showing REGISTRATIONS.

### [ Punjab Gazetteer,

٦

à

ł

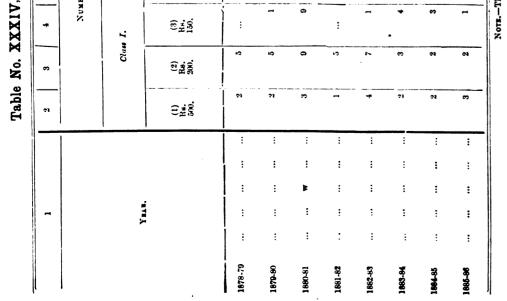
-		4	~~~~	,	•	-	1				-	-	•		•	-			-	_	-	-	-	-	-	-	-
												~	NUMBER	E OF	DEEDA	OF DEEDS REGISTERED.	STERE										
			1881-85.		2	1855-86.		Ĩ.	1856-57.		16	1887-88.		Ĩ	1688-59,			1869-90		Ĩ	1890-91.		18	1891-92.		1892	1892-93.
TARSIL.	3	Compulsory.	Optional.	.ІвзоТ	Compulsory.	Optional.	T'otal.	Compulsory.	.InnoiteO	.[ajoT	Compulsory.	.lanoitqO	Total.	Compulsory.	Optional.	Total.	Compulsory.	Optional.	Тоѓај.	Compulsory.	Optional.	.IRJOT	Compulsory.	Optional.	.[BioT	Compulsory. Optional.	Тосы.
Regis trar, Ráwalpindi	lpindi	23		36	<u></u> ;1	:	81	ន	-	101	65		ŝ	ŝ		2	10	:	1 2	21		8		<del>د</del> . ا	13	Ξ	
<b>Bu</b> b-Registrar, Ráwalpindi	áwalpindi	- 280		333 1,113	767	263	1,030	868	256_1	1,154	108	227	1,121	280	112	1,148	5	183	954	889	33	1,079		- 41	1,246 1,	1,320	757 2,077
Sub-Registrar, Tahsil walpindi.	Tahsíl Rá-	30	Ŧ	19	-	ŝ	87	37	-12	11	18	<b>6</b>	145		50	lē	÷1	3	69	-	fe	5.5			105	: 	:
Sub-Registrar, Cantonment Ráwalpindi,	antonment	25	85	170	127	16	215	2	-16	177	\$	<b>6</b>	174	8	6.8	168	2	87	175	16	7	165	ີ 3 <sup>-</sup>	67	159	.12	67 152
Sub-Registrar, Attock.	Tahsíl	206	28	293	227	87	314	253	2	323	310	<del>5</del> 2	395	697 097		341	274	54	328	279	8	317	333		361	381	10
Sub-Registrar, Kabuta.	Tahsil	128	63	190	106	4	151	8	55	150	155	37	192	165	61	181	124	11	138	124	- 16	0#1	110	1	152	245	134 379
Sub-Registrar, ) Station.	Murree	18	9	7	6	10	1	ж <sup></sup>	- <del>-</del> -	e.	0		x	- ı; -		10	e	:	9	2		13			10	<del>0</del> 1	
Sub-Registrar, Murree.	Tabaíl	11	8	17	18	a	27	2	- <u>2</u> 2	64	ลิ	8	99	13	5	12	-9 -	57	10	12	31	61	10		68	47	2:3
Sub-Registrar, Pindigbeb.	Tabsfi	220	241	367	313	141	2	263	-8	3.59	359 1	1:1	510		120	380	131	68	323	256	20	326	241	35	325	268 1	175 443
Sub-Registrar, Gujar Khan.	Tahsil	223	82	308	261	62	328	280		335	276	2	327	331	37	36	267	12	201	304	3	354	371 1	201	176	882	672 1,554
Sub-Registrar, Fatehjang.	Tahsíl	85	12	26	111	ž	128	3118	8	TFI	135	16	151	15	36	169	101	15	116	103	1-	110	160	N	167 2	219	55 274
Total District	:	1,791	875	2,666 1	1,801 8	808	2,702 2,	2,102 80	800 2,5	2,902 2,	2,347 76	764 3.	3,111 2,	2,314 6	626	2,940	1,948	13	2,50; 2	2,107	123	2,613	2,422 6	68.3	3,105 3,460	60 1,936	36 5,306

### Rawalpindi District. ]

											^
16	вэалээй г	foidw ai ae	Number of village are granted.	<b>1</b> ,11 <b>4</b>	:	196	176	ភ្	189	164	176
14		•899	l lo tanoma fatoT	38,971	41,010	28,875	19,785	23,700	22,258	19,185	18,070
13		.894 <b>n</b> 90	Госа литрег ог 1	20,123	19,575	1,405	1,256	1,540	1,733	1,294	1,191
12			(3) Re. 1.	14,601	13,163	:	i	:	:	;	
п	-	Clans III.	12. 12. 12.	3,875	4,581	:	;		i	:	
10	J			1,124	1,222	:	÷	:	:	:	
6	AND GRAI		(4) Rs. 10.	390	431)	995	1,016	1,178	1,300	1,020	•
80	ACH CLASS	н.	(C 33 3	92	121	270	17	26	545	160	191
7	NTED IN E	Clum II-	(2) 8. 30.	§i	96	98	3		Ę.	S	9
29	LICETARES GRANTED IN EACH CLANS AND GRADE.		(1) 75.	10	-4	13	æ	11	21	16	q
5	MBER OF LIC		(f) (f) (f) (f) (f) (f) (f) (f) (f) (f)	10	10	5	ñ	19	21	10	
	KBE										

xxxix

.



Digitized by Google

-

-

•

1

xl

2 3	CLASS CLASS L. II.	R. R. 750. but less but less thun thun R. 750. Rs. 1,040.	Xumber of assesses. Amount of tax.	Rs.	519 8,235 203 4	Tabafl detail for 1892-03-	Ráwalpindi tahsíl 203 2,075 86 1,	cantonment 53 530 31	75 750 38		Murree tahsil 96 969 13	cantonizent 5 50 2	96 960 32	134 1,340 37	76 760 13
5 6 7	CLARS DILL	Zz. 1.000 zz but test thun 000. Rs. 1,250.	А шопие оf сях. У ширет оf аяке-кеек. А попие оf сих.	Rs. Rs.	1, 405 163 3,303		1,300 68 1,403	165 20 100	585 13 260	S00 10, 20	196 7 1.14	30	11 280	555 21 420	195 8 160
8	CLASS IV.	Rs. 1,250 but less 1hin 0. Rs. 1,500.	Zumber of assesses.	R4.	3 92 2,561		39 1,097	0 11 305	0 8 224	3	0 2 [54]		0 8	0 16 415	- 113 -
10 11	CLASS V.	Rs. 1.500 but less than Rs. 1,750.	Yumber of assesses.	- Rs.	62 2,1156		[()5 [()5	8	- <del>1</del>	1 35	2 12 12	1 35	4 140	10 350	4 210
12 13	CLANS VI.	Rs. 1,750 but less than Rs. 2,000.	Хитрег оf азвевчесь. Анюнис of tax.	Rs.	41 1,712		131 636	<b>.</b> 2	102	3 126	7 7	<u>ี</u> ย	12	* 336	4 168
14 15	CLASS VIL	Rs. 2,000 but less thun Rs. 2,500.	Xumber of assesses.	Rs.	31 2,582		185,1 72 .	-1 301	1 53	:	4 20M	3 164	:	:	9 143
16 17	CLASS VIII.	Re. 2,500 but less thes Re. 5,000.	Number of assessees. Amount of tax.	Rs.	4-1,165		24 2,125		6 615	3 216	:	2 157	:	9149 6	10
18 19	CLANS IX.	Rs. 5,000 but less then Rs. 10,000.	Хитрег 0f имеекчеев. Апочи of tax.	R.	23 1,053		12 2,035	7 1,310	:	:	:	304	:	:	2 200
20 21	CLASS X.	Rs. 10,000 but less than Rs. 20,000.	Хитрег оf навенеев. Атоипс of на.	Rs.	7 2,237		1,346	:	:	:	:	3 801	:	:	:
22 23	CLASS XI.	78. 20,000 but less than R., 30,000.	Zumber of assessees.	Кв.	1 675		1 675	:	:	:	:	:	:	:	
24   25	CLASS XII.	R. 30,000 but less then R.	Zumber of assesses. Amount of tax.	Rs.	:		•		:	:		:	:	:	
26 27	('tyss XIII.	R	Хиплег оf аккемеея. Аполи of tax.	Rs.	1 1,055		1 1,055	:	:	:	:	:	:	:	: 
28 29	CLASS XIV.	R. 50,000 but less than R.	Хипфет оf авеексев. Апонис of tax.	Rs.					:					:	:
30 31	CLASS XV.	R*, 1,(11),(101) and ocrr,	Zumber of assesses.	R>.	: •;		:	:	:		:				

### [ Punjab Gazetteer,

•

à

•

Digitized by Google

### Rawalpindi District.]

7

,-

-+

Table No. XXXV,-showing EXCISE STATISTICS.

•

1		2	3	4	5	6	7	8	9	10	11	12	13	14	15
•			FERME	NTED I	lQUORS			INT	OXICATI	NG DRUG	s.		Excise	REVENUE	FROM
		Distil-	Numb retail		Consun in gal	nptions llons.	Numbe reta licent	il	Consu	mptions	in maun	uds,			
¥елл	к.	Number of Central leries.	Country spirits.	European liquors.	Rum.	Country spirits.	Opium.	Other drugs.	Opium.	Charas.	Bhang.	Others.	Fermented liquors.	Drugs.	Total.
1877-78		2	28	39	774	3,525	7	7	194	19	12	115	Rs. 38,346	Rs. 30,780	Rs. 69,126
1878-79			28	38	867	3,739	7	7	324	$28\frac{1}{4}$	344	354	35,555	26,815	62,370
879-80		1 1	2 28	36	1,306	4,841	7	7	40	36			38,747	20,409	59,156
880-81		6	2 29	73	1,471	4,886	7	7	48 <sup>8</sup>	34	7支		42,089	33,067	75,156
881-82		1	29	83	1,889	3,397	7	7	39월	$22\frac{1}{4}$	201	104	38,848	31,320	70,16
1882-83			2 29	85	935	4,882	7	7	39 <sup>1</sup> / <sub>3</sub>	$22\frac{1}{4}$	$20\frac{1}{2}$	rije.	46,734	33,955	80,68
1883-84			2 29	95	1,388	8,220	7	7	411	26	111	14	49,869	29,235	79,10
1884-85			2 29	58	1,726	7,508	7	7	36)	29	11	ł	53,064	38,522	91,58
1885-86			2 28	51	1,580	7,424	7	7	$47\frac{1}{3}$	44	7훞		57,285	42,604	99,88
1886-87			2 28	49	1,773	7,568	7	7	415	334	2월		58,105	39,620	97,72
1887-88			2 30	50	2,030	8,035	8)	*85	454	$46\frac{3}{4}$	91		60,752	34,449	95,20
1888-89		-	2 30	46	1,831	7,515	79	79	38	334	$16\frac{3}{4}$	ł	83,481	33,852	1,17,33
1889-90			1 23	45	1,652	7,384	79		38}	33	191	1	84,304	38,459	1,22,76
1890-91		-	1 25	33	2,711	9,295	109	109	36)	291	141	8	95,791	• 31,254	1,27,04
1891-92			1 23	3 32	4,509	8,471	92	92	401	331	$17\frac{1}{2}$	7	1,12,563	31,571	1,44,13
1892-93			1 23	3 32	4,785	9,024	92	92	374	29	145	6]	1,06,074	36,559	1,42,63

Nots.-These figures are taken from the Statements appended to Excise Administration Report. • Out of these, 77 shops are for the retail wend of both opium and other drugs.

Digitized by Google

**t**li

1

•

° •

xlii

•

### [ Punjab Gazetteer,

4

1

٨

ļ.

-

-

Table No. XXXVI.-showing the INCOME and EXPENDITURE of DISTRICT FUNDS.

	1		2	3	4	5	6	7	8	9	10	11	12	13 .
			ANNUA 1	L INCOM RUPERS.	EIN				AL EXPE	NDITUBE	IN BUP	EBS.		-
Ŷı	EAB.		Provincial rates.	Miscellaneous.	Total income.	Local rates refunds.	Establishment.	District post and arbori- culture, i.e., scientific and other minor De- partment.	Education.	Medical.	Miscellaneons.	Contribution from Local to Provincial.	Public Works.	Total expenditure.
187 <del>4</del> -75					45,174		1,281	+300	11,312	4,883			19,907	37,973
1875-76		•••			46,732		1,855	2,074	12,454	5,354	120		24,640	46,407
18 <b>76</b> -77					50,434		2,221	990	11,941	10,100	620		23,990	40,862
1877-78					43,580		3 <b>,29</b> 0	1,118	12,931	10,732	120		16,218	41,400
1878-79					41,750		2,126	432	12,930	10,807	818		15,074	42,187
1879-80			61,090	2,600	63,690		1,385	978	12,063	12,212	272		29,072	55,982
1890-81			57,180	4,302	61,572		1,240	1,287	1 <b>2,39</b> 0	10,650	229		22,596	48,39:
1 <b>8</b> 81-82			60,926	1,963	<b>62,8</b> 89		2,284	2,239	12,929	10,110	400		20,012	47,97
1882-83	í		60,702	1,684	62,386		1,793	1,493	12,957	11,481	204		6,405	34,33
1883-84			60,959	671	61,630		3,191	2,391	16,681	12,332	260		14,436	49,20
1884-85			<b>60,</b> 880	1,181	62,061		4,463	1,818	17,028	10,263	228		8,341	42,14
1885-86	•••		68,129	2,347	70,476	18	4,596	1,270	16,983	11,766	545	8,238	9,604	53,02
1896-87			80,378	4,616	84,994		5,100	2,528	26,292	11,485	1,56)	10,493	11,147	68,63
1887-88	•••		76,311	10,506	<del>8</del> 6,817		5,858	3,735	20,596	12,868	4,798	11,250	26,254	85,35
1888-89			76,383	10,381	86,764	8	6,063	3,765	21,167	16,114	936	20,488	34,186	1,02,72
18 <b>89-9</b> 0	•••		84,816	16,449	1,01,265		6,376	3,573	21,652	11,622	9,305	16,443	19,876	89,04
1 <b>89</b> 0-91	•••	•••	81,434	6,944	88,378		7,556	2,733	21,628	11,974	3,443	15,966	, 17,180	80,48
1891-92			75,608	6,088	82,506		5,868	3,304	23,654	13,813	3,000	15,372	24,378	89,48
1892-93			81,307	7,618	<b>89,</b> 015	4	6,423	3,339	22,757	15,193	2,286	15,277	25,507	90,78

Norz.-These figures are taken from 1674-75 to 1888-89 from Appendices A and B to the Annual Review of District Fund operations, and from 1869-90 to 1892-93 from Statements Nos. II and III of the same Review, \* Excludes district post,

36 37			Un- uided.	Scholars.		ŀ			:: ::	: : 			:	:		-						: :	:	1 1 1 1	:		:	. :	:	:	:				
33		LAR.		Scholars.			205 126	:		::	-	054	416	2	311	142	370 <sup>.</sup>		ľ	1,029	953	9:34	1,008	080	1,119	888	146	122	669	23		8			
37	ŕ	EENACULAR.	didrd.	.#looils8			<del>91 91</del>	: :		: :	:	.9	5	<b>G</b> 4	0	21	n 4		ĺ	82							88	12	23	2	5	ន	İ		
8	SUBOULS	<b>_</b>	-""- "(p).	Scholars.		-	3,562	3,083	2.57	5,292	202	177	3,000	99	1.523	9.690	4,415	-	[	:	: :		;	; ;	:	:	:	3	2	1		8	ļ		
32			Govern- ment (Bourd).	.alooda3		-	64														: :		:		:	:		1 69	-			-			
31	ARY			aralodo2		-	::	: :	;	: :	-	:	•	:	: :	;	: :		ŀ	:	: :		;	;;	:	:	:	: :	:	:	:				
<b>3</b> 0)	PRIMA		l'a. aided.	Rebools.			:	1 1		: :	•		:	:	: :	:	: :			:	: :	1		: ;	:	-	:	: 1	:	:	:		ł		.10
20	-	.184.	ed.	Scholars.			: :	ŧĘ.	8		;	: :	;	:	: :	:	: :			:	: æ		2 142		:	:	:	: 1	:	:	:			columns 32 to 37.	5
8		ENGLISH	Aided.	.alooda3		-					:	: :		:	: :	:	: :		1.	:					:		:					_	inde		
27			Gurern- ment Bourd).	Scholars.						122				_		_				—	: :	_						-					ipu		
8			(Bou	Schools.		-			: :	; ;	:		_	-			• •	·		-	_	_	-	: : : :	_	-	:		_		-	_		den i	
- 32			Un- aided.	Schulars.						::								·	-					:: ::					_	_				1	CULINA
3 24		A R.		Schools.		-			· · ·								· · ·		-			 			-		:		_				Schoole	oppon Prns.	
5		EBNACULA	Aided.	Echola.									-	:	: :	:	: :		-	:								_	_				1	59	-018
	LS.		·'				724	ិតខ	1	27	0.36	1.001	3993	35	1999	1.6	103		ŀ	••• •••			:	. :	:		:	: :		:	:	. :	enter 1		
0 21	SCHOOLS	-	Goerrn. ment (Bourd).	Scholars.	Ys.	-	**	44	•								2 2	ILS.			; ;	. :	;		-		:	_				_		clade	CIER
19 20			1	1	R BUY		-			: :		: :		:	: :		231	GIRLS					;				;						mer.	170E	н, 14
-1	AIDDLE		l'n- uided.	Schola.	S FUR					: :		. :	:		: :	:		FOR		:		; ;		::			:						-		THOM:
12	IN	184.		Scholars.	FIGURES	-	173	23				. :	:	:	: :	:	: :	FIGURES		1 85 1 85	DA O	: :		•	:		:	: :		:	:			5>	
16		ENGLISH	Aided.	Schools.	FIG		201	20 N	0				;		•		: :	FIGU				: :	:	۰.	:		;	: 1		:	:	: :	3		9779
15			Govern- ment Board).	Scholara.					: :	: :	809	6.5					6.6			:	:	: :	:	: :	:	1	:	: :	. :	:	:	: :	1 806	Tepreret	bre
1			Gocern ment (Board)	Schools.		-	: :	: :	: :	: :	e1 (						n n		-	:	: :	: :	-	: :	-	-	:	-		_	_				1 04-2
			Un. aided.	Scholars.		.	::	. : :									• •	- ]	-				_	<u> </u>									fmm 1001 04	EN 1997	
12		TB.		Schools.		-		<u> </u>	: : 	: : 								-	-					: : 			:			_	-	_		1 1 1 P 1 P 1 P 1 P 1 P 1 P 1 P 1 P 1 P	
10	:	VERMACULAR.	Aided.	Scholars.		-			: : . :	: : 									-	: ;				: : : :	:			_		_		: : : :		198 1	707
ă 8	s.	VERI		Bcholars.		1										_		•	-	:				· ·		-	:			-	_			-These ngures ind boys from 1886-87	101
	SIOOH		Govern- ment. Board)	Schools.		!							4					-				- <u>`</u>					:	-			_		Ē	Pod	100
	2			Scholars.		Ì		:				-						•		:	; ;	: :	:	::	:		:	_			_			LOT A	101
8	нын		l'n- vided.	Schools.																	:	: :	:	: :	:	-	:						[	laure	21120
ŝ	Ч	168.	ÿ	Scholars.			316	34	12	្តត	975	198 198	674	929	202	6.5	52 22 23 23 23 23 23 24 25 25 25 25 25 25 25 25 25 25 25 25 25	1		:	; ;	: :	:	: :	:		:	: :	:	:	:	: :		The figures for	THE
•	ļ	ENGLINE	Aided.	Schools.		-			- 64 (	N N	61	N ~	-					-	-	:	: :	: :	:	: :	:	:	:	: 1	:	:	;	: :		-	
		-	-"			-	; ;	:	: :	: :	÷	: :	: :	:	:	: :	: :	•	ŀ	:	: :	; ;	:	: :	:	:	:	: :	:	;	:				
-			Gurern- ment (Board).	Schools.			: :	:	:	: :	:	: :		÷	:		::		-	:	; ;	: :	:	: :	÷		:	: :	:	:	:	:			
			.:				: :	į	: :	: :	:	:	:	:	÷	: :	: 1	1		:	: :	: :	:	: :	÷	:	:	: :	:	:	:	: :			
-			Y EAE.				-78	8 5	5		38	5 F	<b>?</b>	<b>7</b>	8; 3	12	8 <b>5</b>			52	2.8	68	5	ê 2	39	8	1886-87	8 <b>2</b>	8	58	23	32			
							167-79		1	22 B	4	-98 199	100	\$	ŚŚ	ä	38			È	102	8	100	1962-94	38	Ś	8	ž Ś	8	88	100	3			

### Rawalpindi District ]

1

1

**x**liii

-

Digitized by Google

## Table No. XXXVIII,-showing the WORKING of DISPENSARIES.

xliv

"18			1892. 1893.	25,354 21,323	5,433	2,594 4,984	5,025 4,522
17			1891.	19,329	:	2,284	3,295
16			1890.	18,937	:	3,217	4,417
15			1889.	17,536	:	3,226	4,266
14			1888.	14,333	:	3,161	4,826
13			1887.	14,237	:	2,519	4,553
12	EATED.		1886.	13,390	:	1,932	3,032
11	LENTS TR		1885.	13,167	:	2,565	4,176
10	NUMBER OF PATIENTS TREATED.	Men.	1884.	9,863	:	3,112	3,524
6	NUMBEI		1883.	14,118	:	3,110	6,405
80			1882.	11,771	:	3,113	490
2			1881.	10,549	:	3,155	4,051
9			1880.	10,860	:	3,169	4,851
10			879.	12,358	:	3,030	4,207

[ Punjab Gazetteer,

9,026

7,196

7,117

7,181

6,724

7,267

6,801

5,385

5,411

5,834

4,639

4,380

5,240

8,774

10,497

8,452

10,358

10,982

9,386

7,253

5,751

5,123

5,520

5,380

3,982

3,703

4,427

7,189

6,903

5,970

6,500

6,797

5,513

4,517

4,401

4,384

5,599

8,037

5,850

7,394

4,310

1

4,753

4,087

5,980

3,350

4,395

2,708

5,334

4,563

6,326

5,073

3,913

2,520

2,014

3,224

9,049

8,164

8,657

8,515

6,323

6,462

6,560

7,056

6,439

6,610

6,723

6,156

5,800

1,302

3,564 4,138

4,596

5,265 ;

4,851 :

4,460 :

4,011 :

3,850 :

3,765 :

3,973

6,786

5,569

5,002

5,053

:

:

;

ł

;

1

4

٦.

.

|

1		63	~	4	10
NAME OF DISP	DISPENSARY.	Class of Dispensary			
			1877.	1878.	1879.
Ráwalpindi	1	Civil Hospital	12,734	15,304	12,358
Ráwalpindi City	Branch	2nd Class	:	:	:
Attock		1st Class	3,281	3,608	3,030
Hasan Abdál		2nd Class	4,344	3,460	4,207
Hazro	1	2nd Class	3,564	4,473	4,127
Kabuta		2nd Class	2,789	4,150	4,333
Murree	1	2nd Class	4,274	3,360	4,121
Pindigheb		2nd Class	5,733	6,407	5,401
Gujar Khan	. 1	2nd Class	4,845	6,011	5,861
Fatchjang	1	2nd Class	6,500	3,955	6,431
Domel			:	1	:

Digitized by Google

# Table No. XXXVIII,---showing the WORKING of DISPENSARIES--continued.

.

Ý

,

32 33 34 35 36			1889. 1890. 1891. 1892. 1893. <b>23</b>	4,422 4,371 4,818 8,122 9,576	1,204	501 503 413 382 1,014	1,682 1,516 1,019 1,614 1,498	3,093 3,050 2,587 3,433 2,340	2,447 2,419 2,513 2,319 2,608	876 840 988 501 771	2,743 3,686 4,134 3,522 3,875	2,132 1,856 1,633 2,481 2,294	1,570 1,730 1,379 1,578 1,819	
31	D.		. 1888.	3,064 3,464	:	579 467	1,608 1,806	2,033 2,668	1,579 1,981	1,186 528	1,673 1,601	2,276 1,857	1,133 1,548	
29 30	PAUENTS TREATED.	л.	1886. 1887.	2,929 3,0		426	1,464 1,	1,427	1,685 1,	738 1.	1,717 1	2,196 2	1,085 1	
28	0 E	Women.	1885.	2,322	:	201	1,749	927	1,641	815	1,917	1,831	969	
27	NUMBER		1884.	2,054	÷	212	1,239	1,397	3 1,980	2 762	9 1,976	2 2,090	0 1,205	1
26			1883.	7 3,341	:	9 479	4 2,124	1,491	38 2,273	265 282	871 2,209	58 2,432	1,812 2,550	1
25			1882.	8 2,987	:	420 429	94 2,314	94 1,365	08 2,268	720 23	2,070 2,887	1,212 1,658	1,237 1,8	
24			1881.	55 5,138	:	619 4	1,736 1,794	1,799 1,394	2,896 1,108	306	1,970 2,0	1,682 1,5	1,101 1,3	1
33			. 1880.	3,890 3,155	:	696	1,760 1,7	2,351 1,3	2,656 2,6	446	2,282 1,	1,929 1,	1,269 1,	
			8. 1879.	3,844 3,8	:	1,156	1,695 1,	1,181 2,	1,847 2,	231	1,843	1,550	1,900	
20 21			1877. 1878.	~		1,111 1	1,454 1	1,019 1	1,156 1	239	1,925	1,333	944	
	Class of	Dispensary.	31	Civil Hospital	2nd Class	1st Class	2nd Class	2nd Class	2nd Class	2nd Class	2nd Class	2nd Class	2nd Class	
				:		1 :	1	:	:	:	1	:	1	
		SPENSA		:	y Brai	:	1	1	1	1	1		1	
		NAME OF DISPENSART.		Ráwalpindi	Ráwalpindi City Branch	Attock	Hasan Abdál	Hazro	Kahuta	Murree	Pindigheb	Gujar Khan	Fatehjang .	Domel .

<u>.</u>	
xlv	i

Table No. XXXVIII,-showing the WORKING of DISPENSARIES-continued.

			37	38	39	40	41	42	<del>24</del>	44	05	40	15.	R	DE.	8	10	03	03
Nue of Descent		Class of								NUMBE	NUMBER OF PATIENTS TREATED.	IRNTS TA	ZEATED.						
1917 SO 5 1191	EN642Y.	Dispensary.									Chil	Children.			-				
			1877.	1878.	1879.	1880.	1881.	1882.	1883.	1884.	1885.	1886.	1887.	1888.	1889.	1890.	1891.	1892.	1893.
Ráwalpindí	- 1	Civil Hospital	4,187	6,021	5,159	4,837	6,606	3,663	3,605	3,443	4,063	4,747	4,736	5,951	6,615	6,324	6,201	10,708	10,580
Ráwalpindi City Branch	Branch .	. 2nd Class	:	:	:	:	:	:	:	:	:	:	:	:	:	:	:	:	2,157
Attock	1	1st Class	640	820	870	199	373	690	138	698	829	993	1,273	905	1,059	1,055	887	662	1,457
Hasan Abdál	:	2nd Class	884	892	222	502	551	1,395	1,751	1,124	1,370	1,393	2,195	2,759	2,378	2,375	1,373	2,172	1,921
Hazro `		2nd Class	1,250	601	711	1,487	561	1,217	1,668	1,886	2,059	2,259	3,815	4 445	5,630	4,626	3,906	4,682	3,757
Kahuta		2nd Class	1,567	1,630	2,144	738	1,054	3,991	3,053	3,557	3,211	3,428	4,293	4,366	5,269	4,916	4,643	5,129	4,787
Murree		2nd Class	443	233	218	198	180	330	387	803	1,076	900	1,215	662	783	525	1,124	582	756
Findigheb		2nd Class	405	1,120	180	1,257	1,817	2,637	2,061	1,949	1,705	1,713	- 1,960	2,273	4,076	3,936	3,619	4,035	3,698
Gujar Khan	:	2nd Class	552	725	384	720	637	1,524	1,497	1,938	1,915	2,448	2,779	2,567	2,521	2,297	2,382	3,877	3,348
Fatehjang		2nd Class	2,778	3,937	2,247	2,346	2,558	2,900	2,483	2,292	2,520	2,860	2,940	2,966	2,696	2,859	3,045	4,363	4,048
Domel			:		1	:	:	:	:	:	:	-	:	:	:	:	1,140	431	:

ļ

•

+

•

4.

# Table No. XXXVIII,-showing the WORKING of DISPENSARIES-continued.

٠

۲

1

ł,

63         64         65         60         67         68         69         70	TREATED.		ict ] 1887. 1887. 1889. 1890. 1891. 1892. 1893.	22 21,006 22,037 23,748 28,573 29,632 30,348 44,184 41,479		15 3,351 4,371 4,533 4,876 4,775 3,584 3,638 7,455	05 5,880 8,356 9,391 8,32g 8,308 5,687 8,811 7,941	00         9,437         13,131         16,490         19,715         18,034         14,945         18,612         14,871	38         9,514         10,380         11,800         14,513         13,835         13,126         14,351         14,674	17 6,300 7,735 3,808 6,054 4,715 8,002 5,170 6,280	78 9,990 10,095 10,197 15,334 16,270 15,917 16,606 18,195	31         11,425         12,322         11,148         11,834         11,270         11,211         15,384         14,061	54 7,795 8,084 8,974 9,117 9,854 8,562 10,532 13,348	
61 62	ER OF PATIENTS	Total patients.	1884. 1885.	15,360 19,552	1   1	4,325 3,945	5,887 7,295	8,803 8,109	11,136 9,236	6,638 8,217	10,364 10,678	9,439 9,131	7 470 7,254	
60	NUMBER		1883,	21,064	:	4,327	10,280	8,539	13,363	4,582	10,880	9,763	11,819	
59			1882.	18,421	:	4,232	4,199	6,564	12,109	3,105	12,247	. 7,821	10,281	
58			1861.	22,293	:	3,948	6,396	5,658	9,556	2,914	10,043	6,529	8,797	
57			1880.	18,852	1	4,449	7,089	7,713	7,944	3,728	9,027	7,642	8,500	
56			1879.	21,407	:	4,596	6,744	7,189	9,133	4,785	8,670	8,174	8,947	
65			1878.	25,169	;	5,584	5,447	6,255	7,627	3,824	9,370	8,286	9,792	
54			1877.	19,709	:	5,032	6,682	5,839	5,514	4,956	8,063	6,730	10,222	
	Class of	Dispensary.		Civil Hospital	2nd Class	lst Class	2nd Class	2nd Class	2nd Class	2nd Class	2nd Class	2nd Class	2nd Class	
				:	nch	1 :	:		:		:	1	:	
		19 <b>19 19 1</b> 9		:	ity Bra	1	1	:	1		1		1	
		NAME OF U		Ráwalpindi	Ráwalpindi City Branch	Attock	Hasan Abdál	Harto .	Kahuta .	Murreo .	Findigheb	Gujar Khan	Fatehjang	

**xlv**iii

## -

1	1893.	1,465	:	190	139	280	173
	1892.	1,591	:	200	207	299	275
	1891.	1,147	1	172	193	315	228
	1890.	995	1	268	189	364	183
	1889.	885	:	212	149	206	164
	1888,	889	÷	196	336	322	160
	1887.	286	:	166	325	232	140
ıte.	1886.	807	:	139	186	180	131
In-door patients.	1885.	762	:	148	215	101	132
In-do	1884.	734	:	118	187	262	127
	1883.	270	:	159	222	209	153

### [ Punjab Gazetteer.

2.

:

:

-

:

:

:

i

}

ł

# Table No. XXXVIII,-showing the WORKING of DISPENSARIES-continued.

			11	22	23	14	22	26	
		Class of							
NAME OF DISPRNSART.		Dispensary.							
			1877.	1878.	1879.	1880.	1881.	1882.	-
Ráwalpindi	:	Civil Hospital	984	1,710	1,519	1,130	1,090	860	
Ráwalpindi City Branch	ch	2nd Class	:	;	1	:	1	1	
Attock	:	lst Class	260	356	236	194	142	177	
Hasan Abdál	:	2nd Class	302	300	250	294	211	219	
Hazro	- :	2nd Class	303	291	363	. 389	199	276	
Kahuta	:	2nd Class	83	149	141	89	66	1.11	
Murree	:	2nd Class	02	156	148	86	44	41	
Pindigheb	:	2nd Class	267	326	330	311	263	324	
Gujar Khan	1	2nd Class	252	422	439	203	216	174	
Fatehjang	1	2nd Class	126	179	288	132	100	105	
Domel	1:		:		1	1.	:	1	1

Digitized by Google

# Table No. XXXVIII,--showing the WORKING of DISPENSARIES-concluded.

¥

### 1

•

## [ Punjab Gazetteer,

1

1

## Table No. XXXIX, -- showing CIVIL and REVENUE LITIGATION.

	1		2	3	4	5	6	7	8	9
			Numbe	B OF CIVIL S	SUITE CONCE	RNING	VALUE 1	IN BUPRES O Concerning	P SUITS	
¥	¥		Money or moveable property.	Rent and tenancy rights.	Land and Revenue and other matters.	Total.	Land.	Other mutters.	Total.	Number of revenue cases.
 879			 9,6 <b>1</b> 8	<b> 5</b> 78	1,449	11,675	10,830	5,78,124	5,88,954	10,285
879			9,303	506	1,246	11,145	25,222	6,36,036	6,62,158	13,898
880			9,815	640	1,785	12,229	40,542	9,32,640	9,73,222	15,839
<b>381</b>			10,904	594	1,714	<b>13</b> ,212	24,925	12,47,453	12,72,378	13,333
382			11,236	1,023	2,102	14,361	28,052	9,53,910	9,82,562	10,076
<b>983</b>			11,815	1,041	1,394	1 <b>1,</b> 250	<b>26,</b> 751	15,05,577	15,32,328	
884			11,666	1,156	, 2,203	15,025	<b>81,</b> 610	10,66,598	11,48,208	
<b>98</b> 5			. 10,095	207	1,984	12,286	36,414	9,98,762	10,35,176	
886		•••	8,976	58	2,025	11,059	70,45 <del>4</del>	7,90,284	<b>8,60,73</b> 8	·
<b>8</b> 87			8,422	190	2,039	10,651	66,271	8,96,168	9,62,439	
88		•••	8,520	272	2,010	10,808	1,36,627	7,10,022	8,46,649	
<b>89</b>			8,053	267	2,058	10,383	1,00,000	7,49,965	8,49,965	
<b>89</b> 0			9,151	266	2,001	11,418	1,63,958	10,63,609	1 <b>2,27,</b> 567	
<b>9</b> 91			8,270	296	1,818	10,384	1,47,917	7,78,159	9,26,076	
ē93		<b>:</b>	7,971	375	2,160	10,506	1,74,687	8,31,278	1,05,965	
893			8,590	319	2,072	11,011	2,67,938	8,77,401	11,45,339	

Nors.-These figures are taken from Tables Nos. VI and VII of the Civil Reports for 1878 to 1880 and Nos. II and III of the Report on Civil Justice for 1881 to 1893 from District Office.



	1878	Brought to trial	Summons cases (regular)			t under 6 months 6 months to 2 years over 2 years	Find surcties of the peace Recognizance to keep the peace Give surcties for good behaviour
°	78	10,901 3,758 1,603 1,603 5,430 5,430 5,532 5,430 5,532 5,532	800 800 81 81 81 81 81 81 81 81 81 81 81 81 81		3,910 3,785 714 765 19 16 18 16 18 16 18 16 18 16 18 16 18 16 18 16 18 16 18 16 18 16 18 16 18 16 18 16 18 16 18 16 18 16 18 16 18 16 18 16 18 16 18 16 18 16 18 16 18 16 18 16 18 16 18 16 18 16 18 16 18 16 18 16 18 16 18 16 18 16 18 16 18 16 18 16 18 16 18 16 18 16 18 16 18 16 18 16 18 16 18 16 18 16 18 16 18 16 18 16 18 16 18 16 18 16 18 16 18 16 18 16 18 16 18 16 18 16 18 16 18 16 18 16 18 16 18 16 18 16 18 16 18 16 18 16 18 16 18 16 18 16 18 16 18 16 18 16 18 16 18 16 18 16 18 16 18 16 18 16 18 16 18 16 18 16 18 16 18 16 18 16 18 16 18 16 18 16 18 16 18 16 18 16 18 16 18 16 18 16 18 16 18 16 18 16 18 16 18 16 18 16 18 16 18 16 18 16 18 16 18 16 18 16 18 16 18 16 18 16 18 16 18 16 18 16 18 16 18 16 18 16 18 16 18 16 18 16 18 16 18 16 18 16 18 16 18 16 18 16 18 16 18 16 18 16 18 16 18 16 18 16 18 16 18 16 18 16 18 16 18 16 18 16 18 16 18 16 18 16 18 16 18 16 18 16 18 16 18 16 18 16 18 16 18 16 18 16 18 16 18 16 18 16 18 16 18 16 18 16 18 16 18 16 18 16 18 16 18 16 18 16 18 16 18 16 18 16 18 16 18 16 18 16 18 16 18 16 18 16 18 16 18 16 18 16 18 16 18 16 18 16 18 16 18 16 18 16 18 16 18 16 18 16 18 16 18 16 18 16 18 16 18 16 18 16 18 16 18 16 18 16 18 16 18 16 18 16 18 16 18 16 18 16 18 16 18 16 18 16 18 16 18 16 18 16 18 16 18 16 18 16 18 16 18 16 18 16 18 16 18 16 18 16 18 16 18 16 18 16 18 16 18 16 18 16 18 16 18 16 18 16 18 16 18 16 18 16 18 16 18 16 18 16 18 16 18 16 18 16 18 16 18 16 18 16 18 16 18 16 18 16 18 16 18 16 18 16 18 16 18 16 18 16 18 16 18 16 18 16 18 16 18 16 18 16 18 16 18 16 18 16 18 16 18 16 18 16 18 16 18 16 18 16 18 16 18 16 18 16 18 16 18 16 18 16 18 16 18 16 18 16 18 16 18 16 18 16 18 16 18 16 18 16 18 16 18 16 18 16 18 16 18 16 18 16 18 16 18 16 18 16 18 16 18 16 18 16 18 16 18 16 18 16 18 16 18 16 18 16 18 16 18 16 18 16 18 16 18 16 18 16 18 16 18 16 18 16 18 16 18 16 18 16 18 16 18 16 18 16 18 16 18 16 18 16 18 16 18 16 18 16 18 16 18 16 18 16 18 16 18 16 18 16 18 16 18 16 18 16 18 16 18 16 18 16 18 16 18 16 18 16 18 16 18 16 18 16 18 16 18 16 18 16 18 16 18 16 18 16 18 16 18 16 18 1	624 626 185 185 21 29 161 247	150 81 96 117 116 164
4	18H <sup>0</sup> .	14,348 5,089 2,182 6,726 42			4,707 986 988 108 268	144 144 152	174 155 165
	1981.	13,450 6,387 1,161 5,904 98	3,288 3,288 1,051 1,412 272 8 003	1 <sup>2</sup> 1 : :	4,203 900 56 12 12	717 176 184	38.53
9	1682.	12,217 5,203 6,021 6,021	4,160 1300 1,759 6125	10	4,554 700 20 17 17	23 8 23 8 23 8 23 8 23 8 23 8 23 8 23 8	109 79 219
2	1883.	13,635 1 4,364 1,241 5,545 76	4,004 484 1,680 1,680 8 207	S=22 :	4,600 19 13 13 13 13 13	566 190 19 61	828
	1884.	13,431 6,671 1,437 5,113 5,113	3,606 870 1,591 64 191		4,072 678 15 15 15 15	485 172 172 172	114 55 107
6	1885.	11,054 5,592 1,262 3,974 94	3,054 476 1,572 5 144		3008 3996 17 17 17 17	512 133 10 70	828
	1880.	10,734 1 5,646 1,071 3,746 65	3,006 135 1,791 1,791	<u> </u>	2,639 406 37 11 2 11 37	905 161 28 28	147 11 147
	1887.	11,033 5,344 1,218 4,161 99	2,433 470 2,456 2,456 2,466 49 408	1	3,071 411 20 20 	764 202 21 71	86 12 124
12	1888.	5,084 5,084 1,542 5,008 81	2,180 720 2,781 2,781	1	3,704 422 35 17 17	246 246 246 286 17	75 75 18 261
13	1869.	13,440 4,530 1,704 7,019 133	3,635 674 2,747 84	<u> </u>	6,310 6,310 16 16 1 7 	811 35 36 58	224 12 564
14	1800.	14,779 5,016 1,504 8,016 1,504 1,118	3.266 564 2,339 88 88 88	1 1 1 1 1 1 1 1 1 1 1 1 1 1 1 1 1 1 1	6,421 17 17 17 17 17 17 17 17 17 17 17 17 17	82 00 II 16	342
15	1891.	5,560 1,280 5,560 1,280 1,280 1,42	2,861 439 2,645 130 6 004	: 1 <sup>8</sup> 2	4,520 430 35 35 	8651 8750 551	2368 2368 236
16	1892.	13,987 6,416 1,046 6,285 81 81	3,203 428 2,731 129	<sup>29</sup> ::	4,529 457 38 38 38 38 38 38 38 38 38 38 38 38 38	77 <del>4</del> 395 19	381
17	1803.	13,231 6,575 1,624 4,735 132	3,600 143 2,156 189	1011	3,362 600 17 17 17	888 36 36	265 57 170

er,

2

- ,

rd 1 1

31

76

+ | |

<u>,</u>

. เมื่

-



1

Table No. XLI,-showing POLICE INQUIRIES.

•

١

•

			_								[]	Panjs	ab G	azet	teer,			:
8		1893.		37	61	320	349	16	31	1,001	8,942	-	:	8	8,362			
11		1892.		31	3	200	198	0	8	989	8,188	0¥	1	8	575'5			
16		1691.		8	\$	<b>F</b> 77	2967	~	16	818	8.18,8	1	8	101	8,671			
15		1800.	Ī	37	3	330	<b>10</b>	20	8	818	8,800	21	:	110	9,310			•
		1889.		20	33	88	1,320		8	1,334	3,136	97	1	86	3,229	۲		
13		1888.	1	19	3	400	1,654	17	æ	1,767	3,990	16	*	768	4,146	•		
13	0TXI	1687.		44	<b>9</b>	300	1,037	21	<b>55</b>	1,657	3,908	80	-	168	4,168			
n I	IQUIRED	1886.		12	3	208	1,080	20	36	1,000	2,433	80	49	111	3,555			
10	NUMBER OF CASES INQUIRED INTO	1885.	Ì	18	8	246	602	8	8	104	1,683	<b>5</b>	69	243	2,485			
a	(BER OF	1884.	-	2	3	273	699	6	31	808	1,637	10	8	170	1,813			
8.	NUN	1583.	Ì	16	88	នេះ	180	Ð	3	63	1,893	13	1	168	890'S			
		1882.	Î	8	33	177	7.46	169	R	776	1,929	8	5	161	280'8			
		1881.	1	18	8	178	661	160	27	756	1,808	13	90	129	1,945			
10		.0881		18	31	148	904	156	41	608	1,631	. 21	*	186	1,760			
•		1870.	Ì	12	8	165	389	171	13	887	1,750	11	~	113	1,865			
n	-	1878.	Ì	101	*	180	88	170	41	848	1,797	8	5	181	1,987			
		1877.	Ì	31	58	151	112	161	16	111	1,378	36	:	558	1,606		1	L
		NAME OF OFFICE.		Rioting or unlawful assembly	:	the perso	Total serious offences against property	Total minor offences against the person	Cattle theft	s against property	Total cognizable offences	ly, affray	Offences relating to marriages	Total non-cognizable offences	Grand total of offences			

-

Digitized by Google

# Table No. XXXVIII,--showing the WORKING of DISPENSARIES-concluded.

•

104		Distr	1893.	11,841	206	1,270	1,458	3,014	1,305	1,948	5,066	1,940	1,137	xlix	200 T003
103			1892.	10,429	:	1,559	, 1,580	2,115	1,815	4,380	2,027	1,292	1,402		
102			1891.	10,877	:	3,219	1,493	1,752	1,417	2,505	1,263	1,536	1,487	1,060	101 I) [] <b>1</b>
101			1890.	10,903	:	2,938	1,033	1,437	1,514	1,579	1,319	1,495	2,823		autrici,
100			1889.	8,251	:	3,328	1,270	1,500	1,495	2,139	1,193	1,286	1,497	:	mudna
66			1888.	8,270		2,750	2,181	2,197	1,842	1,478	1,627	1,815	1,844		1 01 1947
98	concluded.		1887.	6,847		2,022	1,644	1,639	1,718	2,143	1,434	1,647	1,474	:	IFOID dispensaries of hawaiping district, and for 199/
- 26	TREATED-CO	rupees.	1886.	7,225	1	1,093	1,457	1,671	1,153	1,685	1,341	1,991	1,323		lenn 11102 .
96		524	1885.	7,342	:	1,695	1,513	2,262	1,150	3,647	1,274	1,198	1,272		1 0001 0
95	OF PATIENTS	Expenditure	1884.	9,300	:	1,252	1,367	1,374	1,277	1,376	1,379	1,311	1,560	-	1007 1007
94.	NUMBER	I	1883.	8,883	:	1,553	1,710	1,295	1,810	1,739	1,529	1,513	1,760		
93	4		1882.	7,212	:	1,341	1,577	1,365	1,372	1,750	1,604	1,375	1,241		riour Arm
92			1881.	6,954	:	11,849	1,457	1,215	1,127	2,189	1,631	1,400	1,077		nuper
16			1880.	7,068	:	1,532	1,955	1,403	1,704	1,688	1,960	1,952	1,719	1	10 A
90			1879.	10,072	:	1,554	1,663	1,213	1,304	1,815	1,640	1,918	1,181		, IV Meu
89			1878.	7,031	:	1,511	1,467	1,691	1,078	1,228	1,365	1,751	1,132		8 NOS. 11 port.
88			1877.	6,393	:	1,311	1,755	1,388	1,071	1,466	1,323	1,311	1,135		sary Be
	Class of	Dispensary.		Civil Hospital	2nd Class	lst Class	2nd Class	2nd Class	2nd Class	2nd Class	2nd Class	2nd Class	2nd Class		rors rose ngues are taken trom 'soles Nos. 11, 17 and 7 of the lispensary heport, and 10 1085 to 1985 from Tables Nos. II, IV and 7 of the Dispensary Report.
				:		:	1	1	1	:	1	:	1:	1:	A and
		SPEN8.			y Bran	-	1	:	:	÷	1	:	1		I H
		NAME OF DISPENSARY.		Ráwalpindi	Ráwalpindi City Branch	Attock	Hasan Abdál	Hazro	Kahuta	Murree	Pindigheb	Gujar Khan	Fatehjang	Domel	m Tables No

Digitized by Google

Table No. XLI,-showing POLICE INQUIRIES-concluded.

										ſ	Pu	njab	Ga	zetteer
53		1803.	127	*81	173	. 331	ę	10	438	913	15	- <b>--</b>	330	1,248
51		1802.	197	8	206	166	1	23	564	1,140	38	8	609	1,679
3		1891.	81	15	154	142	n	~	401	848	15	10	303	1,245
40		1890.	308	38	223	120	17	4	397	666	53	38	639	1,673
\$		1880.	35	88	251	215	10	18	487	1,214	16	3	472	1,739
47		1888.	202	27	202	187	œ	38	563	1,178	18	55	400	1,604
46	TED.	1887.	180	18	103	180	6	19	474	1,063	41	53	647	] 1,506 ] 1,744 ] 1,522 ] 1,542 ] 1,347 ] 1,449 ] 1,114 ] 1,764 ] 1,120 ] 1,419 ] 1,632 ] 1,004 ] NOTE - Theorem for the relation of the contract of the relation of the contract of the relation of the relation of the relation of the relation of the relation of the relation of the relation of the relation of the relation of the relation of the relation of the relation of the relation of the relation of the relation of the relation of the relation of the relation of the relation of the relation of the relation of the relation of the relation of the relation of the relation of the relation of the relation of the relation of the relation of the relation of the relation of the relation of the relation of the relation of the relation of the relation of the relation of the relation of the relation of the relation of the relation of the relation of the relation of the relation of the relation of the relation of the relation of the relation of the relation of the relation of the relation of the relation of the relation of the relation of the relation of the relation of the relation of the relation of the relation of the relation of the relation of the relation of the relation of the relation of the relation of the relation of the relation of the relation of the relation of the relation of the relation of the relation of the relation of the relation of the relation of the relation of the relation of the relation of the relation of the relation of the relation of the relation of the relation of the relation of the relation of the relation of the relation of the relation of the relation of the relation of the relation of the relation of the relation of the relation of the relation of the relation of the relation of the relation of the relation of the relation of the relation of the relation of the relation of the relation of the relation of the relation of the relation of the relation of the relation of the relation of the relation of the relation of the relation of the relation of the relation of the relation of the re
<b>4</b> 5	NUMBER OF FERSONS CONVICTED.	1896.	146	12	187	180	n	11	371	306	R	8	481	1,419
#	PERSON	1885.	118	21	162	23	:	9	269	643	76	R	463	1,150 1,150
43	KBER OF	1884.	242	13	150	124	10	13	270	1,046	40	46	672	192'1
43	NC	1883.	132	26	170	163	Ω.	24	415	932	19	:	182	1,114
4		188 <b>2.</b>	156	11	140	200	196	11	609	1,238	58	ŝ	2008	1,449
\$		1981.	165	15	138	160	153	21	547	1,205	33	*	138	1,347
8		1880.	161	22	160	167	ß	<b>9</b>	670	1,372	19	04	168	1,542
38		1870.	124	18	161	198	205	କ୍ଷ	682	1,397	33	34	183	1,529 8 are reb
37		1878.	255	5	158	171	228	8	598	1,463	16	ŝ	878	1,744
36		1877.	273	ಸ	155	132	224	10	450	1,248	107	• :	79 <b>8</b>	1,506 17,The
		NAME OF OFFICE.	Rinting or unlawful assembly	Murder or attempt to murder	Total serious offences against the person	Total serious offences against property	Total minor offences against the person	Cattle theft	Total minor offences against property	Total cognizable offences	Rioting, unlawful assembly, affray	Offences relating to marriages	Total non-cognizable offences	Grand total of offences No

•

•

Rawa	lvindi	Dist	rict.]
2000 11 0			

Raw	alpin	di Distric	<b>:t</b> .]		9	4	7	9	3	4	9	0	30	0		ç.	7	8	5
	26	ART IS.	Profits of con- vict labor.	Rs. 3,441	2,596	7,167	5,834	4,219	2,313	8,407	1,605	3,680	3,588	3,039	1,024	190		5,056	1,923
	52	PRCUNTARY BESULTS.	Cost of main- tenance.	Rs. 33,501	43,057	67,080	51,123	40,701	50,975	42,196	35,645	23,236	29,729	36,941	45,854	43,161	37,818	30,642	40,086
	5	Ľ.e	Мого глал. Гwice.		Π	4	~	14	20	80	10	9	19	28	30	31	3	9	19
	3	PREVIOUSLY CONVICTED.	Twice.	=	17	4	11	19	11	-6	11	15	16	16	32	9	61	21	52
	55	PRE	.99nO	2	23	34	35	37	8	32	łł	3	11	3	76	125	126	8	150
	12		Death.	30	15	:	:	:	61	67	:	4	10	4	67	ĸ	16	ŝ	-0
	ଛ	ICTS.	Over ten years and transpor- tation.	31	62	32	ัญั	31	20	23	2	:	:	:	:	1	24	-	:
	13	F COMV	Five years to	8	83	38	26	109	68	63	31	36	38	16	18	55	52	21	39
II.	. ei	ENCE O	Тwo усага го йус усага.	150	248	88	- <del>.</del>	156	107	114	134	81	16	23	89	16	181	169	181
JA	17	Z SENTI	One vert to two years.	201	311	112	152	159	306	240	150	36	125	16	1:30	108	106	96	154
II S	16	LENGTH OF SERIENCE OF CONVICTS.	Six months to one year.	- 28	521	231	167	156	132	130	105	199	8:	168	190	200	112	116	121
XLII,-showing CONVICTS IN JAIL.	15	LEN	Under six .sdinom	541	639	201	235	118	150	178	198	242	222	308	200	134	206	226	167
NNO	7	10	.lairtaubnI	:	-	16	12	20	ş	ь	37	72	31	4	52	113	126	126	128
50	13	10% 0	Commercial,	:	:	108	50	62	52	58	20	36	47	21	9	30	95	13	91
win	13	CUPAT	Agricultural.	918	1,154	362	315	53	460	527	304	305	123	626	610	101	-55	659	718
-sho	=	PREVIOUS OCCUPATION MALE CONVICTS.	Service.	33	18	15	15	46	24	61	æ	3	230	168	189	153	39	74	8
- T	10	REVTO MA	Professional.	:	:	;	:	:	:	~	:	8	15	ន	22	11	61	e	10
<b>KLI</b>	6	4	Official.		38	33	32	21	36	103	17		61	88	9	30	8	3	20
	80	Вц	b n a tsidbna .suist.	:	:	:	:	:	:	:	:	:	:	:	:	:	;	:	÷
e N	-	RELIGION OF CONVICTS.	.súbaiH	137	140	47	20	<b>1</b> 8	137	154	8	103	136	111	132	124	91	112	135
Table No.	9	RELICON	.anàminan <b>K</b>	1,112	1,713	730	561	623	809	780	661	629	891	1,023	1,005	1,194	1,232	1,001	1,179
	2		Females.	1 67	3	Si Si	8	4	37	38	36	29	42	<b>8</b>	51	21	÷.	37	R
	4	NUMBER IM. PRISONED DURING THE YEAR.	.89[n]M	829	1,179	1,174	166	1,015	016	913	718	104	1,011	1,113	1,110	1,291	1,233	1,167	1,276
	3		Females.	ន	8	31	11	16	13	13	19	10	17	17	31	<b>6</b>	30	30	11
	63	NUMBER IN JAIL AT THE BE- GIMNING. OF THE YEAR.	Males.	138	621	23-	781	626	102	102	723	619	561	683	102	202	670	617	-698
				:	:	:	:	:	:	:	:	:	:	:	:	:	:	:	:
				:	:	÷	:	:	:	:	:	:	:	:	:	÷	:	÷	:
	1		YEAR.	:	:	:	:	:	:	:	:	:	:	:	ł	:	:	:	:
			,	1877-73	1878-79	1879-90	1890-81	1881-52	1882-33	1883-84	1894-85	1865-86	1896-87	1897-88	1898-89	1880-30	1890-91	1891-02	1992-93

٦

•

lii

Table No. XLI,-showing POLICE INQUIRIES.

١

OF CASES INQUIRED INTO	. 1885. 1886. 1587. 1888. 1880.	24 18 21 47 51 50 37	43 45 45 45 45 45	273 246 208 300 400 380 320	a 607 1,060 1,037 1,654 1,320 004	9 6 5 21 17 11 6	31 23 36 55 84 50 23	8 701 1,000 1,557 1,767 1,334 815	1,683 2,433 3,908 3,920	10 34 8 8 16 3 21	50 59 5 T	011 86 555 100 255 0	3 2,485 2,600 4,108 4,149 3,229 2,310
NUMBER	1882. 1583. 1884.	10 10 10 10	32 28 4	177 231 27	746 780 660	180 6	33	776 639 696	1,929 1,893 1,637	30 13 10	1	151 158 170	2,060 2,052 1,813
-	1870. 1890. 1841. 1	12 18 18	20 21 30	165 148 178	389 456 661	171 156 150	25 41 27	987 809 736	1,730 1,631 1,808 1	11 21 13	00 •••	113 126 129	1,865 1,760 1,945 2,
	1877. 1878.	31 27	28 35	151 150	271 308	191 179	16 41	111 978	1,378 1,797	36 25	ۍ ۲	228 187	1,606 1,967
	NAME OF OFFERCE.	Bioting or unlawful assembly	Murder or attempt to murder	Total serious offences against the person	Total serious offences against property	Total minor offences against the person	Cattle theft	Total minor offences against property	Total cognizable offences	Rioting, unlawful assembly, affray	Offences relating to marriages	Total non-cognizable offences	Grand total of offences

-

١

į

!

- . . .

í

POLICE INQUIRIES—continued.
POL
XLI,-showing
Table No.

٦

.

ı

¥

31 33 33 34		. 1850. 1800. 1801. 1802.	202 415 283 180 246	77 06 80 88 76	419 474 437 304 367	400 478 320 379 417	29 36 20 15 13	54 - 21 12 12 32	031 768 596 720 854	3 2,194 1,710 1,743 1,923	38 16 62 26 44	457 406 445 880 460	31 3,311 3,495 2,867 3,119	1 5,911 5,650 4,890 5,503
20 30	OR SUMMORED.	1867. 1889.	50		468	401 4	21		799	2,129 2,203	19	530	4,9H 4,461	2,603 7,121
28	ESTED OR	1896.	203	17	105	364	m	19	562	1,456	105	649	4,2:39	6,244
27	OF PERSONS ARRESTED	1885.	[6]	28	319	300		13	458	1,198	3 174	232	3,731	6,484
<b>%</b>	OF PER	1884.	274	19	262	214	21	20	7 428	5 1,833	2	625	4,642	3 6,299
13	NUMBER	1883.	180	47	257		13	31	687	1,345	20	:	198	8 1,613
5		1832.	52	93	216	316	272	8	679	1,778	108	10		8'088
ន		1881.	183	21	211	257	210	<b>8</b> 3	889	1,629	14	01	222	1,874
ន		1890.	, 186	8	306	226	220	47	832	1,729	8	<b>%</b>	88	1,990
21		1879.	14	36	228	270	253	8	810	1,738	88	04 	172	<b>2</b> 16'1
ន		1878.	286	51	234	267	276	30	728	1,825	102	<b></b>	335	2,163
19		1877.	335	64	82	185	200	11	582	1,646	126	;	<b>068</b>	2,026
		NAME OF OFFENCE.	Rioting or unlawful assembly	Murder or attempt to murder	Total serious offences against the person	Total serious offences against property	Total minor offences against the person	Cattle theft	Total minor offences against property	Total cognizable offences	Rioting, unlawful assembly, affray	Offences relating to marriage	Total non-cognizable offences	Grand total of offences

1	i	V	•

Table No. XLI,-showing POLICE INQUIRIES-concluded.

										[		njab		
3	[	1503.	127	<b>.</b> 23	173	155	e	10	434	616	15	40	330	1,948
		1802.	107	ଛ	206	166	-	22	561	1,140	88	83	609	1,678
		1301.	130	15	154	3[	n	4	10#	818	15	10	303	1,245
	ſ	1:500.	305	36	233	120	17	4	307	666	8	38	639	1,573
		1840.	123	<b>5</b> 8	251	215	10	18	181	1,214	16	3	474	1,7:39
-		1888.	202	27	202	187	æ	R	C433	1,178	18	54	¥K)	1,604
	ED.	1897.	8	18	103	180	6	19	124	1,063	41	63	143	1,634
-	CONVICT	. 146	1 2	5	187	36	ę	14	371	346	R	8	481	1,419
	PERSONS	1883.	118	21	162		:	9	209	643	7.6	8	407	1.120
	NUMBER OF PERSONS CONVICTED.	1384.	212	13	150	121	10	13	270	910'1	40	46	672	1,764
-	5X	1843.	132	25	170	163	L3	24	415	626	22	:	881	1,114
-		1882.	136	1	110	2 <b>0</b> 0	196	11	609	1,238	32 32	e.	Stris	1,449
-		1981.	16	15	138	169	153	21	242	1,205	ş	4	138	142,1
-		1880.	191	ដ	160	167	12	\$	670	1,372	5	<b>04</b>	168	1,542
		1879.	121	18	161	198	205	କ୍ଷି	682	1,307	8	×	183	579'1
		1878.	133	31	158	17	228	12	209	1,463	16	5	818	1,744
3		1877.	273	31	155	122	22.1	10	051	1,242	107	:	798	909'1
		NAME OF OFFICE.	Rinting or unlawful assembly	Murder or attempt to murder	Total serious offences against the person	Total serious offences against property	Total minor offences against the person	Cattle theft	Total minor offences against property	Total cognizable offences	Rioting, unlawful asecubly, affray	Offences relating to marriages	Total non-cognizable offences	Grand total of offences

• •

4

ł

•

Tran	erhrn	di Distric	, n. 1		-	~	-	•	~	~		~	~	•		~	-	~	<b>~</b> .
	88	LET.	Profits of con- vict labor.	Rs. 3,441	2,596	7,167	6,834	4,219	2,313	8,407	1,605	3,880	3,683	3,039	1,024	199	9,691	5,058	1,923
	23	PECUNIART BESULTS,	Cost of main- tenance.	Rs. 33,501	43,057	57,080	51,123	102,01	50,975	42,196	36,645	23,236	29,729	36,941	46,851	43,161	37,818	39,642	40,984
	24	1. d	Мого г ћап. 1wice.	-8-	Π	4	7	14	20	80	10	9	19	28	30	31	3	4	54
	ន	PREVIOUSLT CONVICTED.	Twice.	=	17	4	1	19	Ξ	6	Ξ	13	16	16	33	9	61	21 21	52
	5	PRECON	.99nO	R	33	34	35	37	8	32	I <del>I</del>	:3	1	3	76	125	126	8	150
	21		Dеясh.	30	15	:	:	:	61	61	:	4	5	-	67	7	16	8	10
	20	ICTs.	Over ten years and transpor- tation.	31	62	2	ัญั	31	50	5	2	:	:	:	:	-	61	-	:
	10	F CONV	Five уевтв to ten years.	8	83	38	26	109	68	53	31	36	38	16	18	5	52	5	30
I	13	ENCE O	Тwo усага to Пуе уевгя.	150	246	88	33	156	107	114	134	18	16	50	89	76	181	169	181
JA	17	<b>F</b> SENT	016 Years. 140 Years.	204	311	112	152	159	206	240	150	36	125	16	08:1	108	106	86	154
IS 11	16	LENGTH OF SERTENCE OF CONVICTS.	Six months to one year.	485	521	231	167	156	132	130	105	8	32	168	190	309	112	116	121
VIC	51	LEI	Under six sultaom.	511	639	201	235	118	150	178	198	32	222	308	200	131	206	226	167
NO	1	40	.lairtanbaI	:	÷	10	12	20	2		37	72	31	45	52	113	126	126	128
ں بھ	13	110X	Commercial,	:	:	108	59	62	52	23	20	36	47	21	ş	30	8	13	16
win	12	CUPAT	Agricaltural.	916	1,154	362	315	183	094	527	304	395	557	626	610	763	823	629	718
XLII,-showing CONVICTS IN JAIL	=	PREVIOUS OCCUPATION MALE CONVICTS,	Service.	8	18	15	15	â	5	19	ž	3	230	168	180	133	89	E	8
Ľ'	10	BEVT M.	Professional.	:	:	:	:	:	:	~	:	83	15	33	33	II	2	e	10
XL)	6	H	.laisiftO	33	38	35	22	81	96 96	103	17	3	5	8	\$	30	3	5	22
	8	· #0	b a a deidbufl.	:		:	:	:	:	:	:	:		:	:			;	:
e N	2	TCTS.	.sùbaiH	137	140	4	5	8	137	154	æ	103	136	111	132	121	97	112	135
Table No.	9	RELIGION OF CONVICTS.	.anàminan <b>K</b>	1,48	1,713	730	261	623	508	780	661	628	168	1,023	1,005	1,194	1,232	1,001	1,179
•		Že - ri	F'emales.	1 22	53	ži	ŝ	4	37	88	36	a	43	8	27	33	ş	37	30
	4	NCMBRE IN PRISONED DURING THE YEAR.	<b>M</b> ale <b>s.</b>	63	1,179	1,174	166	1,015	016	913	718	708	1,011	1,113	1,110	1,291	1,233	1,167	1,276
			Females.	នា	53	31	17	16	13	13	19	01	17	17	31	<b>9</b>	20	30	17
	63	NUWBER IN JAIL AT THE BE- GINNING. OF THE YEAR.	<b>Males.</b>	118	62.1	733	781	626	102	102	723	519	561	683	102	22	-019 	617	699
		NELGO			:	:	:	:	:	:	:	:	:	:	:	:	:	:	
				:	:	÷	:	:	:	:	:	:	:	:	:	:	:	;	:
	-		Y EAR.	:	:	:	:	I	i	Į	:	:	:	:	:	:	;	:	:
		·		1877-73	1878-79	1879-90	1890-81	1881-92	1882-83	1883-84	1894-95	1865-96	1896-87	1887-89	1898-89	1880-00	16-061	1891-02	1892-33

## Rawalpindi District.]

· 7

l٧ 1.

•

lvi							[ Panj	ab Gaze	t <b>teer</b> ,
	n I	Реткопя рег 100 осса. pied houses.	279	694	680	486	421	393	
	10	Number of occupied houses.	13,491	1,100	1,114	632	607	4.0	
	6	Other religions.	57	:	i	:	:	:	•
	æ	Christians.	6,072	:	:	135	439	38)	
OWNS.	-	.snàmlasu M	32,787	5,408	4,166	2,050	800	494	istrict Offic
I jo N	9	.anial	8-18	:	÷	:	:	:	nd from Di
LATI0]	10	Зікћа.	4,767	150	20	137	50	127	ort, 1801, a
POPU	4	Hindús.	29,264	2,904	3,355	121	1,267	488	Census Rep
Table No. XLIII,—showing the POPULATION of TOWNS.	e	Total population.	73,795	8,462	7,580	3,073	2,556	1,768	.—These figures are taken from Table No. Y of the Census Report, 1801, and from District Office.
-shor			:	:	:	:	:	:	m Table
ίΠ,			:	:	÷	:	:	÷	iken fro
0. XI		ġ	:	:	:	:	:	:	a are ta
ble N	63	Тожп.	:	:	:	÷	:	:	e figure
Ta			<b>R</b> áwalpindi	Pindigheb	Hazro	Attock	Campbellpur	Murreo	Not <b>eT</b> hea
			:	:				:	
			:	:		:		:	
	1	Tahsíl.	:	:		:		:	
			Ráwalpindi	<b>Pin</b> digheb		Attock		Murree	

-

· ·

•

4

9

Ģ

### Rawalpindi District.]

X

×

### 453 1893. 478 8 37 1692. 603 584 19 36 1891. 544 **1**04 18 3 1890. 464 472 17 32 1889. 410 **465** 16 33 1888. 595 501 15 TOTAL BIRTHS REGISTERED DURING HE YEAR. 32 TOTAL DEATHS REGISTERED DURING THE YEAR. Table No. XLIV,-showing BIRTHS and DEATHS for TOWNS. 1887. 538 **506** 14 31 1886. 563 536 13 ຂ 1885. 58 88 12 କ୍ଷ 1884. 596529 11 ଝ ŀ. 1883. 471 458 10 27 1882. 489 451 0 88 1881. 424 468 ະຊ 80 1850. 309 354 ~ 2 1879. 308 328 9 ន 1878. 371 420 ŝ 얽 1877. 342 374 4 21 13,030 22,895 1891. Total popu-lation by the census of Total popu-lation by the census of ŝ 9,458 17,327 1881. : : Females Sex. Ser. 61 Males : TOWN. TOWN. Rávalpindi Ĥ

lvii 1893. 809 1,010 1,049 1,094 1892. 1891. 622 483 1890. 766 547 1889. 740 646 582 1888. 88 1887. 472 410 464 536 1886. **1**5 1885. 549 371 1884. 427 1883. 516364 535 1882. 633 1881. 220 678 1880. 442 ຮ 1879. 1,137 1,182 1,866 758 1878. 476 335 1877. 13,090 22,895 1891. 9,458 17,327 1881. : ÷ ( Females Males • **Rá valpindi** . 

Nore.-These figures are taken from Table No. LVII of the Punjub Administration Report for 1877 to 1886 and those for 1887 to 1898 from Sanitary Report.

٦

### lviii

.

-

[ Punjab Gazetteer,

## Table No. XLV,-showing MUNICIPALITY INCOME.


							<u> </u>				1 ,	
			1				3	3	4	5	6	7
	Name of Municipality.						Ráwalpindi.	Attock.	Murree.	Hazro.	Pindigheb.	Makhad.
	Clas	ss of b	<b>d</b> unici	pality			 	111		III	 	111
							Rs.	Rs.	Rs.	Rs.	Ra.	Rs.
1870-71							33,095	2,361	13,536	4,460		
1871-72							51,452	2,554	16,262	6,853		
1872-73	•••						47,910	2,652	11,323	10,125		
1873-74							43,738	2,796	15,551	8,349		•••
1974-75		•••					58,606	2,984	17,074	9,003	1,966	2,172
875- <b>76</b>	•••				•••	•••	51,294	3,090	18,292	8,938	2,015	2,587
876-77			•••			•••	51,921	3, 138	17,221	8,353	2,040	2,795
877-78	•••		•••	•••	•••		70, 192	2,591	13,434	8,376	2,459	3,061
878-79							57,518	2,491	16,756	10,458	3,796	2,509
879-80		•••	•••		•••	•••	66,132	2,506	11,596	12,424	4,943	2,648
880-81				•••			1,05,093	6,693	14,943	17,345	3,735	3,190
881-82	•••						91,032	<b>6,</b> 610	2,0730	16,551	3,591	2,551
.882-83	•••		. 66				80,388	5,808	22,712	13,749	2,860	2,432
883-84						•••	91,351	4,196	20,697	13,598	3,338	2,901
884-85	•••			•••			91,283	2,541	22,069	10,420	3,124	2,649
885-96	••••			•.•	•••	•••	1,34,054	<b>2</b> ,212	22,197	9,925	3,075	2,410
886-87		•••					2,16,016	2,013	<b>2</b> 0,055	11,079	2,993	•••
887-88							1,88,307	2,424	22,488	10,724	2,859	•••
888-89	•••			•••			3,01,517	2,524	20,410	10,939	2,727	•••
889-90	•••					•••	1,66,886	2,896	24,153	13,739	3,070	•••
890-91		•••	•••				1,58,651	2,907	21,303	11,901	3,511	
891-92		•••				•••	1,75,221	2,809	21,830	13,121	8,777	
892-03							1,78,669	2,605	23,273	16,168	3,714	

Nors.-These figures are taken from Tables Nos. XL and XLI of the Punjab Administration Report.

Digitized by Google

۵

.



44:6         60:8         72:6         62:6         75:1         73:6         46:4         50'         36:6         96:2         107:8 Lakar Mar.         51:4 57'         Kot Fateh Khan.         61:4 53'         16:4 53'         16:4 53'         17:5         107:8 Lakar Mar.         51:4 57'         Kot Fateh Khan.         61:4 53'         16:4 53'         16:4 53'         107:8 Lakar Mar.         56:2 127:5         76:4         86:2         17:7         18:3 126:6         19:3 129:3         78:2       88:2         18:3 126:6         75:5       8:6:2         29:2       16:         6' Rám Pattan.         14:3 13:4:6       83:5         83:5       93:5         42:2       29:2         16:2       9:2         18:4       18:6         60:2 152:9       101:8         11:8       55:8         42:2       29:2
-----------------------------------------------------------------------------------------------------------------------------------------------------------------------------------------------------------------------------------------------------------------------------------------------------------------------------------------------------------------------------------------------------------------------------------------------------------------------------------------------------------------------------------------------------------------------------------------------------------------------------------------------------------------------------------------------------------------------------------------------------------------------------------------------------------------------------------------

Digitized by Google

!